

Craven Local Plan

Residential Site Selection Process

(incorporating employment site selection)

Background Paper

January 2018

Contents

- 1. Introduction page 3
- 2. Sustainability appraisal of sites
 - Residential sites page 8
 - Employment sites page 91

3. Analysis of residential and employment sites by settlement

- Skipton (includes employment sites) page 98
- Settle (includes employment sites) page 259
- Bentham page 333
- Glusburn and Cross Hills page 420
- Ingleton (includes employment sites) page 473
- Gargrave page 513
- Burton page 562
- Bradley page 575
- Rathmell page 597
- Cononley page 602
- Bolton Abbey page 626
- Broughton page 631
- Carleton page 634
- Clapham page 652
- Coniston Cold 655
- Cowling page 659
- Draughton page 692
- Embsay page 695
- Farnhill and Kildwick page 706
- Giggleswick page 715
- Halton East page 746
- Halton West page 752
- Hellifield page 758
- Langcliffe page 774
- Lothersdale page 785
- Sutton-in-Craven page 791
- Thornton-in-Craven page 817
- Wigglesworth page 820

1. Introduction

The NPPF (para 159) says that local planning authorities should prepare a Strategic Housing Land Availability Assessment (SHLAA) to establish realistic assumptions about the availability, suitability and the likely economic viability of land to meet the identified need for housing over the plan period. Reviews of land available for economic development should also be undertaken at the same time.

The council has prepared and maintained a SHLAA from the outset of preparing the local plan and following an earlier 'Calls for Sites' has encouraged the submission of sites as an on-going process, as the plan has evolved and progressed through informal consultation and engagement. The council also commissioned consultants Lichfields to undertake a review of available and suitable employment land (March and November 2017).

The sites put forward by landowners/developers for inclusion in the SHLAA have been subject to a series of analyses to assess their suitability for housing allocation. The first of those analyses used four criteria to examine the initial appropriateness of the sites to undergo Sustainability Appraisal (SA). These were:-

The site is located within, adjoining or adjacent to a principal town, key service centre, local service centre or service village identified in the local plan settlement hierarchy;

- ii) The site is at least 0.1 hectares in size and is capable of accommodating at least five dwellings;
- iii) The site has an initial advantage because it contains at least 0.1 hectares of land that is at the lowest risk of flooding (flood zone 1);
- iv) The site is located outside areas protected nationally or internationally for key habitats and plant and animal species (i.e. Sites of Special Scientific Interest, Special Areas of Conservation & Special Protection Areas).

Sites that did not meet one or more of the aforementioned four criteria above stayed at Level 1 of the SA. The sites which passed each of these four criteria moved on to analysis under twenty socio-economic and environmental SA objectives. Under each of the twenty objectives, sites could receive five different judgements based on their perceived influence on a social, economic, and/or environmental objective. These are strongly positive, positive, neutral (no or negligible effect, or uncertainty regarding effect), negative, or strongly negative. Sites which were considered not to perform to a satisfactory level remained at Level 2 in the SA, whereas those sites which were considered to perform to a satisfactory level proceeded to Level 3 and were included in

the Pool of Sites. All of the above analyses are referred to as Stage 1, or the Settlement Level Analysis.

The next stage, Stage 2 (District Level Analysis), features selecting the sites which are judged to be the most appropriate and best residential sites from the Pool of Sites. There are four criteria to analyse sites which reach Stage 2, listed as follows:

- Viability of Affordable Housing Provision;
- Site Proximity to Designated Landscape Features;
- Site Proximity to Designated Natural Environment Features;
- Site Position to Health & Safety Executive (HSE) Zone.

If sites in a settlement pass all four criteria of the District Level Analysis, and collectively there are more sites in a settlement than are required to meet the balance of the required housing provision – in line with the distribution strategy and after utilising the most appropriate housing densities for each site – a further step is necessary within Stage 2. In these circumstances the sites within a settlement are compared and a judgement reached on which sites are preferred for allocation in the draft local plan. The judgements reached on each site are detailed in the following document.

For each proposed Preferred Site, a narrative of site analysis and description, including a net developable area, number of dwellings generated, expected delivery timeframe and development principles is prepared, in order to inform relevant draft local plan allocation policies.

Navigation of the document

In order to minimise file-size, this document contains no hyperlinks or bookmarks. However, pressing the 'Ctrl' key plus the 'F' key on a keyboard will allow you to search for specific text, such as a site reference number, address or settlement name. You can also navigate to specific page numbers. Pressing the 'Alt' key plus the left arrow key will take you to previously viewed pages and pressing the 'Alt' key plus the right arrow key will bring you back again.

2. Sustainability appraisal of sites

Craven local plan sustainability objectives - quick reference summary

- SO1) Maximise employment opportunities within Craven
- SO2) Maximise opportunities for economic and business growth
- SO3) Promote equality and diversity, and foster community cohesion by reducing all forms of poverty
- SO4) Enhance access for all to essential facilities
- SO5) Promote physical, mental and social health and wellbeing
- S06) Enable all residents to live in suitable and affordable housing
- SO7) Enable everyone to access a good standard of education and the ability to undertake relevant training and augment skill levels
- SO8) Improve connectivity, reduce the need for travel, and ensure proposed developments have safe access
- SO9) Reduce the risk and impacts of flooding on people, property and the environment including through the implementation of Sustainable Urban Drainage.
- SO10) Protect and enhance the natural and agricultural conditions to maintain soil quality and grow food within Craven
- SO11) Ensure the prudent use of land resources
- SO12) Conserve and where appropriate enhance the historic environment including heritage assets and their settings and areas of identified and potential archaeological interest
- SO13) Protect, and where possible enhance, Craven's biodiversity and geodiversity, particularly protected habitats and species
- SO14) Protect and enhance the open countryside and wider landscape character
- SO15) Promote innovative design which enhances the visual character of Craven's towns and villages
- SO16) Minimise air, noise and light pollution, and where possible improve local air quality
- SO17) Minimise impacts on climate change, including supporting energy production through renewable and low carbon sources
- SO18) Conserve and enhance water quality and resources and improve the efficiency of water use
- SO19) Minimise waste production and increase recycling rates in Craven
- SO20) Safeguard minerals resources and other natural material assets, and ensure the safe management of hazard risks of former mining activity where new development is proposed

Code

Mitigation Measure

- There is an existing business and employment use on the site which has being put forward, and in this case the site should continue as an employment led use;
- The site should be promoted as predominately or partly 'employment led' to ensure the delivery of the Council's socio-economic objectives set out in the draft Local Plan. This includes sites which are recommended for mixed uses, where it is deemed that at least part of the site is utilised for employment purposes:
- A Flood Risk Assessment is required, as a significant fluvial and/or surface water hazard has been identified within part of the site area. Sustainable Urban Drainage Systems (SUDS) may also be required here. In this case, mitigation measures include a recommendation to divide the site area to include a use mix appropriate to the site, in order to mitigate against localised flood risk;
- Biodiversity and/or landscape impact mitigation(s) should be built into the design of the scheme. In this case, mitigation measures suggested by the Council can include a recommendation for division of the site area to include a use mix appropriate to the site, in order to protect areas of high biodiversity, landscape and/or recreational value within the site (including Tree Preservation Orders). These areas may also then be thought of as potentially providing part of a wider green corridor route;
- Opportunity to incorporate social infrastructure related to community parks and other green infrastructure. In this case, the site may have area(s) which are deemed to provide recreational and other community benefits, which can often (but not always) relate to areas of high biodiversity and landscape value, as referenced in measure (3) above;
- 5a Siting and design of development on the site to conserve the significance of heritage assets (listed buildings and scheduled ancient monuments) on the site and their settings where appropriate, including a Council recommendation for sub-division of the site where necessary. Impact on the Conservation Area to be considered and mitigated against where required;
- 5b Ground work assessment will be required as part of the on-site works to investigate areas thought to be of archaeological significance. A Council recommendation may include sub-division of the site to protect these specific areas within the site's overall area;
- The site is viewed as a town/village centre site with very good accessibility to key services and public transport. Such sites offer future occupiers and residents the opportunity to walk and cycle to most key services rather than using a private vehicle. Hence there may be opportunities for the further intensification of use within the site in terms of housing density. Subject to site specific analysis;
- Air quality, noise pollution and/or light pollution measures to be addressed as far as possible in the design and layout of the scheme on the site. These measures are important considerations especially where the site is adjoining relatively large residential areas, particular employment uses, and/or late night commercial uses in towns and villages, and also where the site is situated close to a major road network, particularly A roads;
- The site is viewed as contributing to regeneration opportunities in the local area to improve overall standards of living, with CIL and S106 potentially used to address additional needs likely to be generated;
- The site is viewed as being in a prominent location, and hence visual character with regards to housing density, building heights, and dwelling design to be considered for this site's potential development. Prominent locations can include sites situated adjacent to a key entrance to a town or village, or sites on raised ground in comparison to surrounding residential and employment development.

SITE ASSESSMENTS PART ONE

Settlement Code	Settlement
BA	Bolton Abbey
BN	Broughton
CL	Clapham
CC	Coniston Cold
DR	Draughton
EL	Elsack
EM	Embsay
FA	Farnhill
GA	Gargrave
SG	Giggleswick
HW	Halton West
HA	Halton East
HE	Hellifield
IN	Ingleton
KL	Kildwick
LA	Langcliffe
LD	Lothersdale
RA	Rathmell
SK	Skipton
TC	Tornton in Craven
WG	Wrigglesworth

	Sust	ainabi	ility A _l	pprais	al Ob	jective	es															
Site reference, name/address & area	1	2	3	4	5	6	7	8	9	10	11	12	13	14	15	16	17	18	19	20	Summary of Issues and Recommendations	Mitigation and Recommendations
Bolton Abbey																						
BA001; Land south of the A59, Hambleton; 16.34 ha.																					Stage 1: Site is not located in a settlement within the designated Spatial Strategy hierarchy of Craven.	N/A
BA002; Green Lane, Bolton Abbey; 4.374 ha.																					Stage 1: Site is not located in a settlement within the designated Spatial Strategy hierarchy of Craven.	N/A
BA003; Land at Bolton Bridge, Bolton Abbey; 1.515 ha.																					Stage 1: Site is not located in a settlement within the designated Spatial Strategy hierarchy of Craven.	N/A

	Susta	ainabi	lity Ap	oprais	al Obj	jective	es															
Site reference, name/address & area	1	2	3	4	5	6	7	8	9	10	11	12	13	14	15	16	17	18	19	20	Summary of Issues and Recommendations	Mitigation and Recommendations
Broughton																						
BN001; Broughton Hall Business Park; 12.638 ha.																					Stage 1: Site is not located in a settlement within the designated Spatial Strategy hierarchy of Craven.	N/A
BN002; Broughton Village; 2.187 ha.																					Stage 1: Site is not located in a settlement within the designated Spatial Strategy hierarchy of Craven.	N/A
BN003; Skinner Ground Farm; 17.927 ha.																					Stage 1: Site is not located in a settlement within the designated Spatial Strategy hierarchy of Craven.	N/A

	Sust	ainabi	ility A	pprais	sal Ob	jectiv	es															
Site reference, name/address & area	1	2	3	4	5	6	7	8	9	10	11	12	13	14	15	16	17	18	19	20	Summary of Issues and Recommendations	Mitigation and Recommendations
Clapham																						
CL001; Garage Site, Old Road; 0.865 ha.																					Planning Permission approved (18/2012/13161) for 22 dwellings on the site. Hence, site not to be taken forward.	N/A
CL003; Clapham Station, land adjacent to Flying Horse Shoe; 1.032 ha.																					Stage 1: Site is located outside of the settlement of Clapham and therefore it is not deemed to be in a sustainable location.	N/A
CL004; Keasden Water Treatment Works; 0.376 ha.																					Stage 1: Site is located outside of the settlement of Clapham and therefore it is not deemed to be in a sustainable location.	N/A
CL005; Land to east of Keasden Road; 0.035 ha.																					Stage 1: Site is below 0.1 hectares in size and is not capable of accommodating at least 5 dwellings.	N/A

	Susta	ainabi	lity Ap	pprais	al Obj	jective	es															
Site reference, name/address & area	1	2	3	4	5	6	7	8	9	10	11	12	13	14	15	16	17	18	19	20	Summary of Issues and Recommendations	Mitigation and Recommendations
Coniston Cold																						
CC001; Land to the north of the A65; 1.381 ha.																					Stage 1: Site is not located in a settlement within the designated Spatial Strategy hierarchy of Craven.	N/A
CC002; Land at Bell Busk; 0.286 ha.																					Stage 1: Site is not located in a settlement within the designated Spatial Strategy hierarchy of Craven.	N/A

	Sust	ainabi	ility A	pprais	al Ob	jective	es															
Site reference, name/address & area	1	2	3	4	5	6	7	8	9	10	11	12	13	14	15	16	17	18	19	20	Summary of Issues and Recommendations	Mitigation and Recommendations
Draughton																						
DR002; Land adjacent to Meadowcroft; 1.631 ha.																					Stage 1: Site is not located in a settlement within the designated Spatial Strategy hierarchy of Craven.	N/A
DR003; Land north of A65 (west parcel); 0.616 ha.																					Stage 1: Site is not located in a settlement within the designated Spatial Strategy hierarchy of Craven.	N/A
DR005; Land at Draughton House; 2.549 ha.																					Stage 1: Site is not located in a settlement within the designated Spatial Strategy hierarchy of Craven.	N/A

	Sust	ainab	ility Ap	oprais	al Obj	jective	es															
Site reference,	1	2	3	4	5	6	7	8	9	10	11	12	13	14	15	16	17	18	19	20	Summary of Issues and	Mitigation and
name/address & area																					Recommendations	Recommendations
Elslack																						
EL002; Land at Station Yard; 0.461 ha.																					Stage 1: Site is not located in a settlement within the designated Spatial Strategy hierarchy of Craven.	N/A

	Suct	ainah	ility A	nnraid	al O	jectiv	26															
Site reference, name/address & area	1	2	3	4	5	6	7	8	9	10	11	12	13	14	15	16	17	18	19	20	Summary of Issues and Recommendations	Mitigation and Recommendations
Embsay																						
EM001; East of Laurel Croft, south and east of Village Hall; 0.747 ha.	0	0	+	+	+	+	0	-	+	+	+	-	0	0	+	-	0	0	+	+	Level 3: The majority of the site is in FRZ1 and the surface water risk is low. The site is partly in the Conservation Area. The western portion of the site has got planning permission for residential development as it has an existing access (Laurel Croft), but the laneway dividing the site and the eastern portion can be left as open green space due to its strong landscape character. Development of the site would be likely to be have a low impact on biodiversity value. Access from the site is acceptable but visibility is borderline, access would need to be in the north west corner. The site is within the built up area of Embsay on greenfield land. The site provides a strong contribution to the character and appearance of the area.	5a, 5b, 6, 7, 9
EM002; East of West lane, north of Dalacres Crescent; 1.42 ha.	0	0	+	+	+	+	0		+	+	+	-	0	0	+	-	0	0	+	+	Level 2: The site is in the Conservation Area and provides a strong contribution to it. Possible access from the site is difficult as West Lane is a narrow road with a hazardous bend adjacent to the site. Development of the site would be likely to be have a low impact on biodiversity value. The site is within the built up area on greenfield land. The site is wholly within Flood Zone 1.	
EM005; Land south of Skipton Road; 1.459 ha.																					Level 1: The site does not contain at least 0.1 hectares of land that is at the lowest risk of flooding.	
EM006; Land on west side of entrance to Embsay station; 0.261 ha.	0	0	+	+	+	+	0	_	+	+	+	++	0	0	+	-	0	0	+	+	Level 2: Do not include in pool of sites as access is unacceptable due to visibility at Junction East Lane. This would seem to be a good opportunity site on the approach to the railway station. The majority of the site is in FRZ1 and the site has a low surface water risk. Development of the site would be likely to be have a low impact on biodiversity value. The site has no/negligable impact on the character and appeaance of the Conservation Area. The site is located in the built up area of Embsay on greenfield land.	
EM010; Land to the south of Kirk Lane, Eastby; 0.985 ha.	0	0	0	0	0	0	0	-	+	+	-	-	0		+	-	0	0	0	+	Level 2: A potential site for residential development, but it is quite isolated from the village centre of Embsay, particularly for a relatively large site. Some issues of medium to high risk of surface water flooding, which would need investigation. Development of the site would be likely to be have a low impact on biodiversity value. The site provides a strong contribution to the character and appearance of the Conservation Area. Access is acceptable onto C398, works will be required to improve the existing major road and extend existing footway / street lighting to serve the site.	

	Sust	ainabi	lity Ar	oprais	al Oh	jective	es															
Site reference,	1	2		4	5	6	7	8	9	10	11	12	13	14	15	16	17	18	19	20	Summary of Issues and	Mitigation and
name/address & area Embsay																					Recommendations	Recommendations
EM012; Land between Embsay and Eastby; 12.252 ha.	0	0	0	0	0	0	0	+	0			-	0	-	+	-	-	0	0	+	Level 2: A potential site for residential development, but it is a very large site which may be inappropriate for full development given the relatively low housing requirements for Embsay. Some issues of medium to high risk of surface water flooding areas scattered throughout the site. A listed building is close to the site to the west. A gas pipeline runs through the site. The national park border is adjacent. Development of the site would be likely to be have a low impact on biodiversity value. The site provides a strong contribution to the character and appearance of the Conservation Area. The site is accessible from Kirk Lane (C398) and an access to NYCC standards could be formed. This site would fill in the gap between the bottom of Embsay and the top, it is a greenfield site.	
EM013; Land bounded by Shires Lane and Low Lane; 1.298 ha.																					Planning Permission approved (26/2014/14518) for residential development on the site. Hence, site not to be taken forward.	5b
EM014; Land at Eastby Hall Farm; 1.668 ha.	0	0	0	-	-	+	0		+			-	0	-	+	-	-	0	+	+	Level 2: The site would have a hazardous entrance and exit for residential development at the junction of Bark Lane and Barden Road. At this junction, Barden Road has both a slope and a bend. This is unlikely to be a site which would offer safe access. It is also the most isolated site of those available for consideration in Embsay and Eastby. Development of the site would be likely to be have a low impact on biodiversity value. The site is wholly within Flood Zone 1 with some surface water flooding running through.The site has no/negligable impact on the character and appeaance of the Conservation Area.	
EM015; Land at Dale Head Farm; 0.48 ha.	0	0	0	-	-	+	0	-	+	0	+	+	0	0	+	-	-	0	+	+	Level 2: The site has an existing entrance along a straight stretch of Barden Road. It is a quite isolated site, but some good conversion options seem possible on a largely brownfield site. Development of the site would be likely to be have a low impact on biodiversity value. The site is wholly within Flood Zone 1 with some surface water flooding running through. The site has no/negligable impact on the character and appeaance of the Conservation Area.	
EM016; Land to the south of Shires Lane; 2.871 ha.																					Planning Permission approved (26/2015/15886) for residential development on the site. Hence, site not to be taken forward.	

	Sust	ainabi	ility Ap	prais	al Ob	jective	s															
Site reference, name/address & area	1	2	3	4	5	6	7	8	9	10	11	12	13	14	15	16	17	18	19	20	Summary of Issues and Recommendations	Mitigation and Recommendations
Embsay																						
EM017; Land off Low Lane; 1.051 ha.	0	0	-	-	-	+	0	-	+	0	0	+	0	-	_	-	0	+	+	+	Level 2: The site is not connected to the built up area of the village at this point in time (depending on neighbouring sites potentially coming forward). The site would seem to have relatively high biodiversity value. The site is wholly within Flood Zone 1 with some surface water flooding running through the site. Access is subject to whether the site can be accessed through EM013 or not. The site has no/negligable impact on the character and appeaance of the Conservation Area.	
EM018; Land to the south of the cricket field; 3.738 ha.	0	0	-	-	-	+	0	-	+	0	0	+	0	-		-	0	+	+	+	Level 2: The site is not connected to the built up area of the village at this point in time (depending on neighbouring sites potentially coming forward). The site would seem to have relatively high biodiversity value. The site is wholly within Flood Zone 1 with some surface water flooding running through the site. Access is subject to whether the site can be accessed through EM013 or not. The site has no/negligable impact on the character and appeaance of the Conservation Area.	

	Susta	ainabi	ility Ap	pprais	al Ob	jective	es															
Site reference, name/address & area	1	2	3	4	5	6	7	8	9	10	11	12	13	14	15	16	17	18	19	20	Summary of Issues and Recommendations	Mitigation and Recommendations
Farnhill																					Recommendations	recommendations
FA002; Land at Stables/White House Farm; 0.898 ha.	0	0	-	-	-	-	0	+	-	0	+	-	++	-	+	-	-	0	+	+	Level 2: This site is located on the edge of the main settlement of Farnhill, seperated by the canal. The site is a number of different ownerships and comprises two seperate parcels of land. A portion of the southern parcel of land is loacted in FRZ3b, which would not be suitable for residential development. The northen parcel of land is all within FRZ1. Safe access can be achieved from the site from the A629. A traffic impact assessment may be required to address the traffic effects on the village of developing the whole site. The Farnhill Conservation Area Appraisal 2016 identifies the northern parcel of land as an area of open space that makes a strong contribution to the character and appearance of the Conservation Area. This appraisal states that the southern parcel of land makes some contribution. Sensitive design would be required on site given its prominent location. Minor topographical issues on the east of the site. This site is recommended for green wedge designation. Development is likely to have a low impact on biodiversity value.	7, 9

	Sust	ainab	ility A	pprais	al Ob	jective	s															
Site reference, name/address & area	1	2	3	4	5	6	7	8	9	10	11	12	13	14	15	16	17	18	19	20	Summary of Issues and Recommendations	Mitigation and Recommendation
Gargrave																					Recommendations	Recommendation
GA001; Former Highways Depot off Eshton Road; 0.504 ha.	-	-	+	+	+	+	0	+	+	0	+	0	(++)	0	+	+	+	0	+	+	Level 2: Site has a currently active employment use at the time of assessment, and the site should continue as an employment use. Development of the site would be likely to be have a low impact on biodiversity value.	1a
GA002; Garage site to west of former police house; 0.14 ha.																					Planning Permission approved (30/2013/13368) for 6 dwellings on the site. Hence, site not to be taken forward.	
GA003; Land to east of West Street (bus depot site); 0.05 ha.																					Level 1: Site is below 0.1 hectares in size and is not capable of accommodating at least 5 dwellings.	
GA004; Neville House, Neville Crescent; 0.423 ha.	0	0	+	++	+	++	0	++	+	0	+	(+)	(++)	+	+	+	+	0	+	+	Level 3 (Pass): Site offers a very good opportunity to redevelop an available brownfield site in the centre of Gargrave. The site has a low flood risk and is close to key services in the town. The site is also close to the Leeds-Liverpool canal for recreational opportunities. Development of the site would be likely to be have a low impact on biodiversity value.	5b, 6
GA005; Between Church Street and Church Lane; 0.358 ha.	0	0	+	+	+	++	0		-	0	+	-	(++)	+	+	+	+	0	+	+	Level 2: FRZ2 is evident on the site, but most of the site is currently in FRZ1. Good connectivity to urban centre, but accesses may pose some difficulties. Potential for undesirable cumulative effects if all of the site developed, in terms of increasing traffic onto the already busy narrow roads of Church Lane and Pennine Way. This is a built area of Gargrave with its own urban characteristics within the Conservation Area. Access from Church Street is unacceptable due to no visibility to the north. Access from Church Lane is not acceptable because of poor visibility. Goffa Mill has a ransom strip. Development of the site would be likely to be have a low impact on biodiversity value. Development of the site would be likely to be have a low impact on biodiversity value.	5a, 5b
GA009; Land off Eshton Road, north of Canal; 3.759 ha.	0	0	+	+	+	++	0	+	-	-	+	+	(++)	+	+*	0	+	0	+	+	Level 3 (pass): This site should not be completely developed over its whole land area due to the current FRZ3 zone in the southern part of the site, adjacent to the canal. This is Grade 3 agricultural land which is of importance. Potential for community recreational use adjacent to the canal to the southern boundary. Development of the site would be likely to be have a low impact on biodiversity value.	2, 4, 5b, 9
GA010; Paddock at Knowles House; 0.222 na.	0	0	+	+	+	+	0		+	-	+	0	(++)	+	+	0	+	0	+	+	Level 2: There is no existing access to the site, either from the site's northern boundary (existing dwellings) or the site's southern boundary (large expanse of agricultural land). The site is located on Grade 3 agricultural land. Development of the site would be likely to be have a low impact on biodiversity value.	

	Sust	ainab	ility A	ppra	isal	Obje	ctive	s															
Site reference, name/address & area	1	2	3	4		5	6	7	8	9	10	11	12	13	14	15	16	17	18	19	20	Summary of Issues and Recommendations	Mitigation and Recommendations
Gargrave																							
GA012; Caravan Park and warehousing, Eshton Road; 1.125 ha.	+	+	+	+		+	+	0	+	-	0	++	0	(++)	+	+	+	+	0	+	+	Level 3 (pass): The majority of the site is in FRZ1, but areas of medium and high surface water flooding exist. This is a prominent location, with also a prominent building of good character on the southwest of the site area. Access to the site is considered acceptable. Development of the site would be likely to be have a low impact on biodiversity value.	1b, 2, 5b, 9
GA014; Land at Junction of Church Street and Marton Road; 0.192 ha.	0	0	+	+		+	+	0	+	+	0	+	-	(++)	+	+	+	+	0	+	+	Level 3 (pass): Sensitive design of any future residential development would be required due to the site's location in the Conservation Area, and its proximity to the church to the southwest. The site has the potential to contribute positively to the existing built character of this part of Gargrave. Development of the site would be likely to be have a low impact on biodiversity value.	5a, 5b, 9
GA015; Systagenix Factory Site; 18.906 ha.	-	-	+	+		+	+	0	+		-	0	0	(++)	+	+	+	+	0	+	+	Level 2: FRZ3 in the vast majority of the site, with large areas throughout the site of medium and high surface water risk. The western portion of the site consists of Grade 3 agricultural land. The eastern part of the site may continue in employment use. Development of the site would be likely to be have a low impact on biodiversity value.	1a
GA017; Low Green Farm, Middle Green; 3.325 ha.	+	0	+	0		+	+	0	0*	-	-	0	0	(++)	-	+	0	0	0	+	+	Level 3 (pass): The majority of the site is in FRZ1, but areas of FRZ3 exist on the northern portion of the site, with high risk of surface water flooding in this area. A possibility for residential development, but a sub-division of the site would be necessary to allow only a portion of this site for dwellings for reasons of flooding. A sub-division is also necessary in order to reduce the impact of increased traffic on Church Lane, and allow a setback from the creamery on the site's western boundary. The existing lanes to the north and southwest of the site's boundaries have the potential to be upgraded to accommodate vehicles. Development of the site would be likely to be have a low impact on biodiversity value.	2, 5b, 7
GA019; Land at Marton Road; 0.747 ha.																						Stage 1: The site does not contain at least 0.1 hectares of land in FRZ1.	
GA020; West of primary school, east of Anchor Bridge; 0.93 ha.																						Planning Permission approved (30/2012/13201) for 29 dwellings on the site. Hence, site not to be taken forward.	

	Sust	ainabi	ility A	pprais	sal Obj	jective	es															
Site reference,	1	2		4	5	6	7	8	9	10	11	12	13	14	15	16	17	18	19	20		Mitigation and
name/address & area																					Recommendations	Recommendations
Gargrave																						
GA021; Gargrave House; 0.338 ha.	0	0	+	0	+	+	0		0	-	0	0	(++)	1	+	0	0	0	+	+	Level 2: A quite isolated site on the northwest of Gargrave. It has a difficult potential access very close to the intersection of where Mark House Lane meets Pennine Way on a corner, where there is also an adjoining private entrance to an existing residence. This is Grade 3 agricultural land. Development of the site would be likely to be have a low impact on biodiversity value.	
GA022; Land to the west of Ray Bridge Lane; 3.757 ha.	0	0	+	0	+	+	0	+	-	-	0	0	(++)	-	+	0	0	0	+	+	Level 3 (Pass): A relatively large site which would allow the recommended sub-division in order to mitigate against FRZ3 flooding areas on the site's southern portion. Residential development is possible on the northern and possibly central portions with potentially good accesses along Eshton Road and possibly Ray Bridge Lane if required. This is Grade 3 agricultural land. Some community recreational value can be accommodated in the FRZ3 area given the proximity of a scenic section of the canal. Access to Gargrave's services is moderate to good. This is a prominent site on the settlement's northwestern edge and sensitive design would be required. Development of the site would be likely to be have a low impact on biodiversity value.	2, 4, 5b, 9
GA023; South of Marton Road, west of Church Croft; 1.295 ha.	0	0	+	+	+	+	0	+	++	-	0	0	(++)	0	+	0	0	0	+	+	Level 3 (Pass): This site performs particularly well as regards having a low flooding risk as shown on EA mapping. This is Grade 4 agricultural land. Consideration should be given to partly developing this site with residential (potentially northern half) to continue a linear frontage along Marton Road but avoiding a large increase in dwellings in a sensitive, distinct urban location of the town close to the Conservation Area. Green infrastructure elements may be considered on the remainder of the site. Development of the site would be likely to be have a low impact on biodiversity value.	4, 5b, 9
GA024; Allotments to the west of Airebank Terrace; 0.047 ha.	•																				Stage 1: Site is below 0.1 hectares in size and is not capable of accommodating at least 5 dwellings.	
GA025; Land north of Skipton Road, to east of cricket & football grounds; 2.083 ha.	0	0	+	+	0	+	0	+		-	,	0	(++)	-	+	0	0	0	+	+	Level 2: Visibility is acceptable for access purposes. The vast majority of this site is under FRZ2 or FRZ3 designations from EA mapping, and hence it does not seem to be suitable for a coherent on-site plan for residential development. It is a quite open site bordered by a scenic area of the canal to the north, which is not attached to any existing residential or employment development. Development of the site would be likely to be have a low impact on biodiversity value.	
GA026; Garage site, off Smithy Croft Road; 0.13 ha.																					Planning Permission approved (30/2013/13415) for 3 dwellings on the site. Hence, site not to be taken forward.	

	Sust	ainabi	ilitv Aı	pprais	al Oh	jectiv	es															
Site reference, name/address & area	1	2	3	4	5		7	8	9	10	11	12	13	14	15	16	17	18	19	20	Summary of Issues and Recommendations	Mitigation and Recommendations
Gargrave																					Recommendations	Recommendations
GA027; Land off 52 Eshton Road; 0.2707 ha.	0	0	+	+	+	+	0	-	++	0	+	0	(++)	0	+	0	0	0	+	+	Level 3 (Pass): The site performs well regarding having a low flooding risk, and may be suitable for some small-scale residential development. Any development would need to be sensitive to existing surrounding dwellings. Access is available onto Eshton Road, but is considered unacceptable as there is no visibility to the south. Development of the site would be likely to be have a low impact on biodiversity value.	5b
GA028; Land between Chew Lane & Canal, adjoining Higher land bridge; 1.313 ha.	0	0	+	+	+	+	0	+	+	-	0	-	(++)	-	+	0	0	0	+	+	Level 3 (Pass): All of the site is in FRZ1, but has a medium to high surface water flooding risk on its northern boundary. Possibility for the site to be assessed for Local Green Space to occupy part of the site, considering the adjacent Leeds-Liverpool canal. This is a site within the Conservation Area, and also development here would represent a fresh precedent in terms of residential development north of the canal in this area of Gargrave. There is enough frontage at the site to make visibility acceptable (Mark House Lane). If access was made off Chew Lane, a bridge may be required. Development of the site would be likely to be have a low impact on biodiversity value.	4, 5a, 5b, 6, 9
GA029; Land between Chew Lane & Canal, adjoining Eshton Road; 2.056 ha.	0	0	+	+	+	+	0	+	0	-	0	-	++	-	+	0	0	0	+	+	Level 3 (Pass): Medium to high surface water flooding risk in the northeast area of the site, but majority of site in FRZ1. This is a site within the Conservation Area, and also development here would represent a fresh precedent in terms of residential development north of the canal in this area of Gargrave. Possibility for the site to be assessed for Local Green Space to occupy part of the site, considering the adjacent Leeds-Liverpool canal. There is an existing stream in the northeast area with rough grassland which has biodiversity value, and should be protected from any development - this area coincides with the area of high surface water flood risk. Visibility for access is considered acceptable. Development of the site would be likely to be have a low impact on biodiversity value.	2, 3, 4, 5a, 5b, 6, 9
GA030; Land to the north of Chew Lane; 4.356 ha.	0	0	+	0	+	+	0	+	0	-	-	0	++	-	+	-	-	0	+	+	Level 3 (Pass): A prominent site which, if developed in full, has the capacity to have a significant impact on the town given the site's relatively large size. The majority of the site is in FRZ1, but medium to high surface water risks exist on various localised areas of the site. Development here may be dependent on the sites GA028 and GA029 being allocated for development. Recommendation that only part of the site is developed for residential if allocated, with the remainder for open green space. Visibility is acceptable off Mark House Lane. Development of the site would be likely to be have a low impact on biodiversity value.	2, 3, 4, 5b, 9

	Sust	ainabi	lity Ap	oprais	al Obj	jective	es															
Site reference, name/address & area	1	2	3	4	5	6	7	8	9	10	11	12	13	14	15	16	17	18	19	20	Summary of Issues and Recommendations	Mitigation and Recommendations
Gargrave																						
GA031; Land to the west of Walton Close; 1.798 ha.	0	0	+	0	+	+	0	0	++	-	0	0	(++)	-	+	-	0	0	+	+	Level 3 (Pass): A positive site in terms of flood risk, this is a site which, if developed, would result in an extension of the built area of Gargrave to the southwest. It is slightly more difficult to access the key services in the town centre by pedestrian means given its location. A Transport Impact Assessment is likely to be required to assess the impacts on Marton Road if all of the site were to be allocated. Marton Road has enough visibility for access. Development of the site would be likely to be have a low impact on biodiversity value.	5b, 7

	Sust	ainabi	lity Ap	prais	al Ob	jective	es															
Site reference, name/address & area	1	2	3	4	5	6	7	8	9	10	11	12	13	14	15	16	17	18	19	20	Summary of Issues and Recommendations	Mitigation and Recommendation
Giggleswick																						
SG001; Land east of Stackhouse Lane; 0.2 ha.																					Level 1: Site is located outside of the settlement of Giggleswick and is therefore it is not deemed to be in a sustainable location.	
SG004; South of Church Street, east of Tems Street; 0.348 ha.	0	0	+	++	+	++	0		0	0	+	0	++	0	+	+	+	0	+	+	Level 2: This is a village centre site, which with residential development, can improve connectivity for residents and provide easy access to essential services. It would encourage sustainable travel patterns including walking and cycling. The majority of the site is in FRZ1, but consideration would need to be given to surface water risk on the site. Regarding access, the site is however considered unacceptable as there is no visibility to the east. Development of the site would be likely to be have a low impact on biodiversity value.	
SG008; Land east of Bankwell Road; 0.28 ha.	0	0	+	+	+	++	0		+	0	-	0	++	0	+	+	+	0	+	+	Level 2: The site performs well regarding flood risk and it is a village centre site. A potential access onto Bankwell Road would seem to be difficult given the poor sight lines adjacent to the site boundary. There is no access from this site onto a public highway. Development of the site would be likely to be have a low impact on biodiversity value.	
SG010; Between Raines Road and Tems Street; 0.384 ha.	0	0	+	++	+	++	0	++	0	0	+	-	++	0	+	+	+	0	+	+	Level 3 (Pass): This is a village centre site, which with residential development, can improve connectivity for residents and provide easy access to essential services. It would encourage sustainable travel patterns including walking and cycling. Development of the site would be likely to be have a low impact on biodiversity value.	5b, 6
SG011; Castleberg Hospital, Raines Road; 1.154 ha.	0	0	+	+	+	+	0	+	+	0	+	-	++	0	+	+	+	0	+	+	Level 3 (Pass): The site is in the Conservation Area. This is a brownfield site which can offer a suitable location for residential development. There may be an intensification opportunity here, given the site's village centre location. Development of the site would be likely to be have a low impact on biodiversity value.	5a, 6
SG012; South Part of Eshtons Field; 2.575 ha.	0	0	+	+		+	0	+	+	0	+	-	++	0	+	+	+	0	+	+	Level 2: The site is in the Conservation Area. This is a brownfield site which can offer a suitable location for residential development. This site has a suitable access onto Raines Road. However, there is currently an outdoor sports facility on the site, and the aim is to continue with the site's use for alternative outdoor sports facilities. Development of the site would be likely to be have a low impact on biodiversity value.	
SG013; South of junction of Lords Close and Bankwell Close; 0.25 ha.																					Planning Permission approved (31/2014/15013) for 10 dwellings on the site. Hence, site not to be taken forward.	

	Sust	ainahi	lity A	nnrais	al Oh	jective	26															
Site reference, name/address & area	1	2	3	4	5	6	7	8	9	10	11	12	13	14	15	16	17	18	19	20	Summary of Issues and Recommendations	Mitigation and Recommendations
Giggleswick																						
SG014; Land adjacent to Lord's Close and Sandholme Close; 1.096 ha.	0	0	+	+	-	+	0	+	+	0	+	0	++	0	+	+	+	0	+	+	Level 3 (Pass): There is currently an outdoor sports facility on the site, and an alternative sports facility may be required elsewhere if development here was to be approved. There is a medium risk of surface water flooding on the site which would require a flood risk assessment. Development of the site would be likely to have a low impact on biodiversity value.	2, 5b, 6
SG015; South of Riversdale and north of school playing fields; 0.359 ha.	0	0	+	+	-	+	0	+	+	0	+	0	++	0	+	+	+	0	+	+	Level 3 (Pass): There is currently an outdoor sports facility on the southern portion of the site, and an alternative sports facility may be required elsewhere if development here was to be approved. There is a medium risk of surface water flooding on the site which would require a flood risk assessment. The site can use the existing access. Development of the site would be likely to have a low impact on biodiversity value.	2, 5b, 6
SG062; Between Morrison House and Raines Court, Raines Road; 0.226 ha.	0	0	+	+	+	+	0		+	0	+	-	++	0	+	+	+	0	+	+	Level 2: The site is in the Conservation Area. Opportunity for residential development but any design would need to respect the proximity of existing buildings in the vicinity. Access is considered unacceptable as there is insufficient frontage. Development of the site would be likely to have a low impact on biodiversity value.	
SG071; Site of former Grammar school buildings; 0.248 ha.	0	0	+	+	+	0	0	0	-	0	0		++	0	0	+	+	0	+	+	Level 2: Significant impact on the Conservation Area and its setting. The site has areas of medium to high surface water flooding risk. Development of the site would be likely to have a low impact on biodiversity value.	
SG072; Land at Four Lane Ends, south of Brackenber Lane; 0.731 ha.	0	0	+	+	+	+	0	+	+	-	+	0	++	0	+	+	+	0	+	+	Level 3 (Pass): This is Grade 3 agricultural land. A good opportunity for suitable residential development. This is related to SG085 (SG072 forms part of the site area of the later submitted SG085). Development of the site would be likely to be have a low impact on biodiversity value.	5b, 9
SG073; Land at the rear of numbers 1-6, Raines Road; 0.191 ha.	0	0	0	+	+	0	0		+	0	+	0	++	0	+	+	+	0	+	+	Level 2: There is no available access to this site, and it would feature backlands development. Development of the site would be likely to be have a low impact on biodiversity value.	
SG078; East of A65, west of River Ribble, north of Gildersleets; 6.302 ha.	+	+	0	0	0	0	+	+		-	0	0	++	-	+	+	+	0	+	+	Level 2: Very large areas of the site in FRZ2 and FRZ3 and it is therefore difficult to establish a coherent development area. Development of the site would be likely to be have a low impact on biodiversity value.	

	Sust	ainabi	lity Ap	prais	al Ob	jective	es																_
Site reference, name/address & area	1	2	3	4	5	6	7	8	9	10	11	12	13	14	15	16	17	18	19	2	20	Summary of Issues and Recommendations	Mitigation and Recommendations
Giggleswick																					7	Noodhinionaaanio	recommendations
SG083; Land at the corner of the A65 and Brackenber Lane; 6.29 ha.	+	+	+	+	+	+	+	+	0	-	0	0	++	-	+	+	+	0	+		+	Level 3 (Pass): A potential option for mixed use development, featuring residential and employment uses. From Environment Agency mapping, the site shows high surface water areas in the centre of the site, but the western and eastern areas are largely free from high surface water risk, so there is potential for development in some areas, given how relatively large the site is. The site has acceptable access from Brackenber Lane, but not from the eastern frontage as there is no visibility to the north. Development of the site would be likely to be have a low impact on biodiversity value.	1b
SG084; Land to the east of A65 and north of Gildersheets; 3.09 ha.	+	+	0	0	0	0	+	+		-	0	0	++	-	+	+	+	0	+		+	Level 2: The site has acceptable access but it should not be taken directly from the A65. The majority of the site shows high surface water risk on EA flood mapping. Development of the site would be likely to be have a low impact on biodiversity value.	
SG085; Land to the west of Raines Road; 1.083 ha.	0	0	+	+	+	+	0	+	+	-	+	0	++	0	+	+	+	0	+		+	Level 3 (Pass): This is Grade 3 agricultural land. This seems a good opportunity for suitable residential development. This site is related to SG072 (SG072 is a smaller part of the later submitted SG085). The top of the site is committed. The site would have acceptable access through the approved site. Development of the site would be likely to be have a low impact on biodiversity value.	5b, 9
SG086; Land to the east of Raines Road; 0.936 ha.	0	0	+	+	+	+	0	+	+	-	+	0	++	0	+	+	+	0	+		+	Level 3 (Pass): This is Grade 3 agricultural land. A good opportunity for suitable residential development. There is acceptable visibility onto Raines Road. Development of the site would be likely to be have a low impact on biodiversity value.	9

	Susta	ainabi	lity Ap	oprais	sal Ob	jective	es															
Site reference, name/address & area	1	2	3	4	5	6	7	8	9	10	11	12	13	14	15	16	17	18	19	20	Summary of Issues and Recommendations	Mitigation and Recommendations
Halton West																						
HW001; Lower Thornber; 0.133 ha.																					Stage 1: Site is not located in a settlement within the designated Spatial Strategy hierarchy of Craven.	N/A
HW002; New House; 0.723 ha.																					Stage 1: Site is not located in a settlement within the designated Spatial Strategy hierarchy of Craven.	N/A
HW003; Middle Laithe; 0.093 ha.																					Stage 1: Site is not located in a settlement within the designated Spatial Strategy hierarchy of Craven.	N/A
HW004; Land adjacent to Church Cottages; 0.055 ha.																					Stage 1: Site is not located in a settlement within the designated Spatial Strategy hierarchy of Craven.	N/A
HW005; Old Laithe; 0.026 ha.																					Stage 1: Site is not located in a settlement within the designated Spatial Strategy hierarchy of Craven.	N/A
HW006; Low Field Laithe; 0.011 ha.																					Stage 1: Site is not located in a settlement within the designated Spatial Strategy hierarchy of Craven.	N/A

	Sust	ainabi	lity A	pprais	al Ob	jectiv	es															
Site reference, name/address & area	1	2	3	4	5	6	7	8	9	10	11	12	13	14	15	16	17	18	19	20	Summary of Issues and Recommendations	Mitigation and Recommendations
Halton East																						
HA002; Land to the west of Moor Lane; 0.067 ha.																					Stage 1: Site is not located in a settlement within the designated Spatial Strategy hierarchy of Craven.	N/A
HA003; Land at Bramham House Farm, Chapel Lane; 0.304 ha.																					Stage 1: Site is not located in a settlement within the designated Spatial Strategy hierarchy of Craven.	N/A
HA004; Land to south of Chapel Lane; 0.259 ha.																					Stage 1: Site is not located in a settlement within the designated Spatial Strategy hierarchy of Craven.	N/A
HA005; Land to rear of White House, Chapel Lane; 0.347 ha.																					Stage 1: Site is not located in a settlement within the designated Spatial Strategy hierarchy of Craven.	N/A
HA006; Land on corner of Chapel Lane & Holme Lane; 0.611 ha.																					Stage 1: Site is not located in a settlement within the designated Spatial Strategy hierarchy of Craven.	N/A
HA007; Land to north of Chapel Lane; 1.134 ha.																					Stage 1: Site is not located in a settlement within the designated Spatial Strategy hierarchy of Craven.	N/A

	Sust	ainab	ility A	pprai	sal O	bjectiv	es															
Site reference, name/address & area	1	2	3	4	5	6	7	8	9	10	11	12	13	14	15	16	17	18	19	20	Summary of Issues and Recommendations	Mitigation and Recommendation
Hellifield																						
HE001; Station Road; 0.345 ha.	0	0	+	+	+-	+ +	0		++	0	+	-	++	0	++	+	+	0	+	+	Level 2: Residential development can make a very good contribution to improving the appearance of this prominent site near to the rail station. Small part of the site to the north within the Settle-Carlisle Railway Conservation Area. Station Road servicing the site is currently a private road, and a change to public ownership would be necessary. The quality of this service road would need to be improved. Development of the site would be likely to have a low impact on biodiversity value.	5a, 5b, 9
HE004; Land south of Park Avenue adjacent to railway line; 2.144 ha.	0	0	+	+	+-	+ +	0	+	-	-	0	+	++	-	+	+	+	0	+	+	Level 3 (Pass): The EA have designated areas throughout the size in FRZ2 and FRZ3, but sufficient land (greater than 0.1 ha) is available in total, and a small residential development area may be accommodated. There is certainly attractive amenity area to create open green space on parts of the site affected by flood risk. Development of the site would be likely to have a low impact on biodiversity value.	2, 4, 5b
HE005; Land to west of Gisburn Road - Black Horse Site; 0.259 ha.																					Level 1: The site does not contain at least 0.1 hectares of land in FRZ1.	
HE007; South of Sunningdale House and Hellifield House; 1.225 ha.	0	0	+	+	+	+	0	+	+	0	0	0	++	-	+	+	+	0	+	+	Level 3 (Pass): The majority of the size is in FLRZ1, and there is a low to medium risk of surface water flooding in some parts on the site. The site can offer residential development close to the town centre and its services. Approved planning applications in the north and northeast (42/2009/10088, 42/2011/11691 & 42/2015/16308) have slightly reduced the original site area. Development of the site would be likely to have a low impact on biodiversity value.	2, 5b
HE008; Between Gisburn Road and railway line; 2.699 ha.	0	0	+	+	+	+	0	+	-	-	0	0	++	-	+	0	0	0	+	+	Level 2: Large sections of the site are under FRZ2 and FRZ3, with this section also shown in EA mapping as having a mix of low, medium to high surface water risk. It is difficult to establish any coherent areas for residential development free of flood risk. The surrounding character of this part of Hellifield has an increasingly rural character as one travels further south along Gisburn Road. Good road accesses are available.	
HE009; Land south of Townson Tractors, off Kendal Road; 1.887 ha.	0	0	+	+	-	+	0	+	+	-	0	0	++	-	+	+	0	0	+	+	Level 3 (Pass): The site has already a good access road in place. The majority of the site is in FRZ1 and there is a low risk of surface water flooding within the site. Development of the site would be likely to have a low impact on biodiversity value.	5b
HE011; East of Thornfield Road, off Skipton Road; 0.882 ha.	0	0	+	0	0	+	0		+	-	0	0	++	0	+	+	0	0	+	+	Level 2: Any potential access from this site would likely create quite hazardous conditions as the road adjacent to the site meets the A65 and Thornview Road at an often busy junction, which is already poorly respected by many motorists as witnessed on a site visit.	

	Sust	ainabi	lity Ap	oprais	al Obj	jective	s															
Site reference, name/address & area	1	2	3	4	5	6	7	8	9	10	11	12	13	14	15	16	17	18	19	20	Summary of Issues and Recommendations	Mitigation and Recommendations
Hellifield																						
HE012; Garage site off Park Crescent; 0.007 ha.																					Level 1: The site is below 0.1 hectares in size and is not capable of accommodating at least 5 dwellings.	
HE013; Land south of Skipton Road; 2.845 ha.	0	0	+	+	+	+	0	+	+	-	-	-	++	-	+	+	0	0	+	+	Level 3 (Pass): Sub-division of this site would be necessary to accommodate residential development, with a setback of the development from the church to the western site boundary. The site is on a prominent location adjacent to the A65 approaching the town from the east. Development of the site would be likely to have a low impact on biodiversity value.	5a, 5b, 9
HE014; Land to east of Gisburn Road; 1.764 ha.	0	0	+	+	+	+	0	+	+	0	0	-	++	-	+	+	+	0	+	+	Level 3 (Pass): The majority of the size is in FLRZ1, and there is a low to medium risk of surface water flooding in some parts on the site. The site can offer residential development close to the town centre and its services. Development of the site would be likely to have a low impact on biodiversity value.	2, 5b
HE015; Green Farm, Gisburn Road; 1.393 ha.	0	0	+	+	+	+	0		+	0	0	0	++	-	+	+	+	0	+	+	Level 2: The site is in FLRZ1. The site is on the southeastern edge of the settlement. There is no link to the adopted public highway.	

	Sus	tainal	oility	Apı	prais	al Ob	jectiv	es														
Site reference, name/address & area	1	2		3	4	5	6	7	8	9	10	11	12	13	14	15	16	17	18	19	20	Summary of Issues and Mitigation a Recommendations Recommendations
Ingleton	Т			T																		
IN006; CDC Car Park, Backgate; 0.179 ha.	0	0	+	-	+	+	+	0	++	0	0	0	-	+	0	+	+	+	0	+	+	Level 3 (Pass): The majority of the site is in FRZ1. There is a medium level surface water risk. The site is in the Conservation Area. There is an existing, suitable access.
IN008; Highways Depot and adjoining land, Backgate; 1.273 ha.																						Planning Permission approved (45/2010/10758) for residential development on the site. Hence, site not to be taken forward.
N009; North of Reid House, Low Demesne Close; 0.3 ha.																						Planning Permission approved (45/2014/14538) for residential development on the site. Hence, site not to be taken forward.
IN010; Caravan Park, north of River Greta; 0.628 ha.	0	0	+		+	+	+	0	+	-	0	0	++	+	0	++	+	+	0	+	+	Level 3 (Pass): This is a good opportunity to improve the visual built character of Ingleton on a prominent site underneath the viaduct. There are areas of FRZ2 and FRZ3 on the site, and some areas of medium surface water flooding risk. Therefore a Flood Risk Assessment would be required for any future development.
N012; Garage Site off Burnmoor Crescent; 0.14 na.	1																					Planning Permission approved (45/2014/14334) for residential development on the site. Hence, site not to be taken forward.
IN015; Corner of Main Street and Laundry Lane; 0.537 ha.																						Planning Permission approved (45/2016/17387) for residential development on the site. Hence, site not to be taken forward.
IN016; Between Laundry Lane and New Road; 0.82 ha.	0	0	+		+	+	+	0	+	-	0	0	0	++	0	+	+	+	0	+	+	Level 3 (Pass): The southern and central areas of the site are in FRZ3 and there is a medium to high surface water risk in the southern end of the site. A flood risk assessment would be required. Development of the site would be likely to be have a low impact on biodiversity value.
N022; Adjacent to southern edge of ndustrial estate, off New Road; 3.004 ha.	0	0	+		+	+	+	0		-	+	0	0	++	-	+	+	+	0	+	+	Level 2: The majority of the site is in FRZ1, but it is recommended that any future development be concentrated on the eastern area of the site as large areas of the western section are in FRZ2. There is a medium to high surface water risk on parts of the site. The site does not have a connection to an adopted highway. Development of the site would be likely to be have a low impact on biodiversity value.

	Sus	tainab	ilitv A	pprais	sal Ol	bjectiv	es																
Site reference, name/address & area	1	_			5		7	8	9	10	11	12	13	14	15	16	17	18	19	9	20	Summary of Issues and Recommendations	Mitigation and Recommendation
Ingleton																							
IN028; Between Ingleborough Park Drive and Low Demesne; 6.4 ha.	0	0	+	+	+	+	0	+	-	-	-	-	+	-	+	+	+	0	+	-	+	Level 3 (Pass): The majority of the site is in FRZ1. There is medium and high flood risk in the southwest corner. There is an area of biodiversity and landscape character value in the western portion of the site. There are landscape heritage views that may need to be considered. It is a large site, and a selected sub-section for development may be the most suitable option.	2, 3, 4, 5a, 5b
IN029; East of New Village and south of Low Demense; 15.85 ha.	0	0	+	+	+	+	0	+	-	-	-	-	++	-	+	+	+	0	+	4	+	Level 3 (Pass): The majority of the site is in FRZ1, but FRZ3 in the southern section. There is a medium and high risk of surface water flooding in the southern area of the site. This area coincides with an area of high landscape character. It is a large site, and a selected sub-section for development may be the most suitable option. Development of the site would be likely to have a low impact on biodiversity value.	2, 3, 4, 5b
IN031; Fields on east side of Bentham Road; 3.015 ha.	0	0	+	+	+	+	0	+			-	0	++	-	+	-	+	0	+	-	+	Level 2: The majority of the site is in FRZ3, making it difficult to establish any coherent areas for potential development. Development of the site would be likely to be have a low impact on biodiversity value.	
N033; Rear of Bower Cottages and Panwell, Back Gate; 0.223 ha.																						Planning Permission approved (45/2015/15978) for residential development on the site. Hence, site not to be taken forward.	
N034; Moorgarth Hall;).78 ha.																						Stage 1: The site is not located within, adjoining or adjacent to a principal town, key service centre, local service centre or service village identified in the local plan settlement hierarchy.	
N035; Between ndustrial estate off New Road and Tatterthorn .ane; 1.994 ha.	+	+	+	+	0	+	0	+	0	-	0	0	++	0	+	+	+	0	+	4	+	Level 3 (Pass): The majority of the size is located in FRZ1. There is a medium surface water flooding risk in the south and centre. Useful as an employment site as there is an existing access to this site from the industrial area. Recommendation to concentrate any employment use in the east of the site, due to FRZ2 in the west. Development of the site would be likely to be have a low impact on biodiversity value.	5b
N037; Holme Head House; 0.369 ha.	0	0	+	+	0	+	0	-	0	0	0	-	+	0	-	+	+	0	+	4	+	Level 2: The site is situated at a key entrance to Ingleton and it has an existing large house of character. The site entrance is located near a hazardous bend on Holme Head Farm Road. There is a medium risk of surface water flooding in the centre and south of the site.	

	Sust	Sustainability Appraisal Objectives																				
Site reference,	1	2	3	4	5	6	7	8	9	10	11	12	13	14	15	16	17	18	19	20	Summary of Issues and	Mitigation and
name/address & area Ingleton																					Recommendations	Recommendation
IN040; Land adjacent to Stonecourt, Tatterthorn Lane; 0.308 ha.																					Stage 1: The site is not located within, adjoining or adjacent to a principal town, key service centre, local service centre or service village identified in the local plan settlement hierarchy.	
N041; Land adjacent to Bentham Road; 1.038 na.																					Stage 1: The site is not located within, adjoining or adjacent to a principal town, key service centre, local service centre or service village identified in the local plan settlment hierarchy.	
N043; Land adjacent to Clarrick Terrace, north of Bentham Road; 0.099 ha																					Stage 1: Site is below 0.1 hectares in size and is not capable of accommodating at least 5 dwellings.	
N044; Former Garage, Laundry Lane/New Road; 0.085 ha.																					Stage 1: Site is below 0.1 hectares in size and is not capable of accommodating at least 5 dwellings.	
N045; Land adjoining Pit Yard House, New Road; 0.212 ha.		0	+	+	+	+	0	+		+	0	0	++	0	+	+	+	0	+	+	Level 2: This site offers a good regeneration opportunity. Possible intensification of the site may be considered in terms of higher density. However, there is a widespread flood risk on the site. Development of the site would be likely to be have a low impact on biodiversity value.	
N046; Scrap Road, New Road; 0.469 ha.	0	0	+	+	+	+	0			+	0	0	++	0	+	+	+	0	+	+	Level 2: This site offers a good regeneration opportunity. Possible intensification of the site may be considered in terms of higher density. However, there is a widespread flood risk on the site. The access is too close to the junction, and further down the site, there is no connection to the adopted highway. Development of the site would be likely to be have a low impact on biodiversity value.	
N047; Land to the south of Jenkin Lodge, New Road; 0.677 ha.	0	0	+	+	+	+	0	+	-	+	-	0	++	-	+	+	+	0	+	+	Level 3 (Pass): There is a medium surface water risk on the site. The site has landscape and biodiversity value. Development of this site would present a new frontage to the town coming from Skipton Road, and so sensitive design would be required. Development of the site would be likely to be have a low impact on biodiversity value.	3, 5b, 9
N048; Fields to south of ndustrial estate (off New Road) and north of Tatterthorn Lane; 9.679 na.																					Stage 1: The site is not located within, adjoining or adjacent to a principal town, key service centre, local service centre or service village identified in the local plan settlment hierarchy.	
N049; Former playing lelds, Ingleton Middle School; 0.653 ha.	0	0	+	+	-	+	0	+	0	+	0	0	++	0	+	+	+	0	+	+	Level 3 (Pass): The site consists of former playing fields. However, it would otherwise be a suitable town centre site for development. It may be a potential site for extra care units. Development of the site would be likely to have a low impact on biodiversity value.	6

	Sust	ainab	ility A	pprais	al Ob	jective	es																
Site reference, name/address & area	1	2	3	4	5	6	7	8	9	10	11	12	13	14	15	16	17	1	8	19	20	Summary of Issues and Recommendations	Mitigation and Recommendations
Ingleton																							
IN050; Land bounded by the A65 and Raber Top Lane; 0.491 ha.		0	+	0	0	+	0	-	+	0	0	0	++	-	+	0	+	0	4	+	+	Level 3 (Pass): The site is situated on the southern edge of the settlement, facing the A65 road. The site does not have Flood Zones 2 and 3 within its borders, although there are Flood Zone 3 areas close to its northern border, according to Environmental Agency mapping. The site is a prominent location, at the entrance to the urban area from the south, and sensitive dwelling design would be required if selected. Development of the site would be likely to be have a low impact on biodiversity value.	2, 7, 9

Sustainability Appraisal Objectives																						
Site reference,	1	2	3	4	5	6	7	8	9	10	11	12	13	14	15	16	17	18	19	20	Summary of Issues and Recommendations	Mitigation and
Kildwick																						
KL002; Recreation ground south of Priest Bank Road; 1.092 ha.	0	0	+	+	+	+	0		-	0	+	-	++	-	+	+	+	0	+	+	Level 2: This is a greenfield site within the village, adjacent to an existing residentila area. The northern section of the site is in FRZ1, with the southern portion in FRZ3b. There is a high surface water risk on the southern boundary. The Kildwick Conservation Area Appraisal 2016 identifies that this site is an area of open space that makes a strong contribution to the character and appearance of the Kildwick Conservation Area. The site does not include a sufficient frontage to enable an access of acceptable standards to be formed onto the public highway, therefore a safe access cannot be achieved to the site. This site has been recommended for LGS designation in the next consultation draft Local Plan. Information from the Ecological Data Centre Centre indicates that this site if not significantly rich in wildlife. The site is recommended for green wedge designation. Development is likely to have a low impact on biodiversity value.	
KL003; Adjacent to the Old Smithy, Skipton Road; 0.52 ha.	0	0	+	+	+	+	0	+	++	0	+	+	++	-	+	+	+	0	+	+	Level 3 (Pass): This is a greenfield site within the village, adjacent to an existing residentila area. This site is all located in flood risk zone 1. FRZ3 is located immediately to the south of the site. The Kildwick Conservation Area Appraisal 2016 identifies that this site is an area of open space that makes no/negligable contribution to the character and appearance of the Kildwick Conservation Area. An acceptable access can be achieved to the site. Information from the Ecological Data Centre Centre indicates that this site if not significantly rich in wildlife. This is a site that is potentially suitable for residential development, on at least some of the site. The site is recommended for green wedge designation. Development is likely to have a low impact on biodiversity value.	5a, 6, 9
KL004; Land north west of Priest Bank Road; 0.832 ha.	0	0	+	+	+	+	0	-	+	0	+	-	++	-	+	+	+	0	+	+	Level 3 (Pass): The site performs well regarding flood risk as it is all loacted in FRZ1. The Kildwick Conservation Area Appraisal 2016 identifies that this site is an area of open space that makes a strong contribution to the character and appearance of the Kildwick Conservation Area. An acceptable access can be formed to the site, however the site is accessed via the canal bridge which when opened for canal traffic results in delays for road users. The bridge is also only wide enough for one vehicle. The site is therefore constrined in terms of access. Information from the Ecological Data Centre Centre indicates that this site if not significantly rich in wildlife It is potentially suitable for residential development on at least part of the site. Development is likely to have a low impact on biodiversity value.	5a, 6, 9

Publication version

1				1											1	1	1	1			L	1
KL005; Land to the east																					Level 1: The site is judged to be located at an inappropriate	
							_			_											distance from the built up area of the settlement in the Spatial	
of Croft House Farm;	0	0	-	-	-	-	0	+	++	0	+	-	++	-	+	+	+	0	+	+		
1.447 ha.																					Strategy. Development is likely to have a low impact on	
1.117 114.																					biodiversity value.	

	Susta	ainabi	lity Ap	oprais	al Ob	jective	es																
Site reference, name/address & area	1	2	3	4	5	6	7	8	9	10	11	12	13	14	15	16	17	1	8	19	20	Summary of Issues and Recommendations	Mitigation and Recommendations
Langcliffe																							
LA001; Land adjacent to Lodge Farm; 0.392 ha.																						Stage 1: Site is not located in a settlement within the designated Spatial Strategy hierarchy of Craven.	N/A
LA003; Land to the west of Langcliffe village; 1.84 ha.																						Stage 1: Site is not located in a settlement within the designated Spatial Strategy hierarchy of Craven.	N/A
LA004; Land to the west of Barrel Sykes; 2.014 ha.	0	0	0	0	0	+	0	+	++	0	-	-	++	-	+	0	0	(+	+	Level 3 (Pass): Site is not located in a settlement within the designated Spatial Strategy hierarchy of Craven, however it is adjacent to Settle which is in tier 2 of the Spatial Strategy. The site is in FRZ1. The site is in reasonable proximity to the town centre to enable access to services and facilitiies. There are suitable access points. Development is likely to have a low impact on biodiversity value.	

	Sust	ainabi	ility Ap	prais	al Ob	jective	es															
Site reference, name/address & area	1	2	3	4	5	6	7	8	9	10	11	12	13	14	15	16	17	18	19	20	Summary of Issues and Recommendations	Mitigation and Recommendations
Lothersdale																						
LD002; Land to the south of the Fold; 8.504 ha.																					Stage 1: Site is not located in a settlement within the designated Spatial Strategy hierarchy of Craven.	N/A
LD003; OS Field 0008, between Rook Street and Low Lane; 0.74 ha.																					Stage 1: Site is not located in a settlement within the designated Spatial Strategy hierarchy of Craven.	N/A
LD004; Land adjacent to Stone Court; 0.135 ha.																					Stage 1: Site is not located in a settlement within the designated Spatial Strategy hierarchy of Craven.	N/A
LD005; Land at Brow Garage, north of Rook Street; 0.135 ha.																					Stage 1: Site is not located in a settlement within the designated Spatial Strategy hierarchy of Craven.	N/A
LD006; Land to the south of Rook Street; 0.199 ha.																					Stage 1: Site is not located in a settlement within the designated Spatial Strategy hierarchy of Craven.	N/A
LD007; Land adjacent to New Lane/Quarry Lane, southwest of West Fold; 2.377 ha.																					Stage 1: Site is not located in a settlement within the designated Spatial Strategy hierarchy of Craven.	N/A

	Susta	ainabi	ility A _l	pprais	al Obj	jective	es															
Site reference, name/address & area	1	2	3	4	5	6	7	8	9	10	11	12	13	14	15	16	17	18	19	20	Summary of Issues and Recommendations	Mitigation and Recommendations
Rathmell																						
RA001; Hollins Croft; 0.774 ha.																					Level 1: Site is not located in a settlement within the designated Spatial Strategy hierarchy of Craven.	N/A
RA003; Land north of Hesley Lane; 1.023 ha.																					Level 1: Site is not located in a settlement within the designated Spatial Strategy hierarchy of Craven.	N/A
RA004; Land to southwest of Gooselands; 0.218 ha.																					Level 1: Site is not located in a settlement within the designated Spatial Strategy hierarchy of Craven.	N/A
RA005; Land to the north of Fairways, Helsey Lane; 0.154 ha.																					Level 1: Site is not located in a settlement within the designated Spatial Strategy hierarchy of Craven.	N/A
RA006; Land to north of Beautry House, Main Street; 0.794 ha.																					Level 1: Site is not located in a settlement within the designated Spatial Strategy hierarchy of Craven.	N/A

	Suc	tainah	ilita, A	nnrai	sal Ol	olootiv.	00																
Site reference, name/address & area	1	tainab 2	3	4	5	6	7	8	9	10	11	12	13	14	15	16	17	18	19	2	20	Summary of Issues and Recommendations	Mitigation and Recommendations
Skipton																						Recommendations	Recommendations
SK001; Land to east of Grassington Road, properties 10-12; 0.814 ha.	0	0	+	+	+	+	0		+	0	+	-	+	+	+	+	+	0	+		+	Level 2: Area at medium risk of flooding is adjacent to the western boundary of the site (along Grassington Road). It is a town centre site within the Conservation Area. Intensification of this site presents difficulties in terms of safe access, with an entrance to the site emerging very close to a busy intersection of Grassington Road and Raikes Road, with another laneway leading to the old Catholic church to the south. There is no footpath adjacent to the site boundary, with a quite dangerous bend on the road. Some motorists do not seem to appreciate the hazardous nature of this junction given the observed speeds at which vehicles are driven in the vicinity.	
SK004; Former nursery east of 1a The Bailey; 0.17 ha.	0	0	+	+	+	+	0		+	+	+	1	+	+	-	+	+	0	+		+	Level 2: There is an area at medium risk of flooding adjacent to the northern boundary of the site (along The Bailey). It is a town centre site within the Conservation Area. Intensification of this site presents difficulties in terms of safe access, but the impact upon the Conservation Area and its features here are deemed to be too great to recommend development. Safe access cannot be achieved; visibility cannot be achieved.	
SK007; High Trees, The Bailey; 0.539 ha.																						Planning Permission approved (30/2013/13949) for 9 dwellings on the site. Hence, site not to be taken forward.	
SK009; Chinthurst Guest House; 0.193 ha.	0	0	+	+	+	+	0	+	+	+	+	1	++	+	+	+	+	0	+		+	Level 2: The site is in the Conservation Area. Flood Zone 2 is adjacent to the southern boundary of the site. There are numerous Tree Preservation Orders on site, and the site's small area means that there is an insufficient land area for residential dwellings. Safe access can be achieved. Development of site would have a negative impact on the Conservation Area. Development is likely to have a low impact on biodiversity value.	
SK010; Peter Watson garage site, Otley Road; 0.197 ha.																						Planning Permission approved (63/2014/15082) relating to the business currently on the site, which is deemed to make the rest of the site area unviable for residental development. Hence, site not to be taken forward.	
SK013; East of Aldersley Avenue and south of Moorview Way; 7.777 ha.	0	0	+	0	++	+	0	+	+	0	-	0	++	-	+	+	+	0	+		+	Level 3 (Pass): This large site can contribute to the housing requirements of Skipton, and there are existing accesses that can be extended from Moorview Way in the residential development on the northern boundary of this site. Access is acceptable from Moorview Way cul-de-sacs. There is an opportunity to provide a pedestrian link from Aldersley Avenue, across the site to access the existing park located to the north west of the site. This would help link the top end of Shortbank Road to the existing green corridor network running through Skipton. It is considered that the developable area should be confined to the central and western part of the SHLAA site to prevent new residential development from encroaching into the open moorland to the east. An area at medium risk of surface water flooding runs through the west of the site. Development is likely to have a low impact on biodiversity value.	2, 4, 5b, 7
SK014; Land to rear of 33 Lytham Gardens; 0.046 ha.																						Level 1: Site is below 0.1 hectares in size and is not capable of accommodating at least 5 dwellings.	
SK015; Cefn Glas and land to southeast, Shortbank Road; 1.132 ha.	0	0	+	0	+	+	0	+	+	0	-	0	++	-	+	+	+	0	+		+	Level 3 (Pass): The eastern part of the SHLAA site is considered to be more rural in nature and encroaches into the open countryside/moorland. As such this part of the site is not considered suitable as a preferred site in Skipton. This site can contribute to the housing requirements of Skipton, and Shortbank Road can be extended to serve the site. With no road going east, all traffic generated would be forced onto Shortbank Road, and therefore particular consideration would need to be given to a transport management scheme for this site. South west of the site is adjacent to an area of medium to high surface water flooding. Development is likely to have a low impact on biodiversity value.	5b, 7

	Sust	ainab	ility A	pprai	sal O	bjecti	ves														
Site reference, name/address & area Skipton	1	2	3			6	7	8	9	10	11	12	13	14	15	16	17	18	19	20	Summary of Issues and Mitigation and Recommendations Recommendation
SK016; Land south of Shortbank Close; 0.299 ha.	0	0	+	+		0	0	0	-	0		0	++	0	-	+	+	0	+	+	Level 2: Development of this site would most likely be an inefficient use of land. This site is in flood zone 1, however is prone to medium to high surface water flooding, and it acts as a 'buffer' green space between residential development to the north and south. This site has the potential to form part of a future green corridor from the east of Skipton through to the south-central area of the town. Development here would represent an unnecessary intensification of this area. Development is likely to have a low impact on biodiversity value.
SK018; Land west of Whinny Gill Road (garages); 0.101 ha.	0	0	+	+	0	+	0	+	++	0	+	0	++	0	+	+	+	0	+	+	Level 3 (Pass): The site size is small but it performs relatively well regarding flood risk. It is thought possible to potentially accommodate a small number of residential dwellings. Visibility is slightly sub standard but traffic generation trade off at 3 garages per dwelling. Development is likely to have a low impact on biodiversity value.
SK020; Land at the Toll House, Shortbank Road; 0.1 ha.																					Planning Permissions approved (63/2015/16183) and (63/2015/16184) relating to the residential units currently on the site, which is deemed to make the rest of this very small site area unviable for residental development. Hence, site not to be taken forward.
SK021; South of Shortbank Road, north of Greatwood Avenue; 3.03 ha.	0	0	+	+	-	+	0	+	-	0	0	-	++		+	+	+	0	+	+	Level 2: The site is in the Conservation Area. Majority of the site in FRZ1, but northern area of the site vulnerable to a high risk of surface water flooding. There is a steep slope from north to south on this site which is seen as a significant barrier to development. The site could form part of a potential green corridor from the east of Skipton to the south central part of town, and developing here would remove this possibility. This site together with surrouunding land is recommended as a LGS designation. 63/2007/7055 - approval for 8, 2 bed flats, new access & parking areas to the north east corner of this site. This consent has been completed. Development is likely to have a low impact on biodiversity value.
SK022; Land to east of mineral railway, off Broughton Street; 0.869 ha.	0	0	+	+	-	+	0	-		0	0	-	++	0	+	+	+	0	+	+	Level 2: The site is in the Conservation Area. The site could form part of a potential green corridor from the east of Skipton to the south central part of town, and developing here would remove this possibility. The site is vulnerable to medium risk of surface water flooding. The site is access from Castle Street by an underpass of the railway line. The underpass has restricted length and width. The site does not include a sufficient frontage to enable an access of acceptable standards to be formed onto the public highway. Development is likely to have a low impact on biodiversity value.
SK033; Off Gargrave Road, northeast of Aireville Grange; 0.666 ha.																					Planning Permission approved (63/2008/8274) for Use Class B1 Office Development Reserved Matters. Hence, site not to be taken forward.
SK034; Mill and builders yard north of Marton Street; 0.27 ha.																					Planning Permission approved (63/2013/13343) for access improvements to the commerical unit on site. The rest of the site is deemed unviable for residential development of sufficient size. Hence, site not to be taken forward.
SK037; Land to rear of former Granville Street; 0.739 ha.																					Planning Permission approved (63/2011/11998), and approval for subsequent related applications, for 57 dwellings in conjunction with SK038. Hence, site not to be taken forward.
SK038; Former Council offices, Granville Street; 0.613 ha.																					Planning Permission approved (63/2011/11998), and approval for subsequent related applications, for 57 dwellings in conjunction with SK037. Hence, site not to be taken forward.

	Sust	ainabi	ilitv A	onra	isal ∩	biecti	ves														
Site reference, name/address & area Skipton	1	2	3					8	9	10	11	12	13	14	15	16	17	18	19	2	Summary of Issues and Mitigation at Recommendations Recommendat
SK044; Former allotments and garages, Broughton Road; 0.591 ha.	0	0	+	+	+	+	0	+	-	0	0	0	++	0	+	+	+	0	+	4	Level 3 (Pass): Opportunity for residential development here to improve the appearance of an existing site in the Skipton urban area. There are no significant physical barriers, but access along lngs Lane can be improved. Access road is unadopted so could serve up to 5 dwellings with landowners permission. Ings Lane could be made up to adoptable standard. Alternatively the site can be accessed via Niffany Gardens & Station Rd. Eastern part of the sites lies adjacent to an area at medium risk of surface water flooding. Development is likely to have a low impact on biodiversity value.
SK046; West of Ings Lane; 1.667 ha.	0	0	+	+	+	+	0	-	-	0	0	0	++	0	+	+	+	0	+	4	Level 2: The site has approximately half of its area in FRZ3, and has medium surface water flooding. The site is landlocked as there is no access to an adopted highway. ELR 2017 recommends land currently in employment use (including this site) is retained and protected for employment use. Development is likely to have a low impact on biodiversity value.
SK047; West of Ings Lane/south of railway; 0.482 ha.																					Planning Permission approved (63/2014/15262) for extensions to existing building to improve existing storage facilities for the current business use. Hence, site not to be taken forward (note EA mapping now shows this site area in in either FRZ2 or FRZ3 area).
SK049; East of A629; south of Sandylands, west of Carleton Road; 6.02ha	+	+	0	0	0	0	0	+		0	+	0	+	-	+	+	+	0	+	4	Level 2: 17.329ha of the SHLAA site has outline approval (63/2015/15792) for mixed use development comprising business/employment floorspace (use classes B1, B2 & B8) and residential dwellings (use class C3) with access from the A629 and Carleton Road, provision of infrastructure and associated landscaping. The remainder of the site is 6.02ha in area. The majority of the rest of site is in FRZ3, but a proposed flood allieviation Scheme is likely to improve flood risk in this area in the longer term. North west of the site is in an area of medium and long term risk of surface water flooding. ELR 2017 recommends this site is alloacted for employment led mixed use development.
SK051; West of the junction of Carleton New Road and Carleton Road; 0.81 ha.	0	0	+	+	+	+	0	+		0	0	-	++	0	+	+	+	0	+	4	Level 2: The site is in the Conservation Area, and it is deemed to be of importance in terms of an open green space in the area. The site has noticeable flooding risks, with areas of the site in FRZ2 and FRZ3. The site's western edge has high risk of surface water flooding. Development is likely to have a low impact on biodiversity value.
SK052; Croft House, Carleton Road; 0.39 ha.																					Planning Permission approved for (63/2012/12292) Change of use from commercial offices, formerly NYCC Highways, to single private family residence. This permission has been implemented. Hence, the site not to be taken forward.
SK054; Land west of Carleton Road, west of Eller Beck; 1.745 ha.	0	0	+	+	+	+	0	+		0	0	-	++	0	+	+	+	0	+	4	Level 2: The majority of the site's area is in FRZ2 and FRZ3. The eastern portion of the site is in the Conservation Area. Site is at low, medium and high risk of surface water flooding. Safe access can be achieved. Development is likely to have a low impact on biodiversity value.
SK058; Whitakers Factory Site, Keighley Road; 0.492 ha.	-	-	+	+	+	+	0	0	++	0	+	0	++	0	+	+	+	0	+	4	Level 3 (Pass): Site is potentially suitable for residential development. Safe access can be achieved and site has low flood risk. Development of this site for residential would result in a loss of existing employment use. Site not recommended for retention as an existing employment use in the ELR 2017. Development is likely to have a low impact on biodiversity value.

	Sust	ainab	ility A	pprais	sal Ob	jectiv	es															
Site reference, name/address & area	1	2	3	4	5	6	7	8	9	10	11	12	13	14	15	16	17	18	19	20	Summary of Issues and Recommendations	Mitigation and Recommendation
Skipton																						
SK060; Business premises and land west of Firth Street; 1.688 ha.	-	-	+	++	+	++	0	++	+	0	0	+	++	0	+	+	+	0	+	+	Level 3 (Pass): The ELR 2017 recommends the wood yard to the south of this site be retained for employment use. The remainder of the site is 1.323ha in area. The majority of the site is in FRZ1 with the western boundary deemed to have medium to high surface water flooding risk. There may be opportunities for appropriate intensification of the site's residential density subject to further site specific analysis. The site is in the Conservation Area. The Heritage Impact Assessment, Oct 2016 states that conversion of buildings and the construction of new buildings on site would have a large beneficial impact on the Conservation Area. Access to the site should have visibility of 60m x2m. Development of this site for residential would result in a loss of existing employment use. Development is likely to have a low impact on biodiversity value.	1a, 2, 5a, 5b, 6, 7
SK061; East of Canal, west of Sharpaw Avenue; 3.66 ha.	0	0	0	0	0	+	0	+	-	0	0	-	+	0	+	+	+	0	+	+	Level 3 (Pass): A suitable large site on the edge of the town which is deemed suitable for residential development. Safe access can be achieved onto Cawder Road. The western edge of the site falls in flood zone 3a. The west and southern part of the site is within a medium/low area of surface water flooding. The site is located in the Conservation Area. The Heritage Impact Assessment, Oct 2016 states that residential development of the site would have a slight adverse impact on the setting of the Conservation Area and the Leeds Liverpool Canal.	2, 4, 5a, 5b, 6, 9
SK080; Land north of Skipton Auction Mart at roundabout junction with A65; 1.59 ha.	+	+	+	+	+	+	0	+	++	0	0	0	++	-	+	+	+	0	+	+	Level 2: ELR 2017 recommends this site is allocated for employment use. The southern and western parts of the site is recommended for LGS deisgnation. Development is likely to have a low impact on biodiversity value.	
SK80a: Land north of Gargrave Road and south of A65; 2.581ha	0	0	+	+	+		0	+	++	0	0	0	++		+	+	+	0	+	+	Level 3 (Pass): The northern edge of the site is not suitable for residential development due to the presence of the SINC and also the presence of the adjacent A road (A65), which would have some noise and air quality impacts from passing traffic. In order to mitigate against the negative effects and pressure development may have on these areas there is an opportunity for the creation of a green infrastructure corridor running adjacent to the northern boundary of the site. It is envisaged that this site would be developed in conjunction with sites SK081, SK108 & SK082 and this green infrastructure corridor would extend through these adjoining sites. There are several access options for this site including Gargrave Road, Parkwood Way, Park Wood Drive and White Hills Lane. NYCC Highways have indiacted that access would be possible direct from Gargrave Road. There is a required visibility of 60m x 2m looking east towards Skipton as within the 30 mph speed limit. Visibility of 120m x 2m will be required westerly as this goes in to the 40 mph speed limit. The site performs well regarding any flood risk. Development is likely to have a low impact on biodiversity value.	

	Sust	ainab	ility A	ppra	isal O	bjecti	ives															
Site reference,	1	2	3	4	5		-	8	9	10	11	12	13	14	15	16	17	18	19	20	Summary of Issues and	Mitigation and
name/address & area Skipton																					Recommendations	Recommendation
SK081; Land west of Parkwood Drive and Stirtonber; 4.963 ha.	0	0	+	+	+	+	0	+	+	0	0	-	++		+	+	+	0	+	+	Level 3 (Pass): A large part of this site is recommended for LGS. The site is a relatively tranquil site within the Skipton urban area. The western and southern boundary of the site is immediately adjacent to Skipton Conservation Area. The only part of this site that is considered suitable for allocation is the eastern part of the site. Existing tree copse within this part of the site should be protected through the creation of green infrastructure areas in the centre and west of the site. The creation of these areas would mitigate against the negative effects and pressure development may have on this part of the site. The site is in very close proximity to the YDNP boundary and a SINC. It is envisaged that this site would be developed in conjunction with sites SK080a, SK108 & SK082 and this green infrastructure corridor would extend through these adjoining sites. There are several access options for this site including Gargrave Road, Parkwood Way, Park Wood Drive and White Hills Lane. NYCC Highways have indiacted that access would be possible direct from Gargrave Road. There is a required visibility of 60m x 2m looking east towards Skipton as within the 30 mph speed limit. Visibility of 120m x 2m will be required westerly as this goes in to the 40 mph speed limit. The eastern part of the site is within a medium risk of surface water flooding. Development is likely to have a low impact on biodiversity value.	3, 4, 5a, 5b, 7, 9
SK082; Land bounded by White Hills Land and A65; 0.843 ha.	0	0	+	+	+	+	+	+	++	0	0	0	++		+	+	+	0	+	+	Level 3 (Pass): The site performs well regarding flood risk. The site is in very close proximity to the YDNP boundary and a SINC. In order to mitigate against the negative effects and pressure development may have on these areas there is an opportunity for the creation of a green infrastructure corridor running adjacent to the western boundary of the site. It is envisaged that this site would be developed in conjunction with sites SK080a, SK108 & SK081 and this green infrastructure corridor would extend through these adjoining sites. Links may be developed with the existing childrens' outdoor play facilities on land to the south east. Potential site for new primary school provision in Skipton located to the south east of the site (within site SK108). There are several access options for this site including Gargrave Road, Parkwood Way, Park Wood Drive and White Hills Lane. NYCC Highways have indiacted that access would be possible direct from Gargrave Road. There is a required visibility of 60m x 2m looking east towards Skipton as within the 30 mph speed limit. Visibility of 120m x 2m will be required westerly as this goes in to the 40 mph speed limit. Development is likely to have a low impact on biodiversity value.	
SK083; Land bounded by A65, White Hills Lane and Raikes Road; 2.45 na.																					Planning Permission approved (63/2013/13748) for residential development. Hence site not to be taken forward.	
SK084; Land between A65 and Grassington Road; 27.751 ha.	0	0	+	+	-		0	+	0	-		-	+		0	-	-	0	+	+	Level 2: North west of this site is recommended as a draft LGS designation. Development of this site would have negative impacts on landscape character. The site is in the Conservation Area, and there is a scheduled ancient monument on the site. The site is in a prominent location in the north of Skipton. Development on this very large site would negatively change the setting of Skipton and its visual character. Sections of the east and west of the site are within medium to high risk of surface water flooding.	
SK086; East of junction of Skipton Road and Embsay Road; 3.26 ha.																					Planning Permission approved (63/2015/16113) for residential development, including layout and access requirements. Hence site not to be taken forward.	

	Sust	ainah	ilitv A	pprai	sal Ob	jectiv	es														
Site reference,	1	2	3	4	5	6	7	8	9	10	11	12	13	14	15	16	17	18	19	20	,
name/address & area Skipton																					Recommendations Recommendation
																					2,3,4,5b,7,9
SK087; Land to the north of A6131 and south of A65; 2.11 ha.	0	0	+	+	0	+	0	+	++	0	0	-	++	0	+	0	0	0	+	+	Level 3 (Pass): Site has a listed milestone on its southeastern boundary. The site performs well regarding any flood risk. In terms of highway access, sight lines are acceptable in both directions but the site will require a footway link alongside the A6131 to the bus stop at Overdale Static Caravan Site as a minimum requirement Development is likely to have a low impact on biodiversity value.
SK088; Hawbank Fields, North of Otley Road and south of A6132; 12.252 ha.	0	0	+	0	-	+	0	+	-	-	0	0	++	-	+	0	0	0	+	+	Level 3 (Pass): It is considered that the eastern part of the site has strong landscape visual character. It is recommended that the central part of the site is suitable for residential development. Parts of the southern half of the site is within flood zone 2 & 3a and is at medium/high risk of surface water flooding (along Skibeden Back). This southern area also has strong landscape visual character and biodiversity value, which should be retained to protect this existing entrance to the town. There is an opportunity to create a green infrastructure corridor within the site parallel to the west site boundary, linking to existing green infrastructure networks within Skipton. Otley Road, to the site's southern boundary, is also a busily trafficked road with relatively poor sightlines in this area. Acceptable access can be achieved from Harrogate Road with visibility of 120m x 2m and footway link provided. Development is likely to have a low impact on biodiversity value.
SK089; Land at Elseycroft, south of Otley Road; 12.115 ha.	0	0	+	0	-	+	0	+	+	-	0	0	++	-	+	-	0	0	+	+	Level 3 (Pass): A small part of flood zone 2 lies adjacent to the north west boundary of he site. The central and south east part of the site is in an area of medium to high risk of surface water flooding. Access to the site is acceptable in principle from Otley Road and Elsey Croft. The site provides opportunities to create areas of green infrastructure in the north and south of the site. A green infrastructure corridor in the north of the site would complement the southern portion of SK088 across Otley Road to retain this existing approach to the town.Development is likely to have a low impact on biodiversity value. It is expected that a new primary school will be provided on 1.8ha of the total site area of sites SK089 & SK090.
SK090; Land north of Airedale Avenue east of railway line; 2.394 ha.	0	0	+	0	-	+	0	+	-	-	0	0	++	-	+	-	0	0	+	+	Level 3 (Pass): 63/2007/7981 - approval for contruction of 5 dwellings, now completed. SHLAA site boundary has been amended to exclude this area. The western portion of the site has valuable open green space with an existing footpath leading down towards the railway bridge. This path links to other existing green infrastructure networks within Skipton.The site provides opportunities to create areas of green infrastructure in the west and south of the site. The site is accessible from Wensleydale Avenue. Flood zone 2 lies along part of the western boundary of the site. The site is in a medium/high risk of surface water flooding. Development is likely to have a low impact on biodiversity value. It is expected that a new primary school will be provided on 1.8ha of the total site area of sites SK089 & SK090.
SK094; Land bounded by Carleton Road, railway line, and A629; 11.325 ha.	0	0	+	0	-	+	0	+	-	-	-	0	+	-	+	0	0	0	+	+	Level 3 (Pass): This site is suitable only in part, as the flood risk is significant, with FRZ2 and FRZ3 present on the site. The central and northern areas are more suitable. Areas at medium/high risk of surface water flooding exist throughout the site. A pedestrian bridge connects to the southern area which is used recreationally by Skipton residents. This southern area has also landscape value. This site is located close to the A629 to the south, and hence residential development should be set back from this A road in any case. Safe access can be achieved. There is a current application on this site proposing resindetial development for 67 houses, parking, access road and cycle circuit track. (63/2016/17465).

	Sus	tainat	ility	Apr	oraisa	al Obi	jective	es														
Site reference, name/address & area	1	2	_	3	4	5	6	7	8	9	10	11	12	13	14	15	16	17	18	19	20	Summary of Issues and Mitigation and Recommendations Recommendation
Skipton																						
SK095; Auction Mart and access land to north; 2.0 ha.	+	+	+	٠	0	+	+	0	+	++	0	0	0	++	0	-	0	0	0	+	+	Level 2: This site performs well when subject to SA. The ELR 2017 states that this site provides potential for expansion to the established area to the west, however the ELR recommends the site is not allocated for employment uses. There is good access to the A road. Development is likely to have a low impact on biodiversity value.
SK096; Land to west of Aireville Park; 3.907 ha.	0	0	+	+	0		0	0	-	+	0	-	-	++	-	+	0	0	0	+	+	Level 2: Part of the site is under the designation of the sports pitch, with a golf course on the eastern section. The site is in the Conservation Area. The site is recommended as a LGS designation. Site is adjacent to an area at medium/high risk of surface water flooding. Southern boundary of the site is adjacent to flood zone 3a. The site has no direct connection/frontage to a highway maintainable at the public expense. Development is likely to have a low impact on biodiversity value.
SK097; Land to west of Miniature Golf Course, Aireville Park; 0.429 ha.	0	0	+	٠	0	1	0	0			0	-	-	++	-	+	0	0	0	+	+	Level 2: Part of the site is under the designation of the sports pitch, with a golf course on the eastern section. The site is in the Conservation Area and is recommended as a LGS designation. The site is within flood zone 3a and within a high risk area of surface water flooding and has no direct connection/frontage to a highway maintainable at the public expense. Development is likely to have a low impact on biodiversity value.
SK098; Land South of Swimming Pool, Aireville Park; 0.312 ha.	0	0	+	F	+	1	0	0		-	0	-	-	++	-	0	+	+	0	+	+	Level 2: The site is viewed as assisting to extend and improve the sports and recreational facilities in Aireville Park. There is a medium and high risk surface to the west of the site. There is no access to an adopted highway. Development is likely to have a low impact on biodiversity value.
SK099; South of Gargrave Road, north of Craven College; 1.12 ha.	+	+	C)	0	0	+	0	+	+	0	0	-	++	0	+	0	0	0	+	+	in an area at medium/high risk of surface water flooding. It is considered that this site may be more suitable for employment use to complement the existing cluster of employment/educational uses in the northwest of Skipton. There is good access to the A road, without the need to pass through residential development. Development is likely to have a low impact on biodiversity value.
SK101; East of Keighley Road and south of Cawder Lane; 3.999 ha.	0	0	-	-	-	0	+	0	+	+	0	-	0	++	-	+	+	+	0	+	+	Level 3 (Pass): The site can be accessed from the north and access exists to the pedestrian and cycle walkway along the canal via Horse Close bridge. Acceptable visibility to site can be achieved. It would be recommended that a bridge be built to serve the new housing. This would need a wider traffic assessment undertaking. The western boundary is adjacent to flood zone 3a. Areas of medium/high risk of surface water flooding. Development is likely to have a low impact on biodiversity value.
SK103; Clay Hall Farm, Broughton Road; 0.346 ha.																						Planning Permission outline approval (63/2016/17312) for erection of 20 dwellings and including site SK136. Approval for the erection of 2 dwellings (63/2016/17352).

	Sue	rainah	vility	Δnn	raies	al Ohi	ective																	
Site reference, name/address & area Skipton	1	2			4	5	6	7	8	9	10	11	12	13	14	15	16	17	18	19	2	20	Summary of Issues and Recommendations	Mitigation and Recommendations
SK108; Land west of Park Wood Drive and Stirtonber; 10.964 ha.	0	0	+		+	+	+	+	+	++	-	0	0	++	-	+	+	+	0	+		+ cc Tr SI pr op ru er sit cc ar pr thi Dr ac re wi Vi	evel 3 (Pass): Site now excludes the revised Skipton onservation area that covered the southwestern area of the site. The site is in very close proximity to the YDNP boundary and a siNC. In order to mitigate against the negative effects and ressure development may have on these areas there is an pportunity for the creation of a green infrastructure corridor unning adjacent to the western boundary of the site. It is nvisaged that this site would be developed in conjunction with ites SK080a, SK081 & SK082 and this green infrastructure orridor would extend through these adjoining sites. An 1.8ha rea of land within this site has been safeguarded for a new rimary school in Skipton. There are several access options for his site including Gargrave Road, Parkwood Way, Park Wood wrive and White Hills Lane. NYCC Highways have indiacted that coess would be possible direct from Gargrave Road. There is a equired visibility of 60m x 2m looking east towards Skipton as within the 30 mph speed limit. The silicity of 120m x 2m will be required westerly as this goes in to the 40 mph speed limit. Development is likely to have a low impact on biodiversity value.	3, 4, 5a, 5b, 7, 9
SK109; North and west of Ling Fields, east of A629 Skipton bypass; 0.607 ha.																							Planning Permission approved (65/2015/15388) for warehouse & precourt/parking. Hence site not to be taken forward.	
SK111; Premises and car park at Bowers Wharf, Sackville Street; 0.061 ha.																							evel 1: Site is below 0.1 hectares in size and is not capable of ccommodating at least 5 dwellings.	
SK113; Land between Skipton Auction Mart and canal; 3.84 ha.	+	+	0		0	0	0	+	-		0	0	-	++	0	-	-	0	0	+		ris Hi If t ac As sli ar all	evel 2: The majority of the site is in FRZ3. High surface water sk areas in the western and eastern parts of the site. NYCC lighways have indicated that SK113 is acceptable for commercial. the site was considered for employment use access could be chieved via the Auction Mart site. The Heritage Impact is sesment Oct 2016 states that development would have a very light adverse impact on the setting of the Leeds Liverpool Canal, n undesignated heritage asset. ELR2017 recommends this site is llocated for employment use. Development is likely to have a low npact on biodiversity value.	
SK114; Cawder Gill/Horse Close; 9.919 ha.	0	0	0		0	0	+	0	+	++	0	-	0	++		+		-	0	+		pla the sit W 63 the bc 63 mi inf ex the me inf lin no we	evel 3 (Pass): Only southern half of this site is available after a lanning application for residential development was approved for ne northern half (63/2015/15503). Access could be achieved via ite SK124 (gargage site) or via existing reservoir track from Whinny Gill Road, which provides access to scheme 3/2015/15503. This scheme has not yet been implemented, nerefore the site has been assessed on this basis. Two wooded hylls exist on the site. One running east to west across the north oundary of the site (immediately to the south of the northern ortion of SHLAA site SK116, subject to planning consent 3/2015/15503), and the other running east to west across the niddle of the site. These areas are proposed as a green infrastructure corridors within the site, providing links to the xisting PROW network. The site slopes steeply to the east and ne most north eastern part of the site is characterised by open noorland. This area is proposed as a green infrastructure corridor niking to the area of GI proposed running east to west across the orthern boundary of the site, characterised by the existing wooded ghyll. Site in FRZ1. Development is likely to have a low inpact on biodiversity value.	

	Sust	ainabi	ility A	pprais	sal Ob	jectiv	es															
Site reference,	1		3		_	6	7	8	9	10	11	12	13	14	15	16	17	18	19	20	·	ation and
name/address & area Skipton																					Recommendations Recommendations	mendation
SK116; Land to east of canal and west of High Laithe Farm, Snaygill; 3.806 ha.	0	0	+	-	+	+	0	0	+	0	-	0	++	-	+	+	+	0	+	+	Level 2: The site itself has no direct connection/frontage to a highway maintainable at the public expense, is accessed via a track from the A6131 Keighley Road and crossed the canal using a narrow bridge. This would need a wider traffic assessment undertaking. Access to this site could be achieved via site SK101, located immediately to the north, however NYCC Residential Highway Design Guide recommends that sites yielding over 100 dwellings should preferably have two points of access. As the two sites would yield well over 100 dwellings it is considered that this site is constrined in terms of access. Opportunity for sustainable travel with the existing walkway by the canal. Flood zone 3a is adjacent to the western site boundary, along the canal. Area of medium risk of surface water flooding along the northern boundary of the site. Development is likely to have a low impact on biodiversity value.	5b, 6,9
SK118; JN Bentley Ltd, Snaygill Industrial Estate, west of Keighley Road; 0.792 ha.	+	+	0	0	0	0	+	+	+	0	+	0	++	0	+	+	+	0	+	+	Level 2: An employment use can be considered suitable in this existing industrial area. Acceptable access exists. ELR 2017 recommends this site is retained as employment use. Development is likely to have a low impact on biodiversity value.	
SK119; Land south of Whinny Gill Reservoir; 6.571 ha.	0	0				+	0		0	-	0		++		+	0	0	0	+	+	Level 2: Comments from NYCC Highways state that the site is landlocked, however information from the site owner states that suitable access to the site could be achieved via approved scheme 63/2015/15503 on the adjoining land to the west, which is within the same ownership as site SK119. The layout for this approved scheme shows an access spur, which would provide direct access into the adjoining site SK119. This scheme has not yet been implemented, therefore the site has been assessed on this basis. If existing access constraints can be overvome in the future it is recommended that the site is divided into two parts based on the stream running though the depression of land in the central part, which is partly surrounded by trees. This central area of the site has also the highest risk of surface water flooding on the site. The majority of the site is in FRZ1. There is an area of medium risk of surface water flooding in the western section of the site. Development is likely to have a low impact on biodiversity value.	
SK120; Former ATS Site, Carleton Road; 1.012 ha.																					Planning Permission approved (63/2016/17515) outline for residential development with all matters reserved.	
SK121; Land at Unit 1, Mill Lane; 0.03 ha.																					Level 1: Site is below 0.1 hectares in size and is not capable of accommodating at least 5 dwellings.	
SK122; Former Council offices, Granville Street; 0.613 ha.																					Planning Permission approved (65/2014/15027) for warehouse & forecourt/parking. Hence site not to be taken forward.	
SK124; Garages off Cawder Road; 0.084 ha.	0	0	0	0	0	+	0	+	++	0	0	0	++	+	+	+	+	0	+	+	Level 3 (Pass): The site is too small to pass Stage 1 on its own, but it can be developed as a suitable access to service any potential development on the southern end of SK114. Brownfield site. Safe access can be achieved. Site in FRZ1.	9
SK125; Land adjacent to 50 North Parade; 0.125 na.																					Planning Permission approved (63/2016/17338) for residential development. Hence site not to be taken forward.	
SK126; Land adjacent to 112 Princes Drive; 0.037 na.																					Level 1: Site is below 0.1 hectares in size and is not capable of accommodating at least 5 dwellings.	
SK127; Land adjacent to Marina Crescent; 0.09 na.																					Level 1: Site is below 0.1 hectares in size and is not capable of accommodating at least 5 dwellings.	

	Sust	ainabi	lity A	pprais	sal Ob	jectiv	es															
Site reference, name/address & area Skipton	1	2	3	4	5	6	7	8	9	10	11	12	13	14	15	16	17	18	19	20	Summary of Issues and Recommendations	Mitigation and Recommendations
SK128; 22-24 Shortbank Road; 0.065 ha.																					Level 1: Site is below 0.1 hectares in size and is not capable of accommodating at least 5 dwellings.	
SK129; Land to east of Water Street; 0.05 ha.																					Level 1: Site is below 0.1 hectares in size and is not capable of accommodating at least 5 dwellings.	
SK130; Craven buildings, Church Street/Craven Street; 0.147 ha.																					Planning Permission approved (63/2008/8257, and subsequent related applications 63/2009/10200 & 63/2015/15965) for residential development. Hence site not to be taken forward.	
SK131; Land adjacent to 11 Mill Bridge; 0.011 ha.																					Level 1: Site is below 0.1 hectares in size and is not capable of accommodating at least 5 dwellings.	
SK132; Belle Vue Mills, Broughton Road; 0.278 ha.																					Planning Permission approved (63/2014/14656) for residential development. Hence site not to be taken forward.	
SK133; Land between Swadford Street and Albert Terrace; 0.05 ha.																					Level 1: Site is below 0.1 hectares in size and is not capable of accommodating at least 5 dwellings.	
SK134; Land east of Shortbank Road; 11.93 ha.																					Level 1: The site is located within, adjoining or adjacent to a principal town, key service centre, local service centre or service village identified in the local plan settlement hierarchy.	
SK135; Skipton Rock Quarry, Harrogate Road; 4.61 ha.	+	+	0	0	0	0	0	+	-	0	0	0		-	0	0	0	0	+	+	Level 2: Employment use can be an option here. The ELR 2017 recommends that the site is allocated for employment use (not B1) subject to a detailed Ecological Appraisal. The site and its environs has nature conservation importance under an Biodiversity Action Plan, and so any future employment use would need to be sensitively designed and operated. The site is located outside the urban area to Skipton but it has good access to an A road, without having to transverse any residential areas. It is considered that access to the site is acceptable via the unadopted road given the traffic trade off. North, central and western part of the site is at medium/high risk of surface water flooding. Development is likely to have a high impact on biodiversity value.	
SK136; Land adjacent to Clay Hall Farm, Broughton Road; 1.12 ha.																					Planning Permission outline approval (63/2016/17312) for erection of 20 dwellings and including site SK136. Approval for the erection of 2 dwellings (63/2016/17352).	
SK137; Land to east of Grassington Road; 2.541ha	0	0	0	0	0	+	0	+	+	0	-	-	+	-	+	-	-	0	+	+	Level 3 (Pass): It is a greenfield site located on the edge of Skipton, within the Conservation Area. Site is within flood zone 1, however the southern part of the site is at high risk of surface water flooding. Safe access can be achieved to the site. Development is likely to have a low impact on biodiversity value.	2,3,4, 5a, 5b, 7, 9
SK138: Land south of Broughton Road, Skipton	0	0	-	-	-	+	0	+	-	0	-	0	++	-	+	-	-	0	+	+	Level 3 (Pass): The majority of the site is in FZ1 with the north east corner of the site being in FZ3. The site is located on the edge of Skipton to the west of Skipton bypass, which means development of the site would have minor negative impacts, as it would represent residential development beyond the physical boundary of the bypass, to the west of the town. Access is acceptable on to this site if adjoins the bypass to the east. Development is likely to have a low impact on biodiversity value.	2, 5b, 7, 9

	Susta	ainabi	lity A	pprais	sal Ob	jective	s															
Site reference, name/address & area	1	2	3	4	5	6	7	8	9	10	11	12	13	14	15	16	17	18	19	20	Summary of Issues and Recommendations	Mitigation and Recommendations
Thornton in Craven																						
TC001; Land to the west of Cam Lane; 0.038 ha.																					Stage 1: Site is not located in a settlement within the designated Spatial Strategy hierarchy of Craven.	N/A
TC003; Land to the east of Cam Lane; 3.295 ha.																					Stage 1: Site is not located in a settlement within the designated Spatial Strategy hierarchy of Craven.	N/A
TC004; Land off Church Road; 2.211 ha.																					Stage 1: Site is not located in a settlement within the designated Spatial Strategy hierarchy of Craven.	N/A

	Sust	ainabi	lity Ap	prais	al Obj	jective	es															
Site reference, name/address & area	1	2	3	4	5	6	7	8	9	10	11	12	13	14	15	16	17	18	19	20	Summary of Issues and Recommendations	Mitigation and Recommendations
Wigglesworth																						
WG001; Land east of Jack Lane; 0.964 ha.																					Stage 1: Site is not located in a settlement within the designated Spatial Strategy hierarchy of Craven.	N/A
WG002; The Old Vicarage, Tosside; 0.619 ha.																					Stage 1: Site is not located in a settlement within the designated Spatial Strategy hierarchy of Craven.	N/A

SITE AS	SSESSMENT PART 2	
Settlement Code	Settlement	
НВ	High Bentham	
LB	Low Bentham	
BR	Low Bradley	
BU	Burton in Lonsdale	
CA	Carleton	
CN	Cononley	
CW	Cowling	
SC	Cross Hills, Glusburn	
SG	Settle	
SC	Sutton in Craven	

	Sust	ainabi	ility A	pprai	isal O	bject	ives															
Site reference,	1	2	3	4	5	6	5 7	7	8	9	10	11	12	13	14	15	16	17	18	19	20	0 Summary of Issues and Recommendations Mitigation and
name/address & area																						Recommendations
Bentham																						
HB001 Golf Club car park and clubhouse, Robin Lane, Higher Bentham 0.674ha.	0	0	-	-	-	+	. ()	-	++	+	+	+	++	0	+	-	-	0	+	+	Development would result in the loss of facilities ancillary to a sports pitch, i.e. the loss of a golf course car park and clubhouse. Therefore, a housing allocation is unlikely to be appropriate, unless the means to deliver equivalent replacement facilities can be secured. Unsuitable for allocation
HB003 Bank Head, west of Robin Lane, south of Lakeber Drive, Higher Bentham 0.902ha	0	0	+	+	+	+	+ ()		++	+	0	+	++	-	+	+	+	0	+	+	The local highway authority advises that an access with acceptable visibility cannot be provided due to the road alignment along the site frontage. Therefore, the site is unsuitable for a housing allocation.
HB006 East of Duke Street and to rear of Main Street, Higher Bentham 0.206ha	0	0	+	+	+	4	. ()	0	++	+	0	0	++	0	+	+	+	0	+	+	The site once benefitted from planning permission for the construction of three dwellings, but the constrained nature of the site leaves doubt about its capacity to accommodate more. On current evidence, the site may not be capable of accommodatiing at least five dwellings, despite being 0.206ha in area, and is therefore not suitable for allocation due to its small size.
HB008 Land south west of police yard, Main St, High Bentham 0.158ha	0	0	++	++	++	+	()		+	+	0	+	++	+	+	++	++	0	+	+	The developable area of the site is restricted by a wayleave for a public sewer. Therefore, on current evidence, the site may not be capable of accommodatiing at least five dwellings, despite being 0.158ha in area. In addition, the local highway authority advises that site has no direct connection/frontage to a public highway and an acceptable access cannot be formed. The site is in a location where there is some surface water flood risk. The site is not suitable for allocation due to its small size and inadequate access.
HB011 Primary school, east of Robin Lane, west of Lowcroft, Higher Bentham 0.962ha	0	0	++	++	++	- +	+ ()	+	++	+	++	0	++	+	+	++	++	0	+	+	The school has been replaced and is now redundant. The main building is within and the playing fields/open space are adjoining the recommended conservation area. Development of the site would be likely to have a low impact on biodiversity value. The landowner, North Yorkshire County Council, has identified the site for a development of approximately 70 units of extra care housing.
HB013 Land adjacent to Lairgill House, Mount Pleasant, Higher Bentham 0.11ha.																						The site has planning permission for one dwelling (decision no. 08/2009/9390). Allocation not necessary
HB014 Land to east of Lairgill Row on Butts Lane, High Bentham 0.426 ha	0	0	+	+	+	4	. ()	+	0	+	+	-	++	0	+	+	+	0	+	+	The site is in FZ1, but is at risk from surface water flooding (30, 100 and 1000 year extent). Risk of groundwater emergence is 25-50%. The conservation area appraisal shows the site partly within the recommended conservation area, partly making a strong contribution, within a highly significant fixed view and adjacent to a key building (Lairgill Row). Development of the site would be likely to have a low impact on biodiversity value.

	Sust	ainabi	lity Ap	prais	al Ob	jective	es															
Site reference,	1	2	3	4	5	6	7	8	9	10	11	12	13	14	15	16	17	18	19	20	Summary of Issues and Recommendations	Mitigation and
name/address & area																						Recommendations
Bentham																						
HB017 West of Station Road, south of railway station, High Bentham 1.153 ha	-	-	+	+	+	+	0	+	++	+	+	+	++	+	+	+	+	0	+	+	The site is used for business/employment purposes. The site is in FZ1, with no risk from surface water and a risk of groundwater emergence of 50-75%. Development of the site would be likely to have a low impact on biodiversity value. The ELR recommends retention for employment use.	Continue to consider for employment
HB020 Storage Yard and premises, west of Mayfield Road, High Bentham 0.266ha.	-	-	-	-	-	+	0	-		+	+	+	++	0	+	-	-	0	+	+	The site is unsuitable for a housing allocation due to flood risk - the majority being in FZ3a and the rest in FZ2. (Risk of groundwater emergence is 50-75%.)	Unsuitable for allocation
HB022 North of Bigber Farm Higher Bentham 1.812ha	0	0	-	-	-	+	0		++	-	0	-	++	-	+	-	-	0	+	+	The local highway authority advises that the site has no existing access and an acceptable access onto the B6480 is not achievable due to restricted visibility. The LHA is unclear as to whether the Barghs Meadow access road adjoins the site or whether there is a ransom strip. The site makes a strong contribution to the recommended conservation area for High Bentham. The site is unsuitable for a housing allocation due to inadequacey or uncertainty of access and heritage impact.	Unsuitable for allocation
HB023 (part) North of Low Bentham Road, High Bentham 1.659ha	0	0	-	-	-	+	0	0	+	-	0	+	++	-	+	-	-	0	+	+	The site is in FZ1, but the southwest corner is at risk from surface water flooding (30, 100 and 1000 year extent). The site satisfies the local highway authority and makes no contribution to the recommended conservation area for High Bentham, but is on the edge of the settlement and is grade 3 agricultural land. Development of the site would be likely to have a low impact on biodiversity value.	Continue to consider in comparison with other sites and with mitigation: 2,9
HB024 North of Lakeber Drive, High Bentham 0.872ha	0	0	-	-	-	+	0	0	++	-	0	+	++	-	+	-	-	0	+	+	The site is in FZ1, makes no contribution to the recommended conservation area for High Bentham and satisfies the local highway authority, but is on the edge of the settlement and is grade 3 agricultural land. Development of the site would be likely to have a low impact on biodiversity value. A public footpath crosses the site.	Continue to consider in comparison with other sites and with mitigation: 4
HB025 Rear of 38-54 Robin Lane and east of Butts Lane, High Bentham 2.807ha.	0	0	-	-	-	+	0	0	+	-	0	+	++	-	+	-	-	0	+	+	The site is in FZ1, but is partly at risk from surface water flooding (30, 100 and 1000 year extent) and the risk of groundwater emergence is 25-50%. The site makes no contribution to the recommended conservation area for High Bentham. The local highway authority advises that access can be provided from Butts Lane, but not Robin Lane, which may necessitate omission of the northern part of the site. Development of the site would be likely to have a low impact on biodiversity value. Fairly prominent.	Continue to consider in comparison with other sites and with mitigation: 2,9
HB026 North of Springfield Crescent and east of Butts Lane, High Bentham 2.577ha	0	0	-	-	-	+	0	0	++	-	0	+	++	-	+	-	-	0	+	+	The site is in FZ1. Part of the site boundary touches an area of surface water flood risk. Risk of groundwater emergence is 25-50%. About half the site is grade 3 agricultural land. The site makes no contribution to the recommended conservation area for High Bentham. Development of the site would be likely to have a low impact on biodiversity value. Fairly prominent.	Continue to consider in comparison with other sites and with mitigation: 2,9

	Sust	ainabi	ility A	pprais	sal C	Object	ives																
Site reference,	1	2	3	4	5	5 6	6	7	8	9	10	11	12	13	14	15	16	17	18	19	20	Summary of Issues and Recommendations	Mitigation and
name/address & area																							Recommendations
Bentham																							
HB027 Mount Pleasant, High Bentham 1.098ha.	0	0	+	+	+		+	0	+	+	-	0	-	++	-	+	+	+	0	+	+	The ELR recommends that the site should not be allocated for employment. The site is in FZ1, but part is at risk from surface water flooding (mostly 1000 year extent) and the risk of groundwater emergence is 25-50%. In the conservation area appraisal, the site adjoins the recommended conservation area and is identified as making a strong contribution, forming part of a highly significant fixed view and incorporating a key building (Old Quarry earthworks). The site is unsuitable for a housing allocation due to heritage impact.	Unsuitable for allocation
HB028 East of Station Road and south-west of Pye Busk, High Bentham 10.9ha.	0	0	-	-	+		-	0	-	+	-	-	-	++	-	+	-	-	0	+	+	The ELR recommends that the site should not be allocated for employment, but mixed use of unconstrained areas might be appropriate if aspirations can be realised. Potential for green infrastructure. The site is in FZ1, but areas are at risk from surface water flooding (30, 100 and 1000 year extent) and the risk of groundwater emergence ranges from >25% up to 50-75%. The site is grade 3 agricultural land. The conservation area appraisal shows the site adjoining the recommended conservation area, making a strong contribution and forming an important general view from a key building (St Margaret's church, grade II listed). The site does not appear suitable for allocation at this stage due to heritage impact and negatives for location, access, agriculture, landscape.	Unsuitable for allocation at this stage
HB028 (part) Southwest of Pye Busk, High Bentham 3.897ha.	0	0	-	-	-		+	0	0	+		0	-	0	-	+			0	+	+	The site is in FZ1, but partly at risk from surface water flooding (30, 100 and 1000 year extent) with a risk of groundwater emergence of 25-50%. The site satisfies the local highway authority. The site makes a strong contribution to the recommended conservation area and forms part of an important general view from a key building (St Margaret's church, grade II listed). The site is grade 3 agricultural land. The site is of low biodiversity value, which could be enhanced, but is located in close proximity to a SSSI. Flood risk and potential impact on the SSSI may be a concern, but the site is unsuitable for allocation due to heritage impact.	Unsuitable for allocation
HB029 East of Rose Cottage, Wenning Avenue, High Bentham 0.271 ha	0	0	-	-	-		+	0	-		-	0	+	++	-	+	-	-	0	+	+	The site is in FZ2, FZ3a and FZ3b, is partly at risk from surface water flooding (30, 100 and 1000 year extent) and the risk of groundwater emergence is 50-75%. The site is unsuitable for a housing allocation due to flood risk.	Unsuitable for allocation

	Susta	ainabi	lity Ap	prais	al Ob	ective	es															
Site reference,	1	2	3	4	5	6	7	8	9	10	11	12	13	14	15	16	17	18	19	20	Summary of Issues and Recommendations	Mitigation and
name/address & area																						Recommendations
Bentham																						
HB030 Land off Duke Street, High Bentham 6.287ha.	0	0	-	-	-	+	0		+	-	0	-	++	-	+	-	-	0	+	+	The local highway authority advises that an acceptable access cannot be achieved. Visibility is restricted (northerly). The site is in FZ1, but areas are at risk from surface water flooding (30, 100 and 1000 year extent). The site is grade 3 agricultural land. The conservation area appraisal shows the site adjoining and partly within the recommended conservation area, partly making a strong contribution and within highly and moderately significant fixed views. Access proposals would involve demolition of buildings within the recommended conservation area and within the highly significant fixed view. The site is not suitable for allocation due to inadequate access and heritage impact.	Unsuitable for allocation
HB031 Auction Mart and land south of Mount Pleasant, High Bentham 1.18ha	0	0	++	++	++	++	0		+	+	+	+	++	+	+	++	++	0	+	+	The ELR grades the site as poor and recommends allocation for mixed uses. The local highway authority advises that the site does not include sufficient frontage to enable an acceptable access to be formed. The site is in FZ1, but is partly at risk from surface water flooding (30, 100 and 1000 year extent), particularly near the B6480. The conservation area appraisal identifies a moderately significant view across part of the site, but no other contribution. The site is not suitable for allocation due to inadequate access.	Unsuitable for allocation. Landowner could discuss a trade-off for existing traffic with the highway authority. Other mitigations: 1b.2.5a.5b.
HB032 Land adjoining Riverside Caravan Park, High Bentham 2.159ha	0	0	-	-	-	+	0		++	-	0	+	++	-	+	-	-	0	+	+	The local highway authority advises that the site has no connection/frontage to a public highway (i.e. access cannot be provided). Therefore, the site is not suitable for allocation due to inadequate access.	Unsuitable for allocation
HB033 Land east of Butts Lane and north of 1-9 Springfield, High Bentham 1.839 ha	0	0	-		-	+	0		+	-	0	-	++	-	+		-	0	+	+	The local highway authority advises that visibility is restricted by the horizontal alignment of the road, the existing access is narrow and an acceptable access is not achievable. Access via HB025 may be a possibility. The site is in FZ1, but areas are at risk from surface water flooding (30, 100 and 1000 year extents) and the risk of groundwater emergence is 25-50%. In the conservation area appraisal, the site adjoins the recommended conservation area and is identified as making a strong contribution. The site is not suitable for allocation due to inadequate access and heritage impact.	Unsuitable for allocation
HB034 High Bentham Water Treatment Works 0.518 ha.	0	0				0	0		++	+	+	+	++	-	+			0	+	+	The site is not within, adjoining or adjacent to a settlement (it is located in open countryside). Access is via an unadopted road (track). The site is not suitable for allocation due to its isolated location and inadequate access.	Unsuitable for allocation
HB035 Cample Hatcheries, Low Bentham Road, High Bentham 0.501 ha																					The site has planning permission for residential development (decision no. 08/2014/15067).	Allocation not necessary

	Sust	ainabi	lity A	prais	al Ob	jective	es															
Site reference,	1	2	3	4	5	6	7	8	9	10	11	12	13	14	15	16	17	18	19	20	Summary of Issues and Recommendations	Mitigation and
name/address & area																						Recommendations
Bentham																						
HB036 Land to the East of Robin Lane, High Bentham 0.502 ha	0	0	-	-	-	+	0	-	++	-	0	+	++	-	+	-	-	0	+	+	The site is in FZ1, makes no contribution to the recommended conservation area for High Bentham and satisfies the local highway authority, but is on the edge of the settlement, has a risk of groundwater emergence of 25-50% and is grade 3 agricultural land. The site is approved for overflow parking etc for the golf club (decsion no. 08/2013/13979) and is located at an entrance to the town. Development of the site would be likely to have a low impact on biodiversity value.	Continue to consider in comparison with other sites and with mitigation: 2,9
HB038 Land south of Low Bentham Road, High Bentham. 0.891 ha.	0	0	-	-	-	+	+	-	++	-	0	+	++	-	+	-	-	0	+	+	The site is in FZ1, makes no contribution to the recommended conservation area for High Bentham and satisfies the local highway authority, but is on the edge of the settlement and is grade 3 agricultural land. Development of the site would be likely to have a low impact on biodiversity value. The education authority, North Yorkshire County Council, has identified part of the site (0.3ha) for development of a primary school extension.	Continue to consider in comparison with other sites
HB039 Land between Springfield Crescent and Tatterthom Road, High Bentham 0.996ha.	0	0	-	-	-	+	0	-	++	0	0	+	++	-	+	-	-	0	+	+	The site is in FZ1, is grade 4 agricultural land, makes no contribution to the recommended conservation area for High Bentham and satisfies the local highway authority, but is on the edge of the settlement and has a risk of groundwater emergence of 25-50%. Development of the site would be likely to have a low impact on biodiversity value. The site is at an entrance to the town.	Continue to consider in comparison with other sites and with mitigation: 2,9
HB040 Land to north of B6480, east of Tatterthorn Road, High Bentham 1.376 ha	0	0				0	0		+	0	0	+	++		+			0	+	+	The site is not within, adjoining or adjacent to the settlement (it is located in open countryside). The local highway authority advises that the site does not include sufficient road frontage to enable an acceptable access to be formed. The site is in FZ1, but partly at risk from surface water flooding (Fowgill Beck) and groundwater emergence (25-50%). The site is not suitable for allocation due to its isolated location and inadequate access.	Unsuitable for allocation
HB041 Land to south of B6480, east of Belle Bank, High Bentham 0.988ha	0	0				0	0		+	0	0	+	++		+			0	+	+	The site is not within, adjoining or adjacent to the settlement (it is located in open countryside). The local highway authority advises that the site does not include sufficient road frontage to enable an acceptable access to be formed. The site is in FZ1, but partly at risk from surface water flooding (Fowgill Beck) and groundwater emergence (25-50%). The site is not suitable for allocation due to its isolated location and inadequate access.	Unsuitable for allocation
HB042 Land between Pye Busk and Belle Bank, High Bentham 0.475ha	0	0	-	-	-	+	0	0	++	0	0	+	++	-	+	-	-	0	+	+	The site is in FZ1, is grade 4 agricultural land, makes no contribution to the recommended conservation area for High Bentham and satisfies the local highway authority, but is on the edge of the settlement and has a risk of groundwater emergence of 25-50%. Development of the site would be likely to have a low impact on biodiversity value. The site is at an entrance to the town.	Continue to consider in comparison with other sites and with mitigation: 2,9

	Sust	ainabi	lity Ap	prais	al Ob	jective	es															
Site reference,	1	2	3	4	5	6	7	8	9	10	11	12	13	14	15	16	17	18	19	20	Summary of Issues and Recommendations	Mitigation and
name/address & area																						Recommendations
Bentham																						
HB043 Land to east [west] of Fushetts Lane, High Bentham 0.497 ha	0	0	-	-	-	+	0		++	-	0	+	++	-	+	-	-	0	+	+	The local highway authority advises that the site has no direct connection/frontage to a public highway. Access is via an unadopted lane. The site is grade 3 agricultural land, on the edge of the settlement and is next to a builders' yard. The site is not suitable for allocation due to inadequate access.	Unsuitable for allocation
HB044 Land to west of Goodenber Road, High Bentham 1.87 ha	0	0	-	-	-	+	0		++	-	0	+	++	-	+	-	-	0	+	+	The site is in FZ1, is grade 3 agricultural land and makes no contribution to the recommended conservation area. The local highway authority advises that the site has no direct connection/frontage to a public highway and is unclear as to whether the Barghs Meadow access road adjoins the site or whether there is a ransom strip. Access via the adjoining site HB052 (possibly in conjunction with HB024) may offer a solution. Development of the site would be likely to have a low impact on biodiversity value. Provision of a new public footpath across the site would create a useful link in the local network and enhance local green infrastructure.	Continue to consider in conjunction with HB052 and HB024, in comparison with other sites and with mitigation: 4
HB045 Land north of Windy Hill, adjacent to Bull Copy, High Bentham 0.597ha	0	0				0	0	-	++	0	0	+	++		+			0	+	+	The site is not within, adjoining or adjacent to the settlement (it is located in open countryside) and is therefore not suitable for allocation due to its isolated location.	Unsuitable for allocation
HB046 Land to north of former Legion Hut, Grasmere Drive, High Bentham 0.011 ha.	0	0	++	++	++	++	0	?	+	+	+	0	++	+	+	++	++	0	+	+	The site is less than 0.1 hectares in size and is not capable of accommodating at least 5 dwellings. There are no comments from the local highway authority. The site is in FZ1, but in an area at risk from surface water. The conservation area appraisal highlights a Tree Preservation Order on the site. The site is in a central location, but is not suitable for allocation due to its small size.	Unsuitable for allocation
HB047 Land to the east of Duke Street, High Bentham 0.068ha	0	0	0	0	0	+	0	0	+	+	+	0	++	0	+	+	+	0	+	+	The site is less than 0.1 hectares in size and is not capable of accommodating at least 5 dwellings. The site is in FZ1, but in an area at risk from surface water. The site is within the recommended conservation area and makes some contribution. Flood risk and heritage impact may be a concern, but the site is not suitable for allocation due to its small size.	Unsuitable for allocation
HB048 Land to south of Mount Pleasant, High Bentham (HB027 part)	0	0	+	+	+	+	0	+	+	-	0	-	++	-	+	+	+	0	+	+	The ELR recommends that the site should not be allocated for employment. The site is in FZ1, but part is at risk from surface water flooding (mostly 1000 year extent) and the risk of groundwater emergence is 25-50%. In the conservation area appraisal, the site adjoins the recommended conservation area and is identified as making a strong contribution, forming part of a highly significant fixed view and incorporating a key building (Old Quarry earthworks). The site is unsuitable for a housing allocation due to heritage impact.	Unsuitable for allocation
HB050 Land Adjacent To Springfield Crescent,High Bentham 0.216ha																					The site has planning permission for two dwellings (decision no. 08/2013/13808).	Allocation not necessary

	Sust	ainabi	lity Ap	oprais	al Ob	jective	es															
Site reference,	1	2	3	4	5	6	7	8	9	10	11	12	13	14	15	16	17	18	19	20	Summary of Issues and Recommendations	Mitigation and
name/address & area																						Recommendations
Bentham																						
HB051 Land adjacent to 4 Goodenber Road, High Bentham 0.024ha	0	0	++	++	++	++	0	+	++	+	+	0	++	+	+	++	++	0	+	+	The site is less than 0.1 hectares in size and is not capable of accommodating at least 5 dwellings. The local highway authority advises that safe access is possible. The site is in FZ1 and, whilst surrounded by areas at risk from surface water flooding, is not at risk itself. The site is within the recommended conservation area and adjoins a grade II listed building (Bentham Youth Centre). Flood risk and heritage impact may be a concern, but the site is not suitable for allocation due to its small size.	Unsuitable for allocation
HB052 Land to north west of Bank Head Farm and south of Ghyllhead Farm, High Bentham 13.129ha	0	0	-	-	-	+	0	0	+	-	0	+	++	-	+	-	-	0	+	+	The local highway authority advises that an acceptable access can be provided on Robin Lane. The site is in FZ1, but parts are at risk from surface water flooding (30, 100 and 1000 year extents). The site is relatively large, on the edge of the settlement and is grade 3 agricultural land. It makes no contribution to the recommended conservation area. Development of the site would be likely to have a low impact on biodiversity value. Two public footpaths cross the site.	Continue to consider in comparison with other sites and with mitigation: 2,4,9
HB053 Land to south of Golf Course and east of Robin Lane, High Bentham 5.089ha	0	0	-	-	-	+	0		++	0	0	+	++	-	+	-	-	0	+	+	The site could be regarded as being located adjacent to the settlement, but the local highway authority advises that safe access is not possible, because the site is landlocked and does not adjoin a public highway. The site is in FZ1 with no risk of surface water flooding and a risk of groundwater emergence of 25-50%. The site is mostly grade 4 agricultural land and makes no contribution to the recommended conservation area. The detached nature of the site may be a concern, but the site is unsuitable for allocation due to inadequate access.	Unsuitable for allocation
HB054 Land adjacent to Ford House, Low Bentham Road, High Bentham 0.15ha	0	0	-	-	-	+	0	?	++	-	0	+	++	-	+	-	-	0	+	+	The site adjoins Low Bentham Road, but currently there are no comments from the local highway authority. The site makes no contribution to the recommended conservation area, but currently there are no comments from the county archaeological service. At 32 dwellings per hectare, the site is not quite big enough to accommodate at least five dwellings. The site is not suitable for allocation due to current uncertainty over access and archaeology and due to its small size. It is also likely that the site will form part of a Green Wedge designation to be included in the emerging local plan.	Unsuitable for allocation
LB007 Corner of Cross Lane and Burton Road, Low Bentham 0.56ha	0	0	-	-	-	+	0	-	++	-	0	-	++	-	+	-	-	0	+	+	The local highway authority advises that an acceptable access can be provided and the site is in FZ1 with no risk from surface water and 25-50% risk from groundwater. However, the site is within and makes a strong contribution to the recommended conservation area for Low Bentham and is therefore unsuitable for allocation due to heritage impact.	Unsuitable for allocation

	Sust	ainabi	ility A	pprais	al Ob	jectiv	es															
Site reference,	1	2	3	4	5	6	7	8	9	10	11	12	13	14	15	16	17	18	19	20	Summary of Issues and Recommendations	Mitigation and
name/address & area																						Recommendations
Bentham																						
LB008 East of Greenhead Farm, Cross Lane, Lower Bentham 0.185ha	0	0	-	-	-	+	0		++	-	0	-	++	-	+	-	-	0	+	+	The site is in FZ1 with no risk from surface water and 25-50% risk from groundwater. However, the local highway authority advises that the site is accessed via an unadopted route with no direct connection/frontage to a public highway and that visibility is poor. The site also adjoins and makes a strong contribution to the recommended conservation area for Low Bentham. Therefore, the site is not suitable for allocation due to inadequate access and heritage impact.	Unsuitable for allocation
LB009 South of Greenhead Farm, Cross Lane, Low Bentham 0.236ha	0	0	-	-	-	+	0		++	-	0	+	++	-	+	-	-	0	+	+	The site is in FZ1, with no risk from surface water and 25-50% risk from groundwater and is within the recommended conservation area. Whilst the site contains a pond, ecological data suggests that development would be likely to have a low impact on biodiversity value. The local highway authority advises that safe access is not possible, because the site is landlocked at present and highways are unadopted. Therefore, the site is not suitable for allocation due to inadequate access.	Unsuitable for allocation
LB010 West of Greenfoot Lane, Lower Bentham 0.367 ha.																					The site has planning permission for four dwellings (decision no. 08/2015/16248).	Allocation not necessary
LB011 Land at Greenhead, Cross Lane, Lower Bentham 0.1994ha.																					The site has planning permission for one dwelling (decision no. 08/2015/15552).	Allocation not necessary
LB012 Wenning View, Low Bentham Road, Low Bentham 0.566ha	0	0	0	0	0	+	0	0	++	-	+	+	++	0	+	0	0	0	+	+	The site is in FZ1 with no risk from surface water and less than 25% risk from groundwater. The local highway authority advises that access onto the B6480 is acceptable. The site is partly developed, partly classified as grade 3 for agriculture and located between existing ribbon development. The site makes no contribution to the recommended conservation area, but there is some archaeological interest. Development of the site would be likely to have a low impact on biodiversity value.	Continue to consider in comparison with other sites and with mitigation: 5b.
LB013 Low Bentham Primary School and associated land, Low Bentham 0.759ha	0	0	++	++	++	+	0		++	+	+	0	++	0	+	++	++	0	+	+	The school has been replaced and is now redundant. The site includes former school playing fields. The local highway authority advises that the site has no direct connection/frontage to a public highway. The site is in F21 with no risk from surface water. The risk from groundwater is less than 25% (east) and 25-50% (west). The site is within the recommended conservation area and makes a limited contribution. Whilst loss of playing fields and heritage impact may be a concern, the site is unsuitable for allocation due to inadequate access.	Unsuitable for allocation

	Sust	ainabi	ility A	pprais	al Ob	jective	es															
Site reference,	1	2	3	4	5	6	7	8	9	10	11	12	13	14	15	16	17	18	19	20	Summary of Issues and Recommendations	Mitigation and
name/address & area																						Recommendations
Bentham																						
LB014 East of Hillside Road, Low Bentham 1.1ha	0	0	-	-	-	+	0		++	-	0	-	++	-	+	-	-	0	+	+	The site is in FZ1, with no risk from surface water and less than 25% risk from groundwater. The local highway authority advises that the site has no direct connection/frontage to a public highway and that access from Yew Tree Drive is unacceptable. The site adjoins the recommended conservation area with the western part making a limited contribution and the eastern part making a strong contribution. The site is not suitable for allocation due to heritage impact and inadequate access.	Unsuitable for allocation
LB015 North of Harley Close, Low Bentham 0.547 ha	0	0	++	++	++	+	0	+	++	-	0	-	++	-	+	++	++	0	+	+	The site is in FZ1, with no risk from surface water and less than 25% risk from groundwater. The local highway authority advises that access from Harley Close is acceptable. The site adjoins the recommended conservation area, makes a strong contribution and forms a moderately significant view. The site has positive aspects, but heritage impact makes it unsuitable for allocation.	Unsuitable for allocation
LB016 Harley Bank, Off Main Street, Low Bentham 0.107ha																					The site has planning permission for one dwelling (decision no. 08/2013/13284; discharge of conditions 08/2014/14823).	Allocation not necessary
LB017 Land to the west of Greenfoot Lane, Low Bentham 0.085 ha	0	0	0	0	0	+	0		+	-	0	-	++	-	+	0	0	0	+	+	The site is less than 0.1 hectares in size and is not capable of accommodating at least 5 dwellings. The local highway authority advises that the site has no direct connection/frontage to a public highway. The site is in FZ1, but is also in an area at risk from surface water flooding and with a 25-50% risk of groundwater emergence. The site is within the recommended conservation area and makes a strong contribution. The site is not suitable for allocation due to its small size, inadequate access and heritage impact.	Unsuitable for allocation
LB018 Land between Low Bentham Road and railway line, Low Bentham 2.311 ha	0	0	-	-	-	+	0	-	+	-	0	+	++	-	+	-	-	0	+	+	The local highway authority advises that an acceptable access can be formed on the B6480. The site is in FZ1, but parts are at risk from surface water flooding. The risk from groundwater emergence is less than 25%. The site makes no contribution to the recommended conservation area, but there is some archaeological interest. It is a sizeable area of grade 3 agricultural land, at the edge of/entrance to the settlement, within views from the road and railway. Development of the site would be likely to have a low impact on biodiversity value.	Continue to consider in comparison with other sites and with mitigation: 2,5b,9.
LB019 Land to south west of Crow Trees, Low Bentham, 0.028 ha	0	0	++	++	++	+	0		++	+	+	+	++	0	+	++	++	0	+	+	The site is less than 0.1 hectares in size and is not capable of accommodating at least 5 dwellings. The local highway authority advises that site does not include a sufficient frontage to enable an acceptable access to be formed onto the public highway. The site is in FZ1, with no risk from surface water and 25-50% risk from groundwater. The site is within the recommended conservation area. The site is not suitable for allocation due to its small size and inadequate access.	Unsuitable for allocation

	Sust	ainabi	lity Ap	prais	al Ob	jective	es															
Site reference,	1	2	3	4	5	6	7	8	9	10	11	12	13	14	15	16	17	18	19	20	Summary of Issues and Recommendations	Mitigation and
name/address & area																						Recommendations
Bentham																						
LB020 Former Sedbergh Junior School, Low Bentham 4.93ha.	0	0				0	0	-	-	+	+	?	++	-	+			0	+	+	The site is not within, adjoining or adjacent to the settlement (it is part of a distinct enclave located to the southwest). It includes playing fields and land within FZ1, 2, 3a and 3b. The local highway authority advises that an acceptable access can be formed on the B6480. The site is within and adjoining the recommended conservation, makes a strong contribution and contains key listed buildings, but disruptive C20 buildings may offer an opportunity for improvement. Whilst there are potential heritage benefits, the site is not suitable for allocation due to its isolated location, loss of playing fields and flood risk.	Unsuitable for allocation
LB021 Land between Hillside Road and Ellergill, Low Bentham 0.494ha.	0	0	+	+	+	+	0		++	-	0	-	++	-	+	+	+	0	+	+	The local highway authority advises that the site has no direct connection/frontage to a public highway (owner proposes connection to Hillside Rd). The site is in FZ1 with no risk from surface water and less than 25% risk from groundwater. The site is within the recommended conservation area, makes a strong contribution and adjoins the grounds of a grade Il listed building. The site is unsuitable for allocation due to inadequacey or uncertainty of access and heritage impact.	Unsuitable for allocation
LB022 Town Head Farm, Burton Road, Low Bentham 0.142ha																					The site has planning permission for four dwellings (decision no. 08/2014/14386; discharge of conditions 08/2015/16291, 08/2016/16576).	Allocation not necessary
LB023 Sandy Hill, Low Bentham 2.191 ha	0	0	-	-	-	+	0	-	+	-	0	+	++	-	+	-	-	0	+	+	The site could be regarded as being located adjacent to the settlement. The local highway authority advises that access is acceptable. The site is in FZ1, with parts at risk from surface water and a less than 25% risk from groundwater. The site makes no contribution to the recommended conservation area, but there is some archaeological interest. It is a sizeable area of grade 3 agricultural land, with some brownfield land, at the edge of/entrance to the settlement, within views from the road and railway. Development of the site would be likely to have a low impact on biodiversity value.	Continue to consider in comparison with other sites and with mitigation: 2,5b,9.
LB024 Recreation ground adjacent to Burton Road, Low Bentham 0.195ha.																					The site has planning permission for two dwellings (decision no. 08/2016/16604).	Allocation not necessary
LB025 Low Bentham Primary School and land to the north, Low Bentham 0.208ha	0	0	++	++	++	+	0		++	+	+	0	++	0	+	++	++	0	+	+	The local highway authority advises that the site has no direct connection/frontage to a public highway. The site is in FZ1, with no risk from surface water and 25-50% risk from groundwater. The site is within the recommended conservation area with open space to the north making a limited contribution. Any demolition may have negative impact on heritage. Whilst uncertainty about heritage impact may be a concern, the site is unsuitable for allocation due to inadequate access.	Unsuitable for allocation

	Sust	ainab	ility A	pprais	sal Ob	jectiv	es															
Site reference,	1	2	3	4	5	6	7	8	9	10	11	12	13	14	15	16	17	18	19	20	Summary of Issues and Recommendations	Mitigation and Recommendations
Bradley																						
BR001: Heath Lea and land to rear, Skipton Road, Bradley 0.517 ha																					Planning permission for 4 houses, granted January 2016 (11/2015/16057).	
BR002: Holly Tree House and land to the rear; 0.495 ha.	0	0	+	+	+	+	+		++	0	0	+	+	+	+	0	+	0	+	-	Level 2: This site is located within the built up settlement of Bradley on a mix of brownfield/greenfield land. and is located wholly within Flood Zone 1 and has no concerns with surface water flooding. The site has no direct connection/frontage to a highway maintainable at the public expense (Highways Comments). The site provides no contribution towards the character and appearance of the area.	
BR003: Land south of Mill Lane, adjacent to Middle Beck; 0.251 ha.																					Level 1: The site does not contain at least 0.1 hectares of land that is at the lowest risk of flooding (flood zone 1).	
BR004 ; East of Skipton Road adjacent to Middle Beck; 1.973ha.	0	0	+	+	+	+	+		0	-	-	-	0	+	+	-	+	0	+	-	Level 2: This site is located within the built up settlement of Bradley on greenfield land. Access difficulties due to visibilty to the right, from the access point, being restricted by the existing building and an access to NYCC standards can not be formed (Highways Comments). The majority of the site is located within Flood Zone 1, however to the north west of the site there is some Flood Zone 2 and 3 areas. The north of the site provides a strong contribution to the character and appearance of the area, to the south it provides some contribution.	
BR005 ; South of Lidget Road; 0.63 ha.	0	0	+	+	+	+	+	+	++	-	0	-	0	+	+	+	+	0	+	-	Level 3: Access is acceptable onto Lidget Road, however minor works may be required to extend existing footway/street lighting to serve the site The site does provide a strong contribution to the conservation area, however it is not located within close proximity to any listed buildings. Bradley Neighbourhood Plan does identify the site as open green space. The site is wholly within Flood Zone 1 and has no surface water flooding concerns. The site is located within the built settlement on a greenfield site.	5a, 5b, 6, 7, 9
BR006: Land of West Ings Lane; 0.832 ha																					Level 1: The site does not contain at least 0.1 hectares of land that is at the lowest risk of flooding (flood zone 1).	

	Sust	ainabi	ility A	pprais	al Ob	jectiv	es															
Site reference,	1	2	3	4	5	6	7	8	9	10	11	12	13	14	15	16	17	18	19	20	Summary of Issues and Recommendations	Mitigation and Recommendations
Bradley																						
BR007: South west of Matthew Lane; 1.147 ha.	0	0	-	-	-	+	0		+	,	,	-	0	-	+	-	1	0	+	-	Level 2: Do not include in pool of sites due to the site having unacceptable access, a site requires a 60m x 2 visibility in both directions. Currently this site only has 80m of frontage available. The site provides a strong contribution to the character and appearance of the area. Parts of the north and west of the site are within Flood zone 1 and 3a, there are also some surface water problems to the west of the site. The site is located on the edge of the built settlement and is greenfield land.	
BR008: Land at College Farm; 0.617 ha.	0	0	+	+	+	+	+		++	0	0	1	0	+	+	0	+	0	+	-	Level 2: The site is located within the built settlement of Bradley and is brownfield land. Do not include in pool of sites due to the site having no direct connection/frontage to a highway maintainable at public expense (Highways Comments). The site does not provide a strong contribution to the character and appearance of the area but it is located next to a listed building. The site is wholly within Flood Zone 1 and has no surface water problems.	
BR011: Land to east of College Road; 0.663 ha.	0	0	+	+	+	+	+		++	1	1	1	0	1	+	-	+	0	+	-	Level 2: The site is located within the built settlement on greenfield land. West side of the site insufficient frontage, and the north side has no link to public highway. The site provides a strong contribution to the character and appearance of the area. The site is wholly within Flood Zone 1 and has no surface water flooding.	
BR012: Land to west of Aire Valley Drive; 3.954 ha.	0	0	+	+	+	+	0	+	+	1	1	-	0	-	+	-	+	0	+	-	Level 2: A safe access could be formed onto Skipton Road. Small areas of Flood Zones 2 and 3a in this large site. The outer section of the site has a strong contribution to the character and appearance of the area. The rest of the site has some or no/negligable contribution to the character and appearance of the area. The site is located on the edge of the settlement and is greenfield land.	
BR013: Land south west of Crag Lane; 0.452 ha.	0	0	+	+	+	+	0	0	++	,	-	-	0	-	+	-	+	0	+	-	Level 3: Minor works would need to be completed in order for the access to be safe. The site provides a strong contribution to the character and appearance of the area. The site is wholly within Flood Zone 1 and has no surface water flooding concerns. The site is located on the edge of the settlement on greenfield land.	5a, 5b, 7, 9
BR014: Land south of Silsden Road; 0.181 ha.	0	0	+	+	+	+	+		++	1	1	-	0	-	+	-	+	0	+	-	Level 2: To the north side of the site there is insufficient frontage; to the west side there is no link to a public highway. The site provides a strong contribution to the character and appearance of the area. The site is located wholly within Flood Zone 1 and has no concerns in regards to surface water flooding. The site is located on the edge of the settlement on greenfield land.	
BR015: Land off Westview Close; 0.067 ha.																					Level 1: The site is under 0.1 hectares in size and is not capable of accommodating at least 5 dwellings.	

	Sust	ainab	ility A	pprais	al Ob	jectiv	es																
Site reference,	1	2	3	4	5	6	7	8	9	10	11	12	13	14	15	16	17	18	19) 2	20	Summary of Issues and	Mitigation and
name/address & area																						Recommendations	Recommendations
Bradley																							
BR016: Land to the west of Gilders and Langholme, Skipton Road; 1.28ha.	0	0	+	+	+	+	0	+	++	0	0	0	+	,	+	0	+	+	+		1	Level 3: Sufficent frontage is available on site to allow for a safe access. The site is entirely within Flood Zone 1. To ensure the sustainability of the site in terms of connectivity to the village, it is recommended that the southern section of the site is developed only. The site provides a strong contribution to the character and appearance of the area, to the south east of the site it provides some or no/negligable contribution to the character and appearance of the area. The site is located on the edge of the settlement and is greenfield land.	5a, 5b, 7, & 9

	Sust	ainab	ility A	pprais	al Ob	jectiv	es														
Site reference, name/address & area Burton in Lonsdale	1	2	3	4	5	6	7	8	9	10	11	12	13	14	15	16	17	18	19	20	Summary of Issues and Mitigation and Recommendations Recommendation
BU001 West of Ireby Road, Burton in Lonsdale 2.207ha.	0	0	+	+	+	+	0		++	-	-	0	0	-	+	-	+	0	+	-	Level 2: Do not include in the pool of sites as there is unacceptable visibility and no footway links into the village. The site is on the edge of the settlement and is a greenfield site. The site is wholly within Flood Zone 1, there are no concerns regarding surface water flooding. This site has no or a negligable contribution to the character and appearance of the area.
BU006 Land to East of Blind Lane, west of Ireby Road, Burton in Lonsdale 2.19ha.	0	0	+	+	+	+	+		++	-	-	0	0	-	+	+	+	+	+	-	Level 2: The access road serving the site is unsuitable for a development of this scale (NYCC Highways). The site is located on the edge of the settlement on a greenfield site. The site is wholly within Flood Zone 1 and has no concerns on site regarding surface water flooding. The site plays no contribution to the character or appearance of the area.
BU008 Land between Ireby Road and Mill Wood, Burton in Lonsdale 1.805ha.	0	0	+	+	-	+	0		+	-	-	-	-	-	+	-	+	0	+	-	Level 2: Do not include in pool of sites. The access road serving the site is unsuitable for serving a development of this scale (NYCC Highways). The site is located on the edge of the settlement and is a greenfield site. To the east of the site there is a strip of Flood Zone 3a running throughout it, this is also the case with surface water flooding. The site has no contribution to the character and appearance of the area.
BU009 Land to the east of Burton Hill, Burton in Lonsdale 2.877ha.																					Level 1: Do not include in pool of sites. The site is not located within, adjoining or adjacent to a principal town, key service centre, local service centre or service village identified in the local plan settlement hierarchy.
BU011 Land at end of Manor Close, Burton in Lonsdale 0.037ha.																					Level 1: Do not include in pool of sites. The site is not at least 0.1 hectares in size and is incapable of accommodating at least 5 dwellings.

	Sust	ainab	ility A	pprais	al Ob	jectiv	es															
Site reference, name/address & area Burton in Lonsdale	1	2	3	4	5	6	7	8	9	10	11	12	13	14	15	16	17	18	19	20	Summary of Issues and Recommendations	Mitigation and Recommendations
BU012 Richard Thornton's CE Primary School, Burton in Lonsdale 0.74ha.	0	0	+	+	+	+	0	0	**	0	+	0	0	0	+	+	+	+	+	-	Level 3: The site is located on the edge of the settlement, but it is a brownfield site which has good links to the centre of Burton in Lonsdale. Access is acceptable from southern frontage but the access road would need widening within site. Acceptable from south east corner but roadside wall will require setting back and may be listed. This site is wholly within Flood Zone 1 and has no concerns regarding surface water flooding. The site plays no contribution to the character and appearance of the area within the CA appraisals, however there is a Grade II Listed Building on site. The Heritage Impact Assessments undertaken in October 2016 identify that the school is a heritage asset of High Heritage Significance and the site is within the Burton in Lonsdale Conservation Area, this has a Medium Heritage Significance. Land to the west of the Conservation Area and surrounding the school do not make a significant contribution to the setting or character of the Conservation Area. However, the open fields in the foreground do provide an important rural setting to the historic core and provide highly significant dynamic views. Any development of this site must retain and restore the original building and its formal setting. The school itself has potential for conversion to residential use in a way which would have a Large Beneficial Impact on the heritage asset by ensuring its conservation, long-term usage and maintenance. Any development in front (to the N, E and S) of the buildings would have Large Adverse Impact on views of the school building. The open land at the rear (W) has a low historical and visual relationship with the school and only makes a Low Contribution to its setting.	5a, 5b, 7, 9
BU013 Land to the east of Brooklands, Burton in Lonsdale 1.987 ha.	0	0	+	+	+	+	0	1	+	-	-	0	0	0	+	1	+	0	+	-	Level 3: Access can be gained from Brookland, however, highways have stated that this access would only be suitable for up to a maximum of 5 dwellings. The site is located on the edge of the settlement on a greenfield site. To the edge of the site to the east is a strip of surface water flooding. This is also the case with Flood Zone 3a, to the south of the site there is also some Flood Zone 2 areas. The site plays a strong contribution to the character and appearance of the area.	2, 5a, 5b, 7, 9

	Susta	ainabi	lity A _l	pprais	al Ob	jective	es															
Site reference,	1	2	3	4	5	6	7	8	9	10	11	12	13	14	15	16	17	18	19	20	Summary of Issues and N	Mitigation and
name/address & area																					Recommendations Rec	commendations
Carleton																						
CA001 Grange Garth, Heslaker Lane, Carleton- in-Craven 0.323ha	0	0	+	+	+	+	+		+	-	+	+	0	0	+	-	+	0	+	-	Level 2: Do not include in pool of sites. Site does not include a sufficient frontage to enable an access to NYCC standard to be formed. (Highways Comments). The site is located on the edge of the settlement on a mix of brownfield/greenfield land. The site is wholly within Flood Zone 1.	
CA003 Land west of Westwood, Carleton-in-Craven 0.226ha.	0	0	+	+	+	+	+		+	0	-	-	0	+	+	-	+	0	+	-	Level 2: Do not include in pool of sites. The site does not include a sufficient frontage to enable an access of acceptable standards to be formed on to the public highway (Highways Comments). It could not be developed without removal of a large number of trees protected by a TPO and provides a strong contribution to the character and appearance of the area. The site is located in the built up settlement on greenfield land. The site is wholly within Flood Zone 1 with potential for surface water flooding to the north.	
CA004 Land west of Park Lane, Carelton-in- Craven 0.381ha.	0	0	+	+	+	+	+		+	0	+	+	0	0	+	-	+	0	+	-	Level 2: Do not include in pool of sites. The site does not include a sufficient frontage to enable an access of acceptable standards to be formed on to the public highway (Highways Comments). The site is within the built up area of Carleton on a brownfield site. The site is wholly within Flood Zone 1.	
CA005 Land at former Rectory, Carelton-in- Craven 0.536ha																					Planning Permission approved (17/2012/12473) for the conversion Of Rectory To Two Dwellings, Construction Of Two New Dwellings & Construction Of New Driveway.	
CA006 Land East of Heslaker Lane, Carelton- in-Craven 5.99ha	0	0	+	+	+	+	+	+	0	0	-	-	0	-	+	-	+	0	+	-	Level 3: Include of pool of sites. Development will need to be determined by a traffic assessment, an access to NYCC standards could be gained from Heslaker Lane/Beckside. Development should be concentrated in the field between Aire View Terrace and Leys Close (0.5ha) to protect the setting of the conservation area, Church and the archeology of the village. A strip of flood zone 2 and 3a runs through the middle of the site, with the northern boundary being located within flood zone 2, 3a and 3b. Development should be placed away from these pieces of land. The site provides a strong contribution to the character and appearance of the Conservation Area. The site is located on the edge of the settlement and is a greenfield site.	2, 5a, 5b, 7, 9
CA008 Field between St Mary's Green and St Mary's church, Carelton- in-Craven 3.364ha.	0	0	+	+	+	+	+		+	0	-		0	-	+	-	+	0	+	-	Level 2: Do not include in pool of sites; the site has no direct connection/frontage to a highway maintainable at the public expense (Highways Comments). The site also plays a strong contribution to the Conservation Area and is located in close proximity to the Listed Building Church of St Mary. The site is wholly within Flood Zone 1 with some surface water flooding to the north east.	

	Sust	ainabi	lity A	pprais	al Ob	jective	es															
Site reference,	1	2	3	4	5	6	7	8	9	10	11	12	13	14	15	16	17	18	19	20	Summary of Issues and	Mitigation and
name/address & area																					Recommendations	Recommendations
Carleton																						
CA009 Land to the west of The Wend, Carelton-in-Craven 0.809ha.	0	0	+	+	+	+	+		+	0	-	-	0	0	+	-	+	0	+	-	Level 2: Do not include in pool of sites. The site has no direct connection /frontage to a highway maintainable at the public expense (Highways Comments). The site provides a strong contribution to the character and setting of the Conservation Area. The site is located within the built settlement and is greenfield land. The site is wholly within Flood Zone 1.	
CA012 Grundy Farm, east of Park Lane Terrace, Carelton-in- Craven 1.106 ha.	0	0	+	+	+	+	+		+	0	+		0	-	+	0	+	0	+	-	Level 2: Do not include in pool of sites. The site does not include a sufficient frontage to enable an access of acceptable standards to be formed on to the public highway (Highways Comments). Planning Permission approved (17/2009/9980) for the northern portion of the site for the conversion of the barn to 2 No. residential units and construction of 3 No. new dwellings along with associated parking. The east of the site provides a strong contribution to the character and setting of the Conservation Area, the west of the site provides some contribution. The site is on the edge of the settlement on greenfield land. The site is wholly within Flood Zone 1.	
CA013 Land south of West Road, Carelton-in- Craven 0.574ha.	0	0	+	+	+	+	+		+	0	-	-	0	-	+	-	+	0	+	-	Level 2: Do not include in pool of sites. Site does not include a sufficient frontage to enable an access to NYCC standard to be formed (Highways Comments). The site is wholly within Flood Zone 1 with some surface water flooding to the south. The site is located on the edge of the settlement on greenfield land. The site plays a strong contribution to the character and appearance of the Conservation Area.	
CA014 North of Dale Crescent, west of Beckside Farm, Carelton- in-Craven 0.918ha.	- 0	0	+	+	+	+	+	0	+	0	-	-	0	-	+	-	+	0	+	-	Level 3: Include in pool of sites. Site can be accessed from Park Lane, narrow adjacent to the site frontage, the width of the carriageway would need to be increased. The site is wholly within Flood Zone 1. The site is located on the edge of the settlement on greenfield land. The site plays a strong contribution to the character and appearance of the Conservation Area.	5a ,5b, 7,9
CA015 Carla Beck Farm Carleton in Craven 0.979 ha																					Planning Permission approved (17/2016/16571) for residential development on site. Outline application proposes 24 dwellings to be built. This site is not to be taken forward for housing allocation.	

	Sust	ainabi	lity Ap	prais	al Ob	jectiv	es															
Site reference,	1	2	3	4	5	6	7	8	9	10	11	12	13	14	15	16	17	18	19	20	Summary of Issues and	Mitigation and
name/address & area																					Recommendations	Recommendations
Carleton																						
CA016 Land to the East of The Old Byre, Carla Beck Lane, Carelton-in-Craven 0.673ha.		0	+	+	+	+	+	0	+	-	-	0	+	+	+	+	-	0	+		Level 3: Include in pool of sites. Part of the site has planning permission for residential development (17/2015/16195). The 0.3176 ha remaining is included in the pool of potential sites Access is acceptable but access will need careful siting to achieve maximum visibility in both directions. The site has no impact on the character and setting of the Conservation Area. The site is wholly within Flood Zone 1. The site is on the edge of the settlement on greenfield land.	5a, 5b, 7, 9

	Sust	ainab	ility A	pprais	sal Ob	jectiv	es															
Site reference,	1	2	3	4	5	6	7	8	9	10	11	12	13	14	15	16	17	18	19	20	Summary of Issues and	Mitigation and
name/address & area																					Recommendations	Recommendations
Cononley																						
CN002 Land to the south of Netherghyll Lane 1.155ha	0	0	+	+	+	+	0		-	0	-	-	0	-	+	+	+	0	+	-	Level 2: Do not include in pool of sites, access of acceptable standards is not achievable. Site is greenfield on the edge of the settlement. North of the site is within flood zone 3a and within an area at high risk of surface water flooding. 2016 CA Assessment identifies this area containing open space that makes a strong contribution to the character and appearance of the Conservation Area and has general views. Site is within a minerals safeguarded area.	
CN004 Land off Crosshills Road, Cononley 00.47ha.	0	0	+	+	+	+	0		+	0	-	-	0	-	+	+	+	0	+	+	Level 2: Do not include in pool of sites, access of acceptable standards is not achievable. Site is greenfield on the edge of the settlement. Site is within flood zone 1, adjacent to flood zone 2 & 3a and adjacent to area at high risk of surface water flooding. 2016 CA Assessment identifies this area containing open space that makes a strong contribution to the character and appearance of the Conservation Area, it also has views towards a feature.	
CN005 East of Meadow Close and at Moorfoot Lane, Cononley 1.332ha.																					Planning Permission approved (21/2014/14241): Fifteen dwellings and new access approved June 2014. 21/2015/15985: Outline application for construction of 4no houses and garages off Meadow Lane/Moorfoot Lane approved December 2015.	
CN006 Station Works, north of Cononley Lane, Cononley 2.168ha.	-	-	+	+	+	+	0	+	0	0	+	-	0	-	+	+	+	+	+	+	Level 3: Access to the site is deemed to be acceptable subject to some improvements. A small portion of the site to the east is located within Flood Zones 3a and 3b. Surface water flooding is found within the centre of the site but this is only slight. This site has a strong contribution towards the character and appearance of the area. Within the Heritage Impact Assessment 2016 it is identified that the conversion of the historic mill buildings, the demolition of the buildings of neutral or negative heritage interest and the redevelopment of the site has the potential to deliver Large Beneficial Impacts on the setting of the Conservation Area. Within the Employment Land Review it is recommended that the site is allocated for mixed use opportunity, therefore although there will be some loss of employment space some will be retained through a mixed use development. The site is located on the opposite side of the railway lines and is a brownfield site.	1b, 2, 5a, 5b, 6, 7, 8 & 9
CN007 Land south east of Shady Lane, Cononley 1.051 ha.	0	0	+	+	+	+	0		+	0	-	-	0	-	+	+	+	0	+	-	Level 2: Do not include in pool of sites, access of acceptable standards is not achievable. Site is greenfield on the edge of the settlement. Site is within flood zone 1 and adjacent to area at risk of surface water flooding. 2016 CA Assessment identifies this area containing open space that makes some contribution to the character and appearance of the Conservation Area. Site is within a minerals safeguarded area.	

	Sust	tainab	ility A	pprais	sal Ob	ojectiv	es															
Site reference,	1	2	3	4	5	6	7	8	9	10	11	12	13	14	15	16	17	18	19	20	Summary of Issues and	Mitigation and
name/address & area																					Recommendations	Recommendations
Cononley																						
CN008 Land at High Woodside, Woodside Lane, Cononley 0.671 ha.																					Level 1: The site is not located within, adjoining or adjacent to a principal town, key service centre, local service centre or service village identified in the local plan settlement hierarchy.	
CN009 Land south east of Crag View, Cononley 0.741 ha.	0	0	+	-	-	+	0	+	++	0	-	-	0	-	+	-	-	0	+	+	Level 3: Site is detached form the built up area with no current footpath links to the village centre. Site is within flood zone 1. NYCC Highways would require the extension of the existing foot / street lighting system for the settlement to serve this development, therefore an opportunity exists to improve connectivity. However, as the site is on the detached from the built up area there will still be a need to travel. 2016 CA Assessment identifies this area containing open space that makes a strong contribution to the character and appearance of the Conservation Area. The site also has dynamic views.	5a, 5b,7,9
CN010 Land at Netherghyll Lane, Cononley 0.774 ha																					Level 1: The site is not located within, adjoining or adjacent to a principal town, key service centre, local service centre or service village identified in the local plan settlement hierarchy.	
CN011 Land to west of Skipton Road, Cononley 0.198 ha.	0	0	+	+	+	+	0	+	++	0	-	-	0	-	+	+	+	0	+		Level 3: Site is greenfield on the edge of the settlement. Site is within flood zone 1 and not adjacent or within an area at risk from surface water flooding. 2016 CA Assessment identifies this area containing open space that makes a strong contribution to the character and appearance of the Conservation Area. Site is within a minerals safeguarded area. Access is acceptable onto Skipton Road towards the northern side of the site, minor works may be required to extend existing footway/ street lighting to serve the site.	5a,5b, 7,9
CN012 Land to the west of Cedarville, Netherghyll Lane 0.111ha	0	0	+	+	+	+	0	+	-	0	-	-	0	-	+	+	+	0	+	-	Level 2. Site is greenfield on the edge of the settlement. Part of site is within flood zone 3a and within an area at high risk from surface water flooding. 2016 CA Assessment identifies this area containing open space that makes a strong contribution to the character and appearance of the Conservation Area and has dynamic views. NYCC Highways would require the extension of the existing foot / street lighting system for the settlement to serve this development, therefore an opportunity exists to improve connectivity. Site is within a minerals safeguarded area.	
CN014 Garage site off Meadow Croft, Cononley 0.121ha																					Planning Permission approved (21/2014 14335): Four 2 bed dwellings approved March 2014.	

	Sust	ainabi	lity A	pprais	sal Ob	jectiv	es																
Site reference,	1	2	3	4	5	6	7	8	9	10	11	12	13	14	15	16	17	18	3	19	20	Summary of Issues and	Mitigation and
name/address & area																						Recommendations	Recommendations
Cononley																							
CN015 St John's Methodist Church, Main Street 0.111ha																						Planning Permission approved (21/2010/10484): Demolition of building and construction of 6 dwellings permitted October 2010. (21/2013/13321): Demolition of building and construction of 4 dwellings approved April 2013.	
CN016 Land at Beech Mount Drive, Off Main Street, Cononley 0.078 ha																						Level 1: site is below the site size threshold of 0.1.	
CN019 Land at junction of Cross Hills Road and railway, Cononley 0.725 ha	0	0	+	-	-	+	0	+	-	0	-	-	0	-	+	-	-	-	0	+	+	Level 3: Site is detached from the built up area with no current footpath links to the village centre. Site is greenfield on the edge of the settlement. Part of site is within flood zone 3a and within an area at risk from surface water flooding. NYCC Highways would require the extension of the existing foot / street lighting system for the settlement to serve this development, therefore an opportunity exists to improve connectivity. Acceptable access can be achieved to the site, although there still will be a need to travel due to the site being on the edge of the settlement. 2016 CA Assessment identifies this area containing open space that makes a strong contribution to the character and appearance of the Conservation Area, the site also has dynamic views.	

	Sust	ainab	ility A	ppra	aisal	Obje	ective	s																
Site reference,	1	2	3	4	5	,	6	7	8	9	10	11	12	13	14	15	16	17	18	19	1	20	Summary of Issues and	Mitigation and
name/address & area																							Recommendations	Recommendations
Cowling																								
CW001 Off Wainmans Close, rear of Bannister Walk, Cowling 3.155ha	0	0	+	+	+	+	+	0	+	++	++	-	-	0	-	+	-	+	0	+	+	+	Level 3: Access is acceptable off existing lane to the south (Bannister Walk), it is also available to the north east. It could be promoted that 5 or less dwellings are built to the north east as these would not need an adopted highway. Most of the site is located within an area that plays a strong contribution towards the character and appearance of the area. To the north east the site plays no contribution. The site also has dynamic views running through it. The site sits wholly within Flood Zone 1. The site is located on the edge of the settlement on greenfield land.	
CW003 East of Dick Lane, Cowling 0.354ha	0	0	0	С	0	0	0	0	0	++	++	-	0	0	-	+	-	+	0	+	÷	+	Level 3: Include in pool of sites. Application permitted for three bungalows with garages on northern part of the site permitted July (201522/2015/15767). This will leave 0.1574ha left for development. Minor works may be required to extend existing footway/street lighting to serve the site. An access to NYCC standards could be formed onto Pick Lane. This site plays no or has no negligable contribution to the character and appearance of the area. The site sits wholly within Flood Zone 1. The site is located on the edge of the settlement on greenfield land.	
CW004 South of Colne Road, east of Welbeck House, Cowling 2.934ha.	0	0	+	+	+	+	+	+	0	++	++	-	-	0	-	+	-	+	0	+	+	+	Level 3: Include in pool of sites for residential use. Development should be restricted to the eastern half of the site to reduce the impact on the character/appearance of the conservation area as the site to the north, south and west is identified as playing a strong contribution towards the character and appearance of the area. Minor works may be required to extend existing footway/street lighting to serve the site. Access to NYCC standards could be formed onto Keighly Road. The site sits wholly within Flood Zone 1. The site is located on the within the settlement on greenfield land.	5a, 5b, 6, 7, 9
CW005 Former sewerage works and adjoining land at Woodside Farm, Cowling 1.535ha.	-	-	+	+	+	+	+	0	0	++	++	+	-	0	+	+	0	+	0	+	+	+	Level 3: This would need careful siting for the access to get 60m visibility. Development should be focused on the north eastern part of the site as the rest of the site plays a strong contribution to the character and appearance of the area. The site sits wholly within Flood Zone 1. The site is located within the built settlement and is a mix of greenfield and brownfield land.	5a, 5b, 6, 7, 9
CW006 Between Collinge Road and Cow Lane, Cowling 0.375 ha.	0	0	+	+	+	+	+	0	0	++	++	-	+	0	+	+	-	+	0	+	+	+	Level 3: Include in pool of sites for residential use. In regards to access this site cannot be viewed in isolation. A comprehensive development brief for the area needs to be produced. This will enable cumulative impacts to be considered and for arrangements to secure funding for strategic infrastructure improvements to be developed. Access would be acceptable on to Cow Lane. This site has no contribution to the character and appearance of the area. The site sits wholly within Flood Zone 1. The site is located within the built up settlement on greenfield land.	6, 7, 9

	Sust	ainab	ility A	pprais	sal Ol	bjectiv	ves																
Site reference, name/address & area Cowling	1	2	3	4	5	6	7	8	9	10	11	12	13	14	15	16	17	18	19	2	20	Summary of Issues and Recommendations	Mitigation and Recommendations
CW007 Land to the south east of Hartley Place, Cowling 0.91ha	0	0	+	+	+	+	+		++	++	-	-	0	-	+	-	+	0	+		+	Level 2: Do not include in the pool of housing sites due to the site not including a sufficient frontage to enable an access of acceptable standards to be formed onto the public highway (Highways Comments). The whole of the site provides a strong contribution towards the character and appearance of the area. The site sits wholly within Flood Zone 1. The site is located on the edge of the settlement and is greenfield land.	
CW008 West of Fold Lane, east of Carr Mill, Cowling 1.01ha.	0	0	+	+	+	+	0	0	++	++		0	0		+	-	+	0	+			Level 3: Include in pool of sites for residential use. Works will be required to improve the existing major road and extend existing footway/street lighting to serve the site. Access to NYCC standards could be formed onto Fold Lane. The site sits wholly within Flood Zone 1. The site provides some contribution to the character and appearance of the area. The site is located within the built settlement on greenfield land.	5a, 5b, 6, 7, 9
CW010 Land off Old Lane, south of Acre Meadow, Cowling 0.518ha.																						Construction of three houses and extension to form turning head (resubmission of application 22/2014/15193) (22/2015/16431). Permitted February 2016.	
CW011 South of Acre Meadow and Laycock Fields, Cowling 0.319ha.	0	0	+	+	+	+	0	+	++	++	-	+	0	0	+	-	+	+	+		-	Level 3: Include in pool for residential development. Works will be required to improve the existing major road and extend existing footway/street lighting to serve the site. An access to NYCC standards could be formed onto Laycock Fields. The site sits wholly within Flood Zone 1. The site has no/negligable impact on the setting and character of the Conservation Area. The site is within the built up settement on greenfield land.	6, 7, 9
CW016 Land to the rear of Manor Holme Farm, Cowling 0.742h.																						Level 1: Do not include in the pool of sites for housing; the site is not located within, adjoining or adjacent to a principal town, key service centre, local service centre or service village identified in the local plan settlement hierarchy.	
CW017 Land to the south of Carr Mill, Cowling 1.195ha	0	0	+	+	0	+	0	-	++	++		-	0	0	+	-	+	0	+		-	Level 2: Do not include in the pool of housing sites due to the site having no direct connection/frontage to a highway maintainable at the public expense (Highways Comments). The site sits wholly within Flood Zone 1. The site provides no/negligable contribution to the character and setting of the Conservation Area. The site is within the built settlement and is a greenfield piece of land.	

	Susta	ainab	ility A	pprais	sal Ob	jectiv	es																
Site reference,	1	2	3	4	5	6	7	8	9	10	11	12	13	14	15	16	17	18	19	2	20	Summary of Issues and	Mitigation and
name/address & area																				Ť		Recommendations	Recommendations
Cowling																							
CW018 Land to the west of Black Bull Hotel, Cowling 0.585ha	0	0	+	+	0	+	0		++	++	-	-	0	0	+	-	+	0	+		-	Level 2: Do not include in the pool of housing sites due to the site not having a sufficient frontage to enable an access of acceptable standards to be formed onto the public highway (Highways Comments). Planning permission (22/2016/17201) has been approved to the western portion of the site for construction of a split level dwelling with associated off street parking (re-submission of refused application 22/2016/16753). The site sits wholly within Flood Zone 1. The site provides a strong contribution to the character and appearance of the Conservation Area. The site is located on the edge of the settlement and is a greenfield site.	
CW019 Land to the west of Carr Head Hall, Cowling 0.245ha.																						Level 1: Do not include in the pool of sites for housing; the site is not located within, adjoining or adjacent to a principal town, key service centre, local service centre or service village identified in the local plan settlement hierarchy.	2
CW020 Fields north of Crag Side Farm, east of Dick Lane, Cowling 3.975ha.																						Level 1: Do not include in the pool of sites for housing; the site is not located within, adjoining or adjacent to a principal town, key service centre, local service centre or service village identified in the local plan settlement hierarchy.	:
CW023 Land adjacent to 9 The Old Sawmill, Cowling 0.052ha																						Level 1: Do not include in the pool of sites for housing; the site is less than 0.1 hectares in size and is incapable of accommodating a least 5 dwellings.	
CW024 Land at Manor Park, Cowling 0.042ha																						Level 1: Do not include in the pool of sites for housing; the site is less than 0.1 hectares in size and is incapable of accommodating a least 5 dwellings.	t
CW025 Langdale Nursing Home, 233 Keighley Road, Cowling 0.139																						Planning permission granted for demolition of all existing buildings and construction of 4 houses and garage (22/2015/16444). Permitted February 2016.	
CW026 Former Village Hall, Park Road, Cowling 0.02ha																						Level 1: Do not include in pool of sites; the site is less than 0.1 hectares in size and is incapable of accommodating at least 5 dwellings.	

	Sust	ainabi	ility A	pprais	al Ob	jective	es																
Site reference,	1	2	3	4	5	6	7	8	9	10	11	12	13	14	15	16	1	17	18	19	20	Summary of Issues and	Mitigation and
name/address & area																						Recommendations	Recommendations
Cowling																							
CW027 Land East of Dick Lane, adjoining Braemar, Cowling 0.449	0	0	+	0	0	+	0		++	++	-	-	0	-	+	-		+	0	+	+	Level 2: Unacceptable as there is no visibility northerly. This site has no or no negligable contribution towards the character and appearance of the area. The site sits wholly within Flood Zone 1. The site is located within the built up settlement and is greenfield land.	

	Sust	tainab	ility A	pprai	sal Ol	ojectiv	es														
Site reference, name/address & area	1	2	3	4	5	6	7	8	9	10	11	12	13	14	15	16	17	18	19	20	Summary of Issues and Mitigation and Recommendations Recommendations
Cross Hills & Glusburn																					
SC003 Depot west of Station House, off Skipton Road, Cross Hills 0.159ha	-	-	+	+	+	+	+		++	0	++	0	0	0	+	+	+	0	+		Level 2: Do not include in the pool of sites as the site is landlocked as it has no access to an adopted highway. This site is wholly within Flood Zone 1, but does have slight surface water problems to the north and south. The site is located within a built up area on brownfield land.
SC004 Land at corner of Skipton Road and Keighley Road, Crosshills 0.266ha.	-	-	+	+	+	+	+	+	++	0	+	0	0	0	+	+	+	0	+		Level 3: Include site in the pool of sites for consideration for housing. The site is within the built up area of Crosshills, it is currently in use as an antiques store and car parking area. Development of this area would mean a loss of employment land. Overall the site is positive, it is an existing brownfield site, and therefore this would be a good use of land within Cross Hills & Glusburn. Access is acceptable onto A6068. The site is wholly in Flood Zone 1 and does not have any concerns of surface water flooding.
SC007 Land adjacent to Millstones, Baxter Wood, Cross Hills 0.606 ha.	0	0	+	+	+	+	+		++	-	0	0	0	0	+	0	+	0	+		Level 2: Do not include in the pool of sites due to site not having a sufficient frontage to enable an access to NYCC standards to be formed on to the public highway (Highway Comments). The site is located on the edge of the settlement on a greenfield site. The site is wholly within Flood Zone 1.
SC014 South and east of Hayfield Mills, Colne Road, Glusburn 1.882 ha																					Level 1: Do not include in pool of sites. The site does not contain at least 0.1 hectares of land that is at the lowest risk of flooding (flood zone 1).
SC016 West of Beanlands Drive and east of Sunny Bank Road, Glusburn 0.85ha.	0	0	+	+	++	+	+		+	0	0	0	0	0	+	+	+	0	+	-	Level 2: Do not include in pool of sites as the site is subject to the ransom strip (grass verge) off Beanlands Drive and therefore the site is landlocked and access cannot be gained. Part of the site to the south is subject to Flood Zone 2 and surface water flooding. The site is located within the built up area of Glubsurn on a greenfield site.
SC018 West of primary school, east of Hayfield Mills, Colne Road, Glusburn 0.78 ha.																					Level 1: This site was withdrawn due to the site not being available for development. The land owner does not wish to develop this allotment land.

	Sus	taina	bili	ity Ap	prais	al Ob	jectiv	es															
Site reference, name/address & area	1	2	3	3	4	5	6	7	8	9	10	11	12	13	14	15	16	17	18	19	20	Summary of Issues and Recommendations	Mitigation and Recommendations
Cross Hills & Glusburn																						Recommendations	Recommendations
SC034 North of Old Hall Road/ West of Green Lane, Glusburn 3.318 ha	0	O)	+	+	+	+	+	+	++	-	-	0	0	-	+	-	+	0	+	-	Level 3: Include site in the pool of sites for consideration for housing. To prevent visual intrusion into the open countryside to the north, development would be limited to the southern part of the site. East part of site forms a setting for Glusburn Hall. The site will need to be determined by a traffic assessment. The site can be assessed from Old Hall Way. The site sits wholly within Flood Zone 1, it does have some slight surface water flooding running through the middle of the site. The site is edge of settlement and greenfield land.	7, 9
SC035 East of Green Lane and west of Black Abbey Lane, Glusburn 3.028 ha																						Outline planning permission (32/2011/11429) was granted on appeal on 29th May 2012 for 49 dwellings. Reserved matters application granted on 23rd December 2015 under reference 32/2015/15768.	
SC036 South of Lothersdale Road, Glusburn 1.242 ha.	0	O)	0	0	0	0	0	+	++	-	-	0	0	-	+	-	+	0	0	-	Level 3: Include in pool of sites as there are no immediate major concerns linked with the development of this site. Works will be required to improve the existing major road and extend existing footway/street lighting to serve the site. Access is acceptable onto Lothersdale Road. The site is located wholly in Flood Zone 1 and has no concerns regarding surface water flooding. The site is edge of settlement on greenfield land.	7, 9
SC037 (a) Land at Ashfield Farm, Skipton Road, Cross Hills 13.06 ha.	0	0	,	0	0	0	+	0	+	-	-	-	0	0	-	+	0	+	0	+	-	Level 3: Include in pool of sites. The site boundary excludes areas of Flood Zone 2 and 3a but has a small area at risk of surface water flooding around the existing farm buildings. Access is acceptable onto Skipton Road. The site is on the edge of the settlement on brownfield land.	2, 7, 9
SC039 Between Clayton Hall Road and Old Lane/ Holme Beck, Cross Hills 11.30 ha.	0	0		-	+	0	+	0	+		-	-	0	0	-	+	-	+	0	+	-	Level 2: Do not include in the pool of sites. The majority of the site is within the flood zones 2, 3a and 3b. The area outside the flood zone is not accessible. This site will need to be determined by a traffic assessment. Minor trip generating site. It would have an impact upon A629 if combined with other proposed minor developments in Sutton. The site is accessible from Clayton Hall Road and an access to NYCC standards could be formed. The site is recommended for green wedge designation. The site is located on the edge of the settlement on greenfield land.	
SC052 Bounded by railway, Baxter Wood/Park Rd and Station Rd, Crosshills 7.332 ha.	0	O		+	+	+	+	0	0	0	-	-	0	0	-	+	-	+	0	+	-	Level 2: A small portion to the north of the site is located within Flood Zone 2. Access is acceptable from the western frontage but not from Baxter Wood. The site is located on the edge of the settlement on greenfield land.	

	Sus	ainab	ility A	ppra	isal O	bjectiv	res															
Site reference, name/address & area	1	2	3	4	5	6	7	8	9	10	11	12	13	14	15	16	17	18	19	20	Summary of Issues and Recommendations	Mitigation and Recommendations
Cross Hills & Glusburn																						
SC056 East of Riparian Way, Crosshills 2.541 ha.																						
SC058 Land adjacent to The Old Cornmill, Malsis School, Glusburn 1.723 ha.																					Level 1: Combined with SC059, SC060 and SC065 to create SC085.	
SC059 Former Farmyard and Workshops, Malsis School. Glusburn 0.796 ha.																					Level 1: Combined with SC059, SC060 and SC065 to create SC085.	
SC060 Land north of the A6068, Colne Road, Malsis School, Glasburn 0.703ha.																					Level 1: Combined with SC059, SC060 and SC065 to create SC085.	
SC061 Land to west of Glusburn Corn Mill 1.078ha.	0	0	+	+	+	+	+	+	-	-	-	0	-	0	+	-	+	0	+	-	Level 3: Include in pool of sites. The south of the site is located within Flood Zone 3a and has concerns regarding surface water flooding. The northern half of the site may be able to accommodate residential development, however there is woodland there which would need to be removed to create access. Works will be required to improve the existing major road and extend existing footway / street lighting to serve the site. Access is acceptable onto Corn Mill. The site is on the edge of the settlement and is greenfield land.	2, 7, 9
SC062 Land to west of Bungalow Road, Glusburn 0.195ha.	0	0	-	0	0	+	0		++	-	-	0	0	+	+	++	+	0	+	-	Level 2: Do not include in the pool of sites due to the site having no direct connection/frontage to a highway maintainable at the public expense - local network is not adopted. The site is located on the edge of the settlement on greenfield land. It is wholly located within Flood Zone 1 and has no concerns in relation to surface water flooding.	
SC065 Land to east of 1 High Malsis, Glusburn 0.313 ha																					Level 1: Combined with SC059 and SC060 to create SC085.	
SC067 Land adjacent to Lingah Farm, off Baxter Wood, Glusburn 0.126 ha.																					Erection of two dwellings on site. Approved May 2015 (32/2015/15507).	

	Sus	tainab	ility A	ppra	isal Ol	ojectiv	/es															
Site reference, name/address & area	1	2	3	4	5	6	7	8	9	10	11	12	13	14	15	16	17	18	19	20	Summary of Issues and Recommendations	Mitigation and Recommendations
Cross Hills & Glusburn																						
SC070 Land to the West of Green Lane, Glusburn 0.173 ha.	0	0	+	+	+	+	+	0	++	-	-	0	0	-	+	-	+	0	+	-	Level 3: Include in pool of sites for consideration for housing, overall the site is a positive piece of land for development. Acceptable onto Green Lane. Works will be required to improve the existing major road and extend existing footway / street lighting to serve the site. The site is wholly located within Flood Zone 1, but does have some surface water flooding running through the site. The site is on the edge of the settlement on greenfield land.	7, 9
SC071 Ling Haw Hill, Cononley Road, Cross Hill 0.93 ha.	0	0	+	+	+	+	0	+	++	-	-	0	++	-	+	-	+	0	+	-	Level 3: Include in pool of sites for consideration for housing, overall the site is a positive piece of land for development. The site is acceptable with access between 5m and 15m from southern boundary. The site is located wholly in Flood Zone 1 and has no concerns regarding surface water flooding. The site is on the edge of the settlement on greenfield land.	7, 9
SC072 Garage site off Colne Road, Glusburn 0.125 ha.																					Level 1: Do not include in the pool of sites. The site does not contain at least 0.1 hectares of land that is at the lowest risk of flooding (flood zone 1).	
SC078 19-25 Main Street, Cross Hills 0.116 ha.																					Five 2 storey townhouses permitted 25th September 2013 (32/2013/13758).	
SC081 Land off Colne Road (A6068), Glusburn 0.331 ha	0	0	+	+	+	+	+	+	++	-	-	0	0	0	+	-	+	0	+	-	Level 3: This site is wholly located within Flood Zone 1 and has no concerns regarding surface water flooding. Access to this site is acceptable. The site is located on the edge of the settlement on greenfield land.	7, 9
SC082 Hayfield Mills, Colne Road, Glusburn 2.542 ha.																					Level 1: Do not include in the pool of sites. The site does not contain at least 0.1 hectares of land that is at the lowest risk of flooding (flood zone 1).	
SC083 Land at Bridge End House, Glusburn 0.387 ha	0	0	+	+	+	+	+		++	-	-	0	0	-	+	-	+	0	-	-	Level 2: This site is landlocked unless you can gain access through the ransom strip. Visibility at the site is good. The site is partly within Flood Zones 2 and 3a to the north and also has some concerns regarding surface water flooding in this area. The site is located on the edge of the settlement on greenfield land.	

	Sust	ainab	ility A	pprai	sal Ob	jectiv	es															
Site reference, name/address & area	1	2	3	4	5	6	7	8	9	10	11	12	13	14	15	16	17	18	19	20	Summary of Issues and Recommendations	Mitigation and Recommendations
Glusburn																						
SC085 Land at Malsis, Glusburn 12.66 ha.	0	0	+	+	+	+	0	+	+	0	+	+	0	-	+	0	0	0	+	-	Level 3: Include in pool of sites. This site combines the previous SC058, SC059, SC060 and SC065 sites, and is on the edge of a settlement. The site was previously in use as an independent preparatory school and pre-prep, therefore, the part of the site occupied by the school is brownfield. the school is now closed and the buildings, many of which are listed, are currently vacant. The site has a number of designated heritage assets of high heritage significance as identified within the Heritage Impact Assessment 2016. Conversion of the historic buildings has potential to deliver large beneficial impacts on the designated heritage assets of high heritage significance at the site, and prevent them falling into disrepair through prolonged vacancy. New development in the grounds would have to be carefully considered to prevent adverse impacts on the designated heritage assets. The north of the site is slightly within Flood Zones 2 and 3a. A small portion of the site to the north and then a portion to the east does have a 100 year extent of surface water flooding. Access to the site can be gained from the existing road and is acceptable as identified by NYCC Highways.	2, 3, 4, 5a, 5b, 7, 8, 9
SC086: Land south of Willow Garth Avenue, Crosshills. 0.458 ha	0	0	+	+	+	+	+	+	++	-	-	0	0	-	+	-	+	0	-	-	Level 3: The site is wholly located within Flood Zone 1 and has some small surface water flooding issues to the south but these are slight. Access is acceptable with access from southern end of the existing. The site is on the edge of the settlement and is greenfield land.	7, 9

	Sust	ainab	ility A	pprais	al Ob	jective	es															
Site reference, name/address & area	1	2	3	4	5	6	7	8	9	10	11	12	13	14	15	16	17	18	19	20	Summary of Issues and Recommendations	Mitigation and Recommendations
Settle																					recommendations	recommendations
SG018 NYCC Depot, north of King's Mill, Settle 0.526 ha.																					Level 1: The site contains less than 0.1 hectares of land that is at the lowest risk of flooding (flood zone 1)	
SG021 Land to the rear and west of the Ambulance Station, off Cammock Lane, Settle 1.378 ha	0	0	0	0	0	+	0	+	++	-	-	-	++		+	0	0	0	+	-	Level 3 (Pass): The site is in FRZ1. The site is in good proximity to the town centre to enable access to services and facilities. When considered in conjunction with SG066 and SG080 to the north and south of the site, there are suitable access points. Development is likely to have a low impact on biodiversity value.	3, 5a, 7, 9
SG023 Land south of Settle, between Skipton Road and Railway, Settle 1.019ha.	0	0	0	-	-	+	0	+	++	-	-	-	++	-	+	-	-	0	+	-	Level 2: The site is disconnected from the town centre making access to services difficult. Low surface water flooding along the beck which runs through the site. Acceptable access onto Skipton Road. Development is likely to have a low impact on biodiversity value.	
SG025 Land to the south of Ingfield Lane, Settle 10.273 ha	+	+	0	0	0	+	0	+	+	-	-	0	++	-	+	0	0	0	+	-	Level 3 (Pass): The site falls within FZ1 although large parts of the site are at high risk of surface water flooding. The site is in good proximity to the town centre to enable access to services and facilities. There are suitable access points. Development is likely to have a low impact on biodiversity value. When taking into account the heritage and landscape assets surrounding the site, the HIA shows only a slight adverse impact on the rural setting of the nearby conservation area, listed building and YDNP.	2, 3, 4, 5a, 5b, 7, 9
SG026 Land south of the Falcon Hotel, Skipton Road, Settle 0.341 ha	0	0	0	0	0	+	0	+	++	-	-	+	++	+	+	0	0	0	+	-	Level 2: The site falls within FRZ1. The site is in good proximity to the town centre to enable access to services and facilities. There are suitable access points. Development is likely to have a low impact on biodiversity value. However, the site is in close proximity to the Falcon Manor Hotel, a grade II listed building, and allows views out to the fields to the south of the hotel which are identified as making a strong contribution to the Settle-Carlisle Conservation Area. The HIA states that the north-west corner of these fields which form part of SHLAA site SG025 should be left undeveloped to allow views through from the Falcon Manor. Following the same reasoning, similar consideration should be taken with respect to this site (SG026), which lies directly to the north of SG025 and south of the Falcon Manor Hotel, in terms of allowing sightlines through from the Falcon Manor Hotel to the southern fields beyond.	
SG027 South of Ingfield Lane, east of Brockhole View, Settle 0.554ha.	0	0	0	0	0	+	0	+	++	+	-	0	++		+	0	0	0	+	-	Level 3 (Pass): The site is in FRZ1. The site is in good proximity to the town centre to enable access to services and facilities. There are suitable access points. Development is likely to have a low impact on biodiversity value.	5b, 7

	Sust	ainab	ility A	pprais	al Ob	jective	es															
Site reference, name/address & area	1	2	3	4	5	6	7	8	9	10	11	12	13	14	15	16	17	18	19	20	Summary of Issues and Recommendations	Mitigation and Recommendations
Settle																						
SG028 South of Brockhole View and west of Brockhole Lane, Settle 1.11 ha																					Planning Permission approved (5/62/219/E) for residential development on the site. Hence, site not to be taken forward.	
SG029 CDC garaging and car parking, Ingfield Lane, Settle 0.17 ha.																					Level 1: Once area covered by planning permission for sheltered housing (62/2011/11789) and access to Pools Row is excluded, the site is below 0.1 hectares in size and is not capable of accommodating at least 5 dwellings.	
SG030 Elderly persons home, Lower Greenfoot, Settle 0.619 ha																					Planning Permission approved (62/2011/11789) for sheltered housing development on the site. Hence, site not to be taken forward.	
SG031 Access road and amenity area, Ingfield Lane, Settle 0.231 ha.																					Level 1 : Once area covered by planning permission for sheltered housing (62/2011/11789) and highways are excluded, the site is below 0.1 hectares in size and is not capable of accommodating at least 5 dwellings.	
SG032 Car park, off Lower Greenfoot and Commercial Street, Settle 0.412 ha.	0	0	+	++	++	++	0	++	++	+	+	+	++	++	+	++	++	0	+	-	Level 3 (Pass): Site offers a very good opportunity to redevelop an available brownfield site in the centre of Settle. The site has a low flood risk, with only small amounts of surface water flooding on site, and is close to key services in the town. Development is likely to have a low impact on biodiversity value.	5a, 6, 7
SG035 F H Ellis Garage, Duke Street, Settle 0.16ha.	0	0	+	++	++	++	0	++	++	+	+	+	++	++	+	++	++	0	+	-	Level 3 (Pass): Site offers a very good opportunity to redevelop an available brownfield site in the centre of Settle. The site has a low flood risk and is close to key services in the town. Development is likely to have a low impact on biodiversity value.	5a, 6, 7
SG042 NYCC Depot, Kirkgate, Settle 0.245 ha	0	0	+	++	++	++	0	++	++	+	+	+	++	++	+	++	++	0	+	-	Level 3 (Pass): Site offers a very good opportunity to redevelop an available brownfield site in the centre of Settle. The site has a low flood risk, with only small amounts of surface water flooding on site, and is close to key services in the town. Development is likely to have a low impact on biodiversity value.	5a, 5b, 6, 7
SG049 Land opposite Langcliffe Lodge, north east of Watershed Mill Business Centre, Settle 0.776 ha.																					Level 1: The site is not located within, adjoining or adjacent to a principal town, key service centre, local service centre or service village identified in the local plan settlement hierarchy.	

	Sus	tainab	ility A	pprai	sal Ol	bjectiv	es																
Site reference, name/address & area	1	2	3	4	5	6	7	8	9	10	11	12	13	14	15	16	17	18	8	19	20	Summary of Issues and Recommendations	Mitigation and Recommendations
Settle																						recommendations	Recommendations
SG051 North of Townhead Way, Settle 0.686 ha																						See SG079	
SG060 Premises and fire station, Mill Close and Kings Mill Lane, Settle 1.094 ha	-	-	+	++	++	++	0	++	++	+	+	+	++	++	+	++	+-	-+	0	+	-	Level 2: There are existing business and employment uses on the site, and in this case the site should continue in employment/commercial led use. The ELR recommends that this site should be considered as a mixed use opportunity site. Development is likely to have a low impact on biodiversity value.	
SG061 East of Ingfield Avenue and south of Falcon Hotel, Settle 1.279 ha																						Planning Permission approved (62/2013/13590) for residential development on the site. Hence, site not to be taken forward.	Allocation not necessary
SG063 Land East of Runley Bridge Farm and B6480, Settle 1.7 ha.	+	+	0	-		0	0		++	-		-	++		+	-			0	+	-	Level 2: Whilst the site scores poorly for accessibility to services and facilities within the Settle town centre, and has a slight to moderate adverse impact on nearby designated and undesignated heritage assets and long distance views from the YDNP, the site does provide good opportunity for employment development as it is close to the A road network and in proximity to Settle which is classified as a Key Service centre for mid sub area. The site is in FZ1. Development is likely to have a low impact on biodiversity value. There are suitable access points. The ELR recommends this site for employment allocation subject to an assessment of the appropriate level of employment land required at Settle and in the context of the potential suitability of land for employment use to the south of Giggleswick.	
SG064 Land south of Runley Bridge Farm and west of B6480, Settle 5.039 ha.	+	+	0	-		0	0		++	-		-	++	-	+	-			0	+	-	Level 2: Whilst the site scores poorly for accessibility to services and facilities within the Settle town centre, the site provides good opportunity for employment led mixed use development (with some residential) as site is close to the A road network and in proximity to Settle which is classified as a Key Service centre for mid sub area. The site is in FZ1 although there is some low surface water flooding on SW corner of site. There are suitable access points. Development is likely to have a low impact on biodiversity value. The ELR recommends this site for employment allocation subject to an assessment of the appropriate level of employment land required at Settle and in the context of the potential suitability of land for employment use to the south of Giggleswick.	
SG065 Gas Works House, Station Road, Settle 0.212 ha.																						Level 1: The site contains less than 0.1 hectares of land that is at the lowest risk of flooding (flood zone 1).	

	Sus	tainab	ility A	ppra	isal	Obje	ective	s																
Site reference, name/address & area	1	2	3	4	5	6	6	7	8	9	10	11	12	13	14	15	16	17	18	1	9	20	Summary of Issues and Recommendations	Mitigation and Recommendations
Settle																							recommendations	recommendations
SG066 Land North of Penny Green, Settle 0.252 ha	0	0	0	0		0	+	0	+	++	-	-	-	++	-	+	0	0	()	+	-	Level 3 (Pass): The site is in FRZ1. The site is in good proximity to the town centre to enable access to services and facilitiies. There are suitable access points. Development is likely to have a low impact on biodiversity value.	3, 5a, 7, 9
SG067 Land to south east of Runley Bridge Farm, B6480, Settle 1.986Ha.	+	+	0	-			0	0		++	-		-	++	-	+			C		+	-	Level 2: Whilst the site scores poorly for accessibility to services and facilities within the Settle town centre, and has a slight to moderate adverse impact on nearby designated and undesignated heritage assets and long distance views from the YDNP, the site does provide good opportunity for employment development as it is close to the A road network and in proximity to Settle which is classified as a Key Service centre for mid sub area. The site is in FZ1. There are suitable access points. Development is likely to have a low impact on biodiversity value. The ELR recommends this site for employment allocation subject to an assessment of the appropriate level of employment land required at Settle and in the context of the potential suitability of land for employment use to the south of Giggleswick.	
SG068 Land to the west of Brockhole Lane, Settle 2.102 ha.	0	0	0	0		0	0	0	0	++	+	-	-	++		+	0	0	C)	+	-	Level 3 (Pass): The site is in FRZ1 (with small amount of low surface water flooding on southern boundary of site). The site is in reasonable proximity to the town centre to enable access to services and facilities. There are suitable access points. Development is likely to have a low impact on biodiversity value.	2, 3, 4, 7
SG069 Yorkshire Water Depot, Victoria Street, Settle 0.06ha																							Level 1: The site is at less than 0.1 hectares in size and is incapable of accommodating at least 5 dwellings.	
SG074 Land to southern end of Sowarth Field Industrial Estate, Settle 0.173 ha.	-	-	+	+		+	++	0		-	+	+	+	++	+	+	+	+	C)	+	-	Level 2: The western half of the site falls within FZ3a. The site is landlocked as there is no available access to the site. There are existing business and employment uses on the site. The ELR recommends that the site should continue in employment use. Development is likely to have a low impact on biodiversity value.	
SG075 Land to west of Townhead Way, Settle 0.149 ha.																							Planning Permission approved (62/2012/12180 and 62/2014/14965) for residential development on the site. Hence, site not to be taken forward.	Allocation not necessary
SG076 Land at Ingfield Mews, Skipton Road, Settle 0.135 ha.																							Planning Permission approved (62/2005/5447) for residential development on the site. Hence, site not to be taken forward.	Allocation not necessary

	Sust	ainab	ility A	pprais	sal Ob	jectiv	es														
Site reference, name/address & area	1	2	3	4	5	6	7	8	9	10	11	12	13	14	15	16	17	18	19	20	Summary of Issues and Mitigation and Recommendations Recommendations
Settle																					
SG077 Land to the east of The Sidings Industrial Estate, Settle 0.058 ha.																					Level 1: The site is less than 0.1 hectares in size and is not capable of accommodating at least 5 dwellings.
SG079 Land to the north of Town Head Way, Settle 1.745 ha.	0	0	0	0	0	+	0	+	++	0	-	+	++		+	0	0	0	+	-	Level 3 (Pass): The site is in FRZ1. The site is in reasonable proximity to the town centre to enable access to services and facilitiies. There are suitable access points. Development is likely to have a low impact on biodiversity value. 3, 5a, 7, 9
SG080 Land to the west of Skipton Road and railway, Settle 6.9 ha	0	0	0	0	0	+	0	+	++	-	-	0	++	-	+	0	0	0	+	-	Level 3 (Pass): The site is in FRZ1. The site is in reasonable proximity to the town centre to enable access to services and facilities. Access is acceptable but will need careful sighting to comply with visibility requirements. Development is likely to have a low impact on biodiversity value.
SG081 Land to south of Runley Mill and east of A65, Settle 3.568 ha.																					Level 1: The site does not contain at least 0.1 hectares of land that is at the lowest risk of flooding (flood zone 1).
SG082 Land to the southwest of Anley Hall and East of the River Ribble, Settle 8.133 ha.																					Level 1: The site does not contain at least 0.1 hectares of land that is at the lowest risk of flooding (flood zone 1).

	Sust	ainabi	lity Aı	oprais	al Ob	jective	es															
Site reference, name/address & area	1	2	3	4	5	6	7	8	9	10	11	12	13	14	15	16	17	18	19	20	Summary of Issues and Recommendations	Mitigation and Recommendations
Sutton																						
SC025; Land and premises, south of Bridge Road; 0.155 ha.	-	-	+	+	+	+	0	+	+	0	+	+	0	+	+	+	+	0	+	+	Level 2: Site is in active employment use, and should remain as such until informed otherwise by the site owners.	1a
SC030; Works and land at Low Fold, Manor Way; 0.348 ha.																					Planning permission for demolition of premises and erection of 10 dwellings. Approved July 2015 (66/2015/15475).	
SC040; Land south of Sutton Lane; 3.486 ha.	0	0	+	+	+	+	0	+	+	-	-	+	0		+	-	+	0	+	+	Level 2: Proposed development here would compromise the gap between Sutton and Eastburn and would constitute large scale development beyond the settlement boundary which would be harmful to the landscape character of the area and the approach to Sutton.	
SC041; East of Holme Lane and north of Holme Beck; 4.151ha.																					Level 1: The site has an initial disadvantage because it contains less than 0.1 hectares of land that is at the lowest risk of flooding (flood zone 1). The site is recommended for green wedge designation.	
SC042; West of Holme Lane and north of Holme Beck; 0.89 ha.																					Level 1: The site contains less than 0.1 hectares of land that is at the lowest risk of flooding (flood zone 1). The site is recommended for green wedge designation.	
SC043; West of Holme Lane and south of Holme Beck; 2.747 ha.	0	0	-	-	-	-	0	+	+	-	-	0	-		+	+	+	0	+	+	Level 2: Extent of development would be restricted by flood risk on parts of the site and the need to retain trees on the river bank. However, the site would erode the green wedge separating Sutton from Glusburn & Crosshills. The site is recommended for green wedge designation.	
SC044; West and north of Hazel Grove Road, south of Holme Beck; 3.402 ha.	0	0	-	-	-	-	0	+	-	-	-	+	0		+	-	-	0	+	+	Level 2: The footpath and significant trees on site should be retained if developed. However, the site would erode the green wedge separating Sutton from Glusburn & Crosshills. The site is recommended for green wedge designation.	

	Susta	ainabi	litv Aı	oprais	al Ob	jective	es															
Site reference, name/address & area	1	2	3	4	5	6	7	8	9	10	11	12	13	14	15	16	17	18	19	20	Summary of Issues and Mitigatic Recommendations Recomme	
Sutton																					Recommendations Recomme	riuations
SC045; North-west of Crag Lane and south of Bent Lane; 0.588 ha.	0	0	+	+	+	+	0		-	-	,	+	0	0	+	-	+	0	+	+	Level 2: Areas of Flood Risk 2 and Flood Risk 3 on the site. Crag Lane unadopted.	
SC046; South-east of Crag Lane, adjacent to Crag Close; 1.61 ha.	0	0	-	-	-	-	0			-	-	0	0		+	-	+	0	+	+	Level 2: The site has flood risk issues throughout the vast majority of the site and also difficulties of access.	
SC047; The Acres; 2.423 ha.	0	0	+	+	+	+	0	+	++	-	-	0	0	•	+	-	+	0	+	+	Level 3 (Pass): The access is acceptable with frontage available.	
SC048; Gott Hill Farm, east of Ellers Road; 2.413 ha.	0	0	0	+	+	+	0	0	++	-	,	,	0	,	+	-	+	0	+	+	Level 2: The site peforms well regarding flood risk. Access is acceptable onto Harper Grove, however this may not be a suitable network for large development as possible ransom strips exists.	
SC050; Land north of Holme Beck and south of existing school; 2.29 ha.																					Level 1: The site contains less than 0.1 hectares of land that is at the lowest risk of flooding (flood zone 1). The site is recommended for green wedge designation.	
SC057; Land at Little Croft, West Lane; 0.537 ha.																					Planning Permission - Site has outline planning permission for the construction of 10 dwellings. Permitted July 2013(66/2013/13537). Reserved matters approved July 2014 (66/2014/14652).	
SC066; Land west of Greenroyd Drive; 0.571 ha.	0	0	+	+	0	+	0		++	0	+	-	0	+	+	-	+	0	+	+	Level 2: The site has current difficulties in access. There may be acceptable access but this is subject to the garden in adjacent house number 32 requiring hard surfacing to provide replacement off park parking (Highways comments 2016).	

	Sust	ainabi	lity A	pprai	sal O	bjectiv	es.															
Site reference, name/address & area	1	2	3	4	5		_	8	9	10	11	12	13	14	15	16	17	18	19	20	Summary of Issues and Recommendations	Mitigation and Recommendations
Sutton																						
SC069; Land to the east of Throstle, Nest Farm, 2.92 ha.	0	0	+	+	+	+	0	-	++	-	-	+	0	-	+	-	+	0	+	+	Level 2: The site has no direct connection/frontage to a highway maintainable at the public expense (NYCC Highways).	
SC073; Land between 11 and 13 Harper Grove; 0.076ha.																					Level 1: The site is less than 0.1 hectares in size and is incapable of accommodating at least 5 dwellings.	
SC075; Salt Pie Farm; 0.236 ha.	0	0	+	+	+	+	0		++	0	0	+	0	0	+	0	+	0	+	+	Level 2: The site is landlocked as there are no links to the adopted highway.	
SC076; 16-18 Albert Street; 0.021ha.																					Level 1: The site is less than 0.1 hectares in size and is incapable of accommodating at least 5 dwellings.	
SC077; Land at High Beeches; 0.0997 ha.																					Level 1: The site is not located within, adjoining or adjacent to a principal town, key service centre, local service centre or service village identified in the local plan settlement hierarchy and is less than 0.1 hectares in size and is incapable of accommodating at least 5 dwellings.	
SC079; The Balgray, West Lane; 0.382ha.																					Planning permission Site has planning permission for the construction of 2 detached dwellings Permitted February 2016 (66/2015/16510).	
SC080; Rear of Bay Horse Pub; 0.218 ha.	0	0	+	+	0	+	0	+	++	0	+	-	0	+	+	-	+	0	+	+	Level 2: Visibility at this site is acceptable. The site has a significant conservation impact, with the adjacent listed building - Bay Horse Public House.	
SC084; Land formerly occupied by Yeadon House, Croft Hill; 0.313 ha.																					Level 1: The site contains less than 0.1 hectares of land that is at the lowest risk of flooding (flood zone 1).	

Employment sites

	Sust	ainab	ility A	pprais	al Ob	jectivo	es															
Site reference, name/address & area	1	2	3	4	5	6	7	8	9	10	11	12	13	14	15	16	17	18	19	20	Summary of Issues and Recommendations	Mitigation and Recommendations
Skipton Land north of Skipton Railway Station "A"	0	0	++	++	++	+	+	+		+	++	+	0	++	+	-	0	-	+	+	The site is already in employment use and the ELR recommends allocation for mixed use employment led development. The site is	Continue to consider in comparison with other sites and with mitigation: 1b,2,5a
Land north of Skipton Railway Station "B"																					I THE SILE HAS DEEN TEGEVENODED TO DIOVIDE AN INDUOVED DELIVERY	No longer available for allocation
SK080: Land north of Skipton Auction Mart	+	+	++	++	++	+	+	++	++	0	+	+	0	0	+	-	0	-	+	+	The ELR recommends allocation of the site for employment use subject to detailed ecological, landscape and visual assessments.	Continue to consider in comparison with other sites and with mitigation: 3,5b,9
SK113: Land south of Skipton Auction Mart	++	++	++	++	++	+	+	++	+	0	+	-	0	0	+	-				0	The ELR recommends allocation of the site for employment use. Some of the site is in FZ3a, but most is in FZ1 with some surface	Continue to consider in comparison with other sites and with mitigation: 2,5a,5b,9
SK049: Land east of Skipton bypass	++	++	++	++	++	+	+	++		0	+	+	0	0	+	-	0	-	+	0	mixed use development. The site is within FZ3b and is at risk from	Continue to consider in comparison with other sites and with mitigation: 1b,2,9
SK135: Skipton Rock Quarry	+	+	-			+	+	++	+	+	++	+	0	0	+	-	0	-	+	0	quarry workings, an HGV yard and some woodland) for employment use (not B1), subject to a detailed ecological	Continue to consider in comparison with other sites and with mitigation: 2,3

	Susta	ainabi	lity Ap	oprais	al Obj	jective	es															
Site reference, name/address & area	1	2	3	4	5	6	7	8	9	10	11	12	13	14	15	16	17	18	19	20		Mitigation and Recommendations
Skipton																						
SK139: East and West of Cavendish Street, Skipton	+	+	++	++	++	+	+	+	1	+	++	+	0	++	+	-	0	-	+	+	The current uses on the site are a mixture of retail, car parking and other commercial uses. The site is within the Skipton Conservation Area, but makes no contribution. However, the site is within FZ3a.	1b,2,5a, 6, 7, 8, 9

	Sust	ainabi	lity Aı	pprais	al Obj	iective	es															
Site reference, name/address & area	1	2	3	4	5	6	7	8	9	10	11	12	13	14	15	16	17	18	19	20	Summary of Issues and Recommendations	Mitigation and Recommendations
Settle																					recommendations	recommendations
SG083: Land at the corner of the A65 and Brackenber Lane, Giggleswick: 6.29 ha	+	+				+	+	++	0	-		+	0		+	-	0	-	+	-	The ELR recommends that this site is allocated for employment use subject to an assessment of the appropriate level of employment land required at Settle, the necessary mitigation of flood risk and in the context of the potential suitability of land adjacent to B6480, Settle. The site is a greenfield, which is detached from the settlement of Giggleswick. The site has good access to the A65 and is within close proximity to Giggleswick Railway Station (access across the A65). The central part of the site is at high risk of surface water flooding, as identified in the Jan 2017 SFRA. The site is grade 3 agricultural land. The Settle-Carlisle Conservation Area Appraisal 2016 states that this site makes no significant contribution to the character and appearance of this conservation area. The site is within a sand and gravel mineral safeguarding area.	
SG084 Land to east of A65 and north of Gildersleets, Giggleswick; 3.090 ha.	+	+				+	+	++	-	-		+	0		+	-	0	-	+	-	The ELR recommends that this site is allocated for employment use subject to an assessment of the appropriate level of employment land required at Settle, the necessary mitigation of flood risk and in the context of the potential suitability of land adjacent to B6480, Settle. The site is a greenfield, which is detached from the settlement of Giggleswick. The site has good access to the A65 and is within close proximity to Giggleswick Railway Station (access across the A65). This site is a high risk of surface water flooding in the Jan 2017 SFRA. The site is grade 3 agricultural land. The Settle-Carlisle Conservation Area Appraisal 2016 states that this site makes no significant contribution to the character and appearance of this conservation area. The site is within a sand and gravel mineral safeguarding area.	1b, 2, 7, 9
SG063: Land East of Runley Bridge Farm and B6480; 1.698ha	++	++				+	+	+	++	-		-	0		+	-	0	-	+	-	The ELR recommends that this site is allocated for employment use subject to an assessment of the appropriate level of employment land required at Settle and in the context of the potential suitability of land at Brackenber Lane. The site is a greenfield, which is detached from the settlement of Settlement. There is the potential for direct access to be formed from the site to the B6480 and rail links in nearby Settle. All the site falls within FZ1. The site is grade 3 agricultural land. The Settle-Carlisle Conservation Area Appraisal 2016 states that this site makes a strong contribution to the character and appearance of this conservation area. The site is within a sand and gravel mineral safeguarding area.	1b, 5a, 5b, 7, 9

SG064:Land south of Runley Bridge Farm and west of B6480; 5.039 ha.	++	++	_			+	+	++	+			0	0		+	-	0	-	+	-	The ELR recommends that this site is allocated for employment use subject to an assessment of the appropriate level of employment land required at Settle and in the context of the potential suitability of land at Brackenber Lane. The site is a greenfield, which is detached from the settlement of Settlement. The site also has good strategic and local accessibility with the A65 (Settle bypass) bordering the south of the site with the potential for direct access to be formed from the site to the B6480 and rail links in nearby Settle. Adjacent to the western boundary of the site is F22 & 3, however site SG067 does fall within FZ1. The south western part of the site is at high risk of surface water flooding. The site is grade 3 agricultural land. The Settle-Carlisle Conservation Area Appraisal 2016 states that this site makes some contribution to the character and appearance of this conservation area. The site is within a sand and gravel mineral safeguarding area.	1b, 2, 5a, 5b, 7, 9
SG067: Land to south east of Runley Bridge Farm, B6480; 1.986ha	++	++				+	+	+	++			-	0		+	-	0	-	+	-	The ELR recommends that this site is allocated for employment use subject to an assessment of the appropriate level of employment land required at Settle and in the context of the potential suitability of land at Brackenber Lane. The site is a greenfield, which is detached from the settlement of Settlement. There is the potential for direct access to be formed from the site to the B6480 and rail links in nearby Settle. All the site falls within FZ1. The site is grade 3 agricultural land. The Settle-Carlisle Conservation Area Appraisal 2016 states that this site makes a strong contribution to the character and appearance of this conservation area. The site is within a sand and gravel mineral safeguarding area.	1b, 5a, 5b, 7, 9
SG060: Northern section of Sowarth Industrial Estate, Settle 1.654 ha		-	+	++	++	++	0	++	++	+	+	+	0	++	+	++	++	0	+	-	The ELR recommends that this site should be considered as a mixed use opportunity site. There are existing business and employment uses on the site, and in this case the site should continue in employment/commercial led use.	

Site reference, name/address & area	Susta 1	ainabi 2		oprais 4	al Obj	ective 6	es 7	8	9	10	11	12	13	14	15	16	17	18	19	20	Summary of Issues and Recommendations	Mitigation and Recommendations
IN022: Land adjacent to southern edge of industrial estate, off New Road	++	++	+	+	+	+	+	+	++	0	+	+	0	0	+	-	0	-	+	-	The ELR recommends allocation of the site for employment use as an extension to the existing inudstrial estate. Currently the site is flat, agricultural land located on the edge of Ingleton, adjacent to Ingleton Industrial Estate. The site has limited access to the north east and is within close proximity to the A65 to the north. Site is mostely located in FZ1 with a small part loacted in FZ2 adjacent to the western bonundary within the site. Development of this site for emplyment uses would have minor negative impacts in terms of minimising air, noise and light pollution and conserving water resources. The site is within a sand and gravel mineral safeguarding area.	1b, 7
IN035: Land Between industrial estate off New Road and Tatterthorn Lane	++	++	++	++	+	+	+	+	0	0	+	+	0	0	+	-	0	-	+	-	The ELR recommends allocation of the site for employment use as an extension to the existing inudstrial estate. Currently the site is flat, agricultural land located on the edge of Ingleton, adjacent to Ingleton Industrial Estate. The site has limited access to the north west and is within close proximity to the A65 to the north. The central part of the site is loacted in FZ1 with the eastern and western parts of the site in FZ2 & 3.Development of this site for emplyment uses would have minor negative impacts in terms of minimising air, noise and light pollution and conserving water resources. The site is within a sand and gravel mineral safeguarding area.	1b, 2, 7

3. Analysis of residential and employment sites by settlement

Settlement Name: Skipton

Site Number and Address: High Trees, The Bailey

Stage 1: Settlement Level Analysis (Sustainability Appraisal)

	Sust	ainab	ility A	Appra	isal C	Object	ives															
Site reference,	1	2	3	4	5	6	7	8	9	10	11	12	13	14	15	16	17	18	19	20	Summary of Issues and	Mitigation and
name/address & area																					Recommendations	Recommendations
SK007; High Trees, The Bailey; 0.539 ha.																					Planning Permission approved (30/2013/13949) for 9 dwellings on the site. Hence, site not to be taken forward.	

Settlement Name: Skipton

Site Number and Address: Peter Watson garage site, Otley Road

Stage 1: Settlement Level Analysis (Sustainability Appraisal)

	Sust	ainab	oility A	Appra	isal C	Object	ives															
Site reference,	1	2	3	4	5	6	7	8	9	10	11	12	13	14	15	16	17	18	19	20	Summary of Issues and	Mitigation and
name/address & area																					Recommendations	Recommendations
SK010; Peter Watson garage site, Otley Road; 0.197 ha.																					Planning Permission approved (63/2014/15082) relating to the business currently on the site, which is deemed to make the rest of the site area unviable for residental development. Hence, site not to be taken forward.	

Settlement Name: Skipton

Site Number and Address: SK014; Land to rear of 33 Lytham Gardens

Stage 1: Settlement Level Analysis (Sustainability Appraisal)

	Sust	ainab	oility /	Appra	isal C	bject	ives															
Site reference,	1	2	3	4	5	6	7	8	9	10	11	12	13	14	15	16	17	18	19	20	Summary of Issues and	Mitigation and
name/address & area																					Recommendations	Recommendations
SK014; Land to rear of 33 Lytham Gardens; 0.046 ha.																					Level 1: Site is below 0.1 hectares in size and is not capable of accommodating at least 5 dwellings.	

Result: Site does not move past a Level 1 acknowledgement, and the site is not suitable to undergo a Sustainability Analysis. The site has an overall site size less than 0.1 hectares, and/or cannot accommodate five or more dwellings.

Settlement Name: Skipton

Site Number and Address: Land at the Toll House, Shortbank Road

Stage 1: Settlement Level Analysis (Sustainability Appraisal)

	Sust	ainab	ility /	Appra	isal C	bject	ives															
Site reference,	1	2	3	4	5	6	7	8	9	10	11	12	13	14	15	16	17	18	19	20	Summary of Issues and	Mitigation and
name/address & area																					Recommendations	Recommendations
SK020; Land at the Toll House, Shortbank Road; 0.1 ha.																					Planning Permissions approved (63/2015/16183) and (63/2015/16184) relating to the residential units currently on the site, which is deemed to make the rest of this very small site area unviable for residental development. Hence, site not to be taken forward.	

Settlement Name: Skipton

Site Number and Address: Off Gargrave Road, northeast of Aireville Grange

Stage 1: Settlement Level Analysis (Sustainability Appraisal)

	Sust	ainab	oility A	Appra	isal (Object	ives															
Site reference,	1	2	3	4	5	6	7	8	9	10	11	12	13	14	15	16	17	18	19	20	Summary of Issues and	Mitigation and
name/address & area																					Recommendations	Recommendations
SK033; Off Gargrave Road, northeast of Aireville Grange; 0.666 ha.																					Planning Permission approved (63/2008/8274) for Use Class B1 Office Development Reserved Matters. Hence, site not to be taken forward.	

Settlement Name: Skipton

Site Number and Address: Mill and builders yard north of Marton Street

Stage 1: Settlement Level Analysis (Sustainability Appraisal)

	Sust	ainab	ility A	Appra	isal O	bjecti	ives															
Site reference,	1	2	3	4	5	6	7	8	9	10	11	12	13	14	15	16	17	18	19	20	Summary of Issues and	Mitigation and
name/address & area																					Recommendations	Recommendations
SK034; Mill and builders yard north of Marton Street; 0.27 ha.																					Planning Permission approved (63/2013/13343) for access improvements to the commerical unit on site. The rest of the site is deemed unviable for residential development of sufficient size. Hence, site not to be taken forward.	

Settlement Name: Skipton

Site Number and Address: Land to rear of former Granville Street

Stage 1: Settlement Level Analysis (Sustainability Appraisal)

	Sust	ainab	ility A	Appra	isal C	Object	ives															
Site reference,	1	2	3	4	5	6	7	8	9	10	11	12	13	14	15	16	17	18	19	20	Summary of Issues and	Mitigation and
name/address & area																					Recommendations	Recommendations
SK037; Land to rear of former Granville Street; 0.739 ha.																					Planning Permission approved (63/2011/11998), and approval for subsequent related applications, for 57 dwellings in conjunction with SK038. Hence, site not to be taken forward.	

Settlement Name: Skipton

Site Number and Address: Former Council offices, Granville Street

Stage 1: Settlement Level Analysis (Sustainability Appraisal)

	Sust	ainab	ility A	Appra	isal (Object	ives															
Site reference,	1	2	3	4	5	6	7	8	9	10	11	12	13	14	15	16	17	18	19	20	Summary of Issues and	Mitigation and
name/address & area																					Recommendations	Recommendations
SK038; Former Council offices, Granville Street; 0.613 ha.																					Planning Permission approved (63/2011/11998), and approval for subsequent related applications, for 57 dwellings in conjunction with SK037. Hence, site not to be taken forward.	

Settlement Name: Skipton

Site Number and Address: West of Ings Lane/south of railway

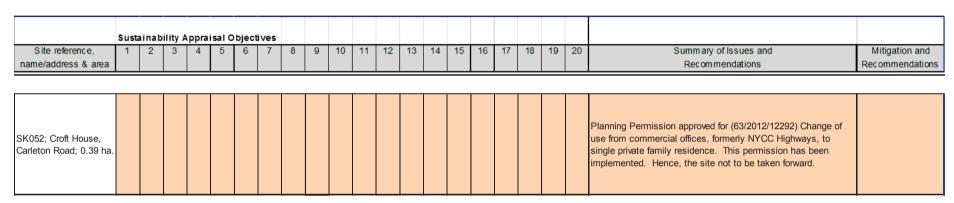
Stage 1: Settlement Level Analysis (Sustainability Appraisal)

	Susta	ainat	oility A	Appra	isal C	Object	ives															
Site reference,	1	2	3	4	5	6	7	8	9	10	11	12	13	14	15	16	17	18	19	20	Summary of Issues and	Mitigation and
name/address & area																					Recommendations	Recommendations
SK047; West of Ings Lane/south of railway; 0.482 ha.																					Planning Permission approved (63/2014/15262) for extensions to existing building to improve existing storage facilities for the current business use. Hence, site not to be taken forward (note EA mapping now shows this site area in in either FRZ2 or FRZ3 area).	

Settlement Name: Skipton

Site Number and Address: Croft House, Carleton Road

Stage 1: Settlement Level Analysis (Sustainability Appraisal)



Settlement Name: Skipton

Site Number and Address: Land bounded by A65, White Hills Lane and Raikes Road

Stage 1: Settlement Level Analysis (Sustainability Appraisal)

	Sust	ainab	ility A	Appra	isal O	bjecti	ives															
Site reference,	1	2	3	4	5	6	7	8	9	10	11	12	13	14	15	16	17	18	19	20	Summary of Issues and	Mitigation and
name/address & area																					Recommendations	Recommendations
SK083; Land bounded by A65, White Hills Lane and Raikes Road; 2.45 ha.																					Planning Permission approved (63/2013/13748) for residential development. Hence site not to be taken forward.	

Settlement Name: Skipton

Site Number and Address: East of junction of Skipton Road and Embsay Road

Stage 1: Settlement Level Analysis (Sustainability Appraisal)

	Sust	ainab	oility A	Appra	isal C	Object	tives															
Site reference,	1	2	3	4	5	6	7	8	9	10	11	12	13	14	15	16	17	18	19	20	Summary of Issues and	Mitigation and
name/address & area																					Recommendations	Recommendations
SK086; East of junction of Skipton Road and Embsay Road; 3.26 ha.																					Planning Permission approved (63/2015/16113) for residential development, including layout and access requirements. Hence site not to be taken forward.	

Settlement Name: Skipton

Site Number and Address: Clay Hall Farm, Broughton Road

Stage 1: Settlement Level Analysis (Sustainability Appraisal)

	Sust	ainat	oility	Appra	aisal (Object	tives															
Site reference,	1	2	3	4	5	6	7	8	9	10	11	12	13	14	15	16	17	18	19	20	Summary of Issues and	Mitigation and
name/address & area																					Recommendations	Recommendations
SK103; Clay Hall Farm, Broughton Road; 0.346 ha.																					Planning Permission outline approval (63/2016/17312) for erection of 20 dwellings and including site SK136. Approval for the erection of 2 dwellings (63/2016/17352).	

Settlement Name: Skipton

Site Number and Address: North and west of Ling Fields, east of A629 Skipton bypass

Stage 1: Settlement Level Analysis (Sustainability Appraisal)

	Sust	ainab	ility A	Appra	isal C	Object	ives															
Site reference,	1	2	3	4	5	6	7	8	9	10	11	12	13	14	15	16	17	18	19	20	Summary of Issues and	Mitigation and
name/address & area																					Recommendations	Recommendations
SK109; North and west of Ling Fields, east of A629 Skipton bypass; 0.607 ha.																					Planning Permission approved (65/2015/15388) for warehouse & forecourt/parking. Hence site not to be taken forward.	

Settlement Name: Skipton

Site Number and Address: Premises and car park at Bowers Wharf, Sackville Street

Stage 1: Settlement Level Analysis (Sustainability Appraisal)

	Susta	ainab	oility A	Appra	isal C	Objecti	ives															
Site reference,	1	2	3	4	5	6	7	8	9	10	11	12	13	14	15	16	17	18	19	20	Summary of Issues and	Mitigation and
name/address & area																					Recommendations	Recommendations
SK111; Premises and car park at Bowers Wharf, Sackville Street; 0.061 ha.																					Level 1: Site is below 0.1 hectares in size and is not capable of accommodating at least 5 dwellings.	

Settlement Name: Skipton

Site Number and Address: Land at Unit 1, Mill Lane

Stage 1: Settlement Level Analysis (Sustainability Appraisal)

	Susta	ainab	oility A	Appra	isal C	Object	ives															
Site reference,	1	2	3	4	5	6	7	8	9	10	11	12	13	14	15	16	17	18	19	20	Summary of Issues and	Mitigation and
name/address & area																					Recommendations	Recommendations
SK121; Land at Unit 1, Mill Lane; 0.03 ha.																					Level 1: Site is below 0.1 hectares in size and is not capable of accommodating at least 5 dwellings.	

Result: Site does not move past a Level 1 acknowledgement, and the site is not suitable to undergo a Sustainability Analysis as the site has less than 0.1 hectares in Flood Risk Zone 1.

Settlement Name: Skipton

Site Number and Address: Land adjacent to 50 North Parade

Stage 1: Settlement Level Analysis (Sustainability Appraisal)

	Sust	ainab	oility A	Appra	isal C	bject	ives															
Site reference,	1	2	3	4	5	6	7	8	9	10	11	12	13	14	15	16	17	18	19	20	Summary of Issues and	Mitigation and
name/address & area																					Recommendations	Recommendations
SK125; Land adjacent to 50 North Parade; 0.125 ha.																					Planning Permission approved (63/2016/17338) for residential development. Hence site not to be taken forward.	

Settlement Name: Skipton

Site Number and Address: Land adjacent to 112 Princes Drive

Stage 1: Settlement Level Analysis (Sustainability Appraisal)

	Sust	ainab	ility A	Appra	isal C	Object	ives															
Site reference,	1	2	3	4	5	6	7	8	9	10	11	12	13	14	15	16	17	18	19	20	Summary of Issues and	Mitigation and
name/address & area																					Recommendations	Recommendations
SK126; Land adjacent to 112 Princes Drive; 0.037 ha.																					Level 1: Site is below 0.1 hectares in size and is not capable of accommodating at least 5 dwellings.	

Settlement Name: Skipton

Site Number and Address: Land adjacent to Marina Crescent

Stage 1: Settlement Level Analysis (Sustainability Appraisal)

	Susta	ainab	ility /	Appra	isal (Object	tives															
Site reference,	1	2	3	4	5	6	7	8	9	10	11	12	13	14	15	16	17	18	19	20	Summary of Issues and	Mitigation and
name/address & area																					Recommendations	Recommendations
SK127; Land adjacent to Marina Crescent; 0.09 ha.																					Level 1: Site is below 0.1 hectares in size and is not capable of accommodating at least 5 dwellings.	

Settlement Name: Skipton

Site Number and Address: 22-24 Shortbank Road

Stage 1: Settlement Level Analysis (Sustainability Appraisal)

	Susta	ainab	ility /	Appra	isal C	Object	tives															
Site reference,	1	2	3	4	5	6	7	8	9	10	11	12	13	14	15	16	17	18	19	20	Summary of Issues and	Mitigation and
name/address & area																					Recommendations	Recommendations
SK128; 22-24 Shortbank Road; 0.065 ha.																					Level 1: Site is below 0.1 hectares in size and is not capable of accommodating at least 5 dwellings.	

Settlement Name: Skipton

Site Number and Address: Land to east of Water Street

Stage 1: Settlement Level Analysis (Sustainability Appraisal)

	Susta	ainab	ility /	Appra	isal C	bjec	tives															
Site reference,	1	2	3	4	5	6	7	8	9	10	11	12	13	14	15	16	17	18	19	20	Summary of Issues and	Mitigation and
name/address & area																					Recommendations	Recommendations
SK129; Land to east of Water Street; 0.05 ha.																					Level 1: Site is below 0.1 hectares in size and is not capable of accommodating at least 5 dwellings.	

Settlement Name: Skipton

Site Number and Address: Craven buildings, Church Street/Craven Street

Stage 1: Settlement Level Analysis (Sustainability Appraisal)

	Sust	ainab	oility A	Appra	isal C	Objecti	ives															
Site reference,	1	2	3	4	5	6	7	8	9	10	11	12	13	14	15	16	17	18	19	20	Summary of Issues and	Mitigation and
name/address & area																					Recommendations	Recommendations
SK130; Craven buildings, Church Street/Craven Street; 0.147 ha.																					Planning Permission approved (63/2008/8257, and subsequent related applications 63/2009/10200 & 63/2015/15965) for residential development. Hence site not to be taken forward.	

Settlement Name: Skipton

Site Number and Address: Land adjacent to 11 Mill Bridge

Stage 1: Settlement Level Analysis (Sustainability Appraisal)

	Susta	ainab	ility /	Appra	isal C	Object	tives															
Site reference,	1	2	3	4	5	6	7	8	9	10	11	12	13	14	15	16	17	18	19	20	Summary of Issues and	Mitigation and
name/address & area																					Recommendations	Recommendations
SK131; Land adjacent to 11 Mill Bridge; 0.011 ha.																					Level 1: Site is below 0.1 hectares in size and is not capable of accommodating at least 5 dwellings.	

Settlement Name: Skipton

Site Number and Address: Belle Vue Mills, Broughton Road

Stage 1: Settlement Level Analysis (Sustainability Appraisal)

	Sust	ainab	oility A	Appra	isal C	Object	ives															
Site reference,	1	2	3	4	5	6	7	8	9	10	11	12	13	14	15	16	17	18	19	20	Summary of Issues and	Mitigation and
name/address & area																					Recommendations	Recommendations
SK132; Belle Vue Mills, Broughton Road; 0.278 ha.																					Planning Permission approved (63/2014/14656) for residential development. Hence site not to be taken forward.	

Settlement Name: Skipton

Site Number and Address: Land between Swadford Street and Albert Terrace

Stage 1: Settlement Level Analysis (Sustainability Appraisal)

	Susta	ainab	oility A	Appra	isal C	Object	ives															
Site reference,	1	2	3	4	5	6	7	8	9	10	11	12	13	14	15	16	17	18	19	20	Summary of Issues and	Mitigation and
name/address & area																					Recommendations	Recommendations
SK133; Land between Swadford Street and Albert Terrace; 0.05 ha.																					Level 1: Site is below 0.1 hectares in size and is not capable of accommodating at least 5 dwellings.	

Settlement Name: Skipton

Site Number and Address: Land east of Shortbank Road

Stage 1: Settlement Level Analysis (Sustainability Appraisal)

	Sust	ainab	oility A	Appra	isal C	Object	ives															
Site reference,	1	2	3	4	5	6	7	8	9	10	11	12	13	14	15	16	17	18	19	20	Summary of Issues and	Mitigation and
name/address & area																					Recommendations	Recommendations
SK134; Land east of Shortbank Road; 11.93 ha.																					Level 1: The site is not located within, adjoining or adjacent to a principal town, key service centre, local service centre or service village identified in the local plan settlement hierarchy.	

Result: Site does not move past a Level 1 acknowledgement, and the site is not suitable to undergo a Sustainability Analysis. The site is judged to be located at an inappropriate distance from the built up area of the settlement in the Spatial Strategy.

Settlement Name: Skipton

Site Number and Address: Land adjacent to Clay Hall Farm, Broughton Road

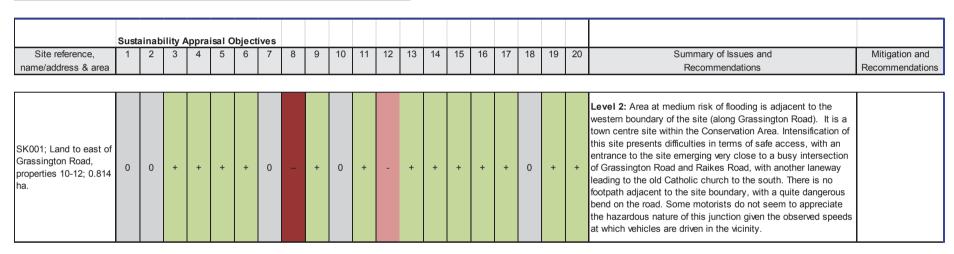
Stage 1: Settlement Level Analysis (Sustainability Appraisal)

	Susta	ainab	ility /	Appra	isal C	Object	ives															
Site reference,	1	2	3	4	5	6	7	8	9	10	11	12	13	14	15	16	17	18	19	20	Summary of Issues and	Mitigation and
name/address & area																					Recommendations	Recommendations
SK136; Land adjacent to Clay Hall Farm, Broughton Road; 1.12 ha.																					Planning Permission outline approval (63/2016/17312) for erection of 20 dwellings and including site SK136. Approval for the erection of 2 dwellings (63/2016/17352).	

Settlement Name: Skipton

Site Number and Address: SK001; Land to east of Grassington Road, properties 10-12

Stage 1: Settlement Level Analysis (Sustainability Appraisal)

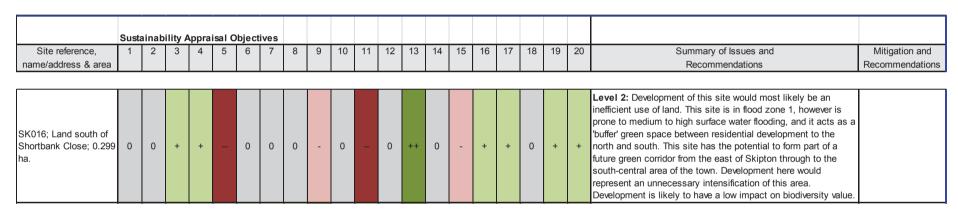


Result: Site does not perform to an adequate standard in the Sustainability Analysis, and the site is not deemed sustainable in order to enter the **Pool of Sites**. The site presents an inadequate road access, which is a determining impediment to selection.

Settlement Name: Skipton

Site Number and Address: SK016; Land south of Shortbank Close

Stage 1: Settlement Level Analysis (Sustainability Appraisal)

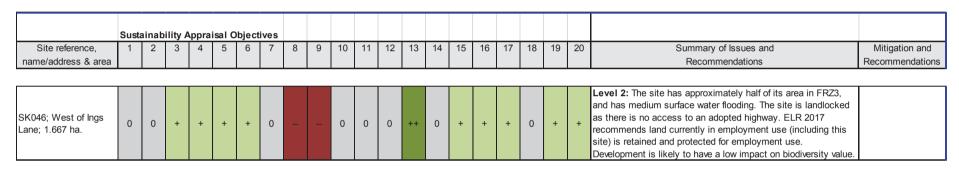


Result: Site does not perform to an adequate standard in the Sustainability Analysis, and the site is not deemed sustainable in order to enter the **Pool of Sites**. The site has numerous negatives, which outnumber the positives for the site, including that development of the site would result in the loss of an important existing green corridor from the east to the south central area of Skipton.

Settlement Name: Skipton

Site Number and Address: SK046; West of Ings Lane

Stage 1: Settlement Level Analysis (Sustainability Appraisal)



Result: Site does not perform to an adequate standard in the Sustainability Analysis, and the site is not deemed sustainable in order to enter the **Pool of Sites**. The site presents an inadequate road access, which is a determining impediment to selection and approximately half the site is located in flood risk zone 3, which is not suitable for residential development. The Council's Employment Land Review 2017 (ELR) recommends that this site should be considered for employment.

Settlement Name: Skipton

Site Number and Address: SK051; West of the junction of Carleton New Road and Carleton Road

Stage 1: Settlement Level Analysis (Sustainability Appraisal)

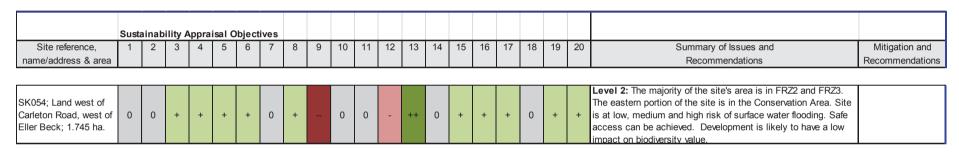
	Susta	ainab	ility /	Appra	isal O	bject	ives															
Site reference, name/address & area	1	2	3	4	5	6	7	8	9	10	11	12	13	14	15	16	17	18	19	20	Summary of Issues and Recommendations	Mitigation and Recommendations
																					Level 2: The site is in the Conservation Area, and it is deemed	
SK051; West of the junction of Carleton New Road and Carleton Road; 0.81 ha.	0	0	+	+	+	+	0	+	-	0	0		++	0	+	+	+	0	+	+	to be of importance in terms of an open green space in the area. The site has noticeable flooding risks, with areas of the site in FRZ2 and FRZ3. The site's western edge has high risk of surface water flooding. Development is likely to have a low impact on biodiversity value.	

Result: Site does not perform to an adequate standard in the Sustainability Analysis, and the site is not deemed sustainable in order to enter the **Pool of Sites**. The site has the majority of its area under Flood Zone Risk 2 and 3, which is a determining impediment to selection.

Settlement Name: Skipton

Site Number and Address: SK054; Land west of Carleton Road, west of Eller Beck

Stage 1: Settlement Level Analysis (Sustainability Appraisal)

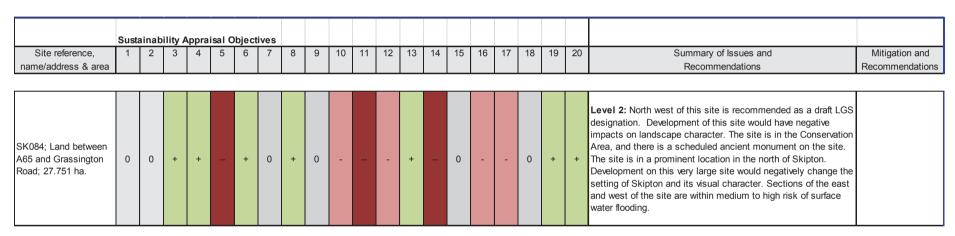


Result: Site does not perform to an adequate standard in the Sustainability Analysis, and the site is not deemed sustainable in order to enter the **Pool of Sites**. The site has the majority of its area under Flood Zone Risk 2 and 3, which is a determining impediment to selection.

Settlement Name: Skipton

Site Number and Address: SK084; Land between A65 and Grassington Road

Stage 1: Settlement Level Analysis (Sustainability Appraisal)



Result: Site does not perform to an adequate standard in the Sustainability Analysis, and the site is not deemed sustainable in order to enter the **Pool of Sites**. The site has numerous negatives, which outnumber the positives for the site. The north west part of the site is recommended as a draft LGS designation and it is considered that development of this site would negatively change the setting of Skipton and its visual character. The site is also recommended as a LGS designation in the next consultation draft Local Plan.

Settlement Name: Skipton

Site Number and Address: SK095; Auction Mart and access land to north

Stage 1: Settlement Level Analysis (Sustainability Appraisal)

	Susta	ainal	oility	Appra	isal C	bject	ives															
Site reference,	1	2	3	4	5	6	7	8	9	10	11	12	13	14	15	16	17	18	19	20	Summary of Issues and	Mitigation and
name/address & area																					Recommendations	Recommendations
SK095; Auction Mart and access land to north; 2.0 ha.	+	+	+	0	+	+	0	+	++	0	0	0	++	0	-	0	0	0	+	+	Level 2: This site performs well when subject to SA. The ELR 2017 states that this site provides potential for expansion to the established area to the west, however the ELR recommends the site is not allocated for employment uses. There is good access to the A road. Development is likely to have a low impact on biodiversity value.	

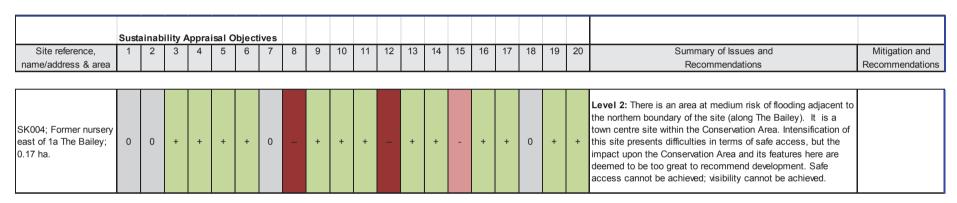
Result: Site does not perform to an adequate standard in the Sustainability Analysis, and the site is not deemed sustainable in order to enter the **Pool of Sites**.

Result: Although the site performs to an adequate standard in the Sustainability Analysis, the site is not deemed suitable to enter the **Pool of Sites** because the ELR recommends that this site should be considered for employment.

Settlement Name: Skipton

Site Number and Address: SK004, Former nursery east of 1a The Bailey

Stage 1: Settlement Level Analysis (Sustainability Appraisal)



Result: Site does not perform to an adequate standard in the Sustainability Analysis, and the site is not deemed sustainable in order to enter the **Pool of Sites**. The site presents an inadequate road access and development would have a negative impact on the Conservation Area, which are determining impediments to selection.

Settlement Name: Skipton

Site Number and Address: SK009; Chinthurst Guest House

Stage 1: Settlement Level Analysis (Sustainability Appraisal)

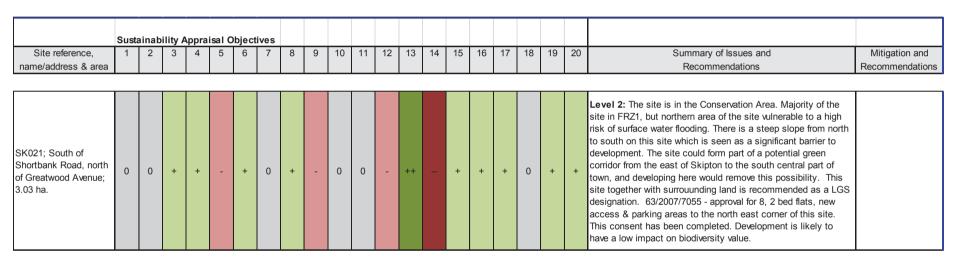
	Susta	ainab	ility A	Appra	isal O	bject	ives															
Site reference,	1	2	3	4	5	6	7	8	9	10	11	12	13	14	15	16	17	18	19	20	Summary of Issues and	Mitigation and
name/address & area																					Recommendations	Recommendations
SK009; Chinthurst Guest House; 0.193 ha.	0	0	+	+	+	+	0	+	+	+	+	-	++	+	+	+	+	0	+		Level 2: The site is in the Conservation Area. Flood Zone 2 is adjacent to the southern boundary of the site. There are numerous Tree Preservation Orders on site, and the site's small area means that there is an insufficient land area for residential dwellings. Safe access can be achieved. Development of site would have a negative impact on the Conservation Area. Development is likely to have a low impact on biodiversity value.	

Result: Site does not perform to an adequate standard in the Sustainability Analysis, and the site is not deemed sustainable in order to enter the **Pool of Sites**. Residential development of this site would have a negative impact on the Conservation Area and local biodiversity.

Settlement Name: Skipton

Site Number and Address: South of Shortbank Road, north of Greatwood Avenue

Stage 1: Settlement Level Analysis (Sustainability Appraisal)

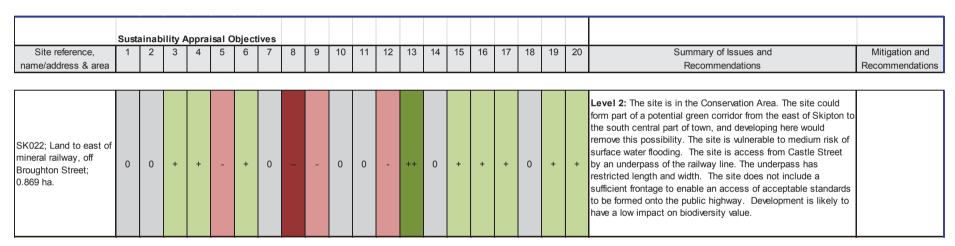


Result: Site does not perform to an adequate standard in the Sustainability Analysis, and the site is not deemed sustainable in order to enter the **Pool of Sites**. This site provides a visual green corridor through the centre of Skipton. Residential development of this steeply sloping site would fail to protect and enhance this existing green corridor. The site is also recommended as a LGS designation in the next consultation draft Local Plan.

Settlement Name: Skipton

Site Number and Address: Land to east of mineral railway, off Broughton Street

Stage 1: Settlement Level Analysis (Sustainability Appraisal)

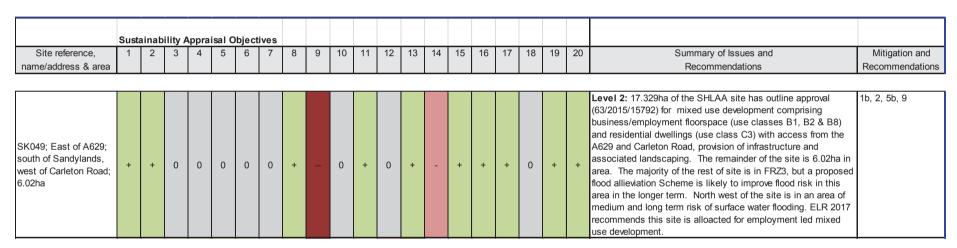


Result: Site does not perform to an adequate standard in the Sustainability Analysis, and the site is not deemed sustainable in order to enter the **Pool of Sites**. The site presents an inadequate road access, which is a determining impediment to selection.

Settlement Name: Skipton

Site Number and Address: East of A629; south of Sandylands, west of Carleton Road

Stage 1: Settlement Level Analysis (Sustainability Appraisal)



Result: Site does not perform to an adequate standard in the Sustainability Analysis, and the site is not deemed sustainable in order to enter the **Pool of Sites**.

Result: Although the site performs to an adequate standard in the Sustainability Analysis, the site is not deemed suitable to enter the **Pool of Sites** because the ELR recommends that this site should be considered for employment.

Settlement Name: Skipton

Site Number and Address: Land north of Skipton Auction Mart at roundabout junction with A65

Stage 1: Settlement Level Analysis (Sustainability Appraisal)

	Sust	ainab	oility /	Appra	isal C	Object	ives															
Site reference,	1	2	3	4	5	6	7	8	9	10	11	12	13	14	15	16	17	18	19	20	Summary of Issues and	Mitigation and
name/address & area																					Recommendations	Recommendations
SK080; Land north of Skipton Auction Mart at roundabout junction with A65; 1.59 ha.	+	+	+	+	+	+	0	+	++	0	0	0	++	-	+	+	+	0	+	+	Level 2: ELR 2017 recommends this site is allocated for employment use. The southern and western parts of the site is recommended for LGS deisgnation. Development is likely to have a low impact on biodiversity value.	

Result: Although the site performs to an adequate standard in the Sustainability Analysis, the site is not deemed suitable to enter the **Pool of Sites** because the ELR recommends that this site should be considered for employment.

Settlement Name: Skipton

Site Number and Address: Land to west of Aireville Park

Stage 1: Settlement Level Analysis (Sustainability Appraisal)

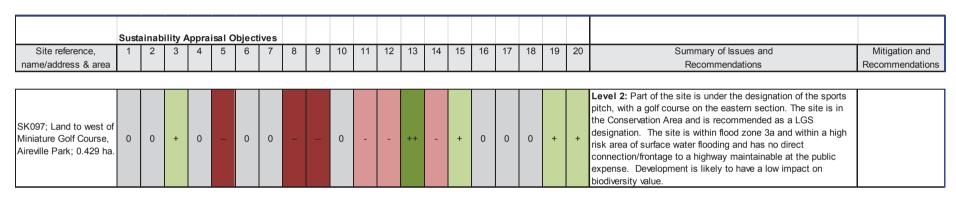


Result: Site does not perform to an adequate standard in the Sustainability Analysis, and the site is not deemed sustainable in order to enter the **Pool of Sites**. The site presents an inadequate road access, which is a determining impediment to selection. The site is also recommended as a LGS designation, which recognises the contribution the site makes to physical, mental and social health and wellbeing.

Settlement Name: Skipton

Site Number and Address: Land to west of Miniature Golf Course, Aireville Park

Stage 1: Settlement Level Analysis (Sustainability Appraisal)



Result: Site does not perform to an adequate standard in the Sustainability Analysis, and the site is not deemed sustainable in order to enter the **Pool of Sites**. The site presents an inadequate road access and the majority of its area under Flood Zone Risk 2 and 3, which are determining impediments to selection. The site is also recommended as a LGS designation, which recognises the contribution the site makes to physical, mental and social health and wellbeing.

Settlement Name: Skipton

Site Number and Address: Land South of Swimming Pool, Aireville Park

Stage 1: Settlement Level Analysis (Sustainability Appraisal)

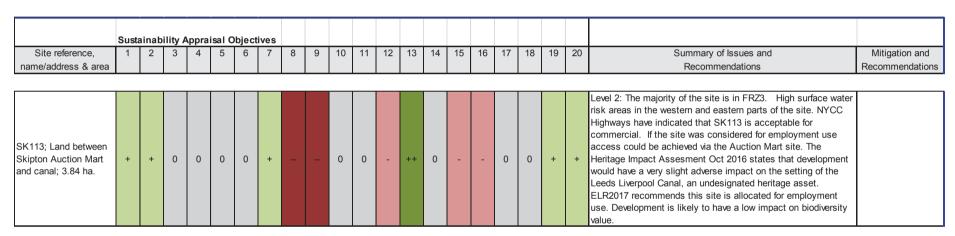
	Susta	ainab	ility A	Appra	isal C	bject	ives															
Site reference,	1	2	3	4	5	6	7	8	9	10	11	12	13	14	15	16	17	18	19	20	Summary of Issues and	Mitigation and
name/address & area																					Recommendations	Recommendations
SK098; Land South of Swimming Pool, Aireville Park; 0.312 ha.	0	0	+	+		0	0		-	0	-	-	++	-	0	+	+	0	+	+	Level 2: The site is viewed as assisting to extend and improve the sports and recreational facilities in Aireville Park. There is a medium and high risk surface to the west of the site. There is no access to an adopted highway. Development is likely to have a low impact on biodiversity value.	

Result: Site does not perform to an adequate standard in the Sustainability Analysis, and the site is not deemed sustainable in order to enter the **Pool of Sites**. The site presents an inadequate road access, which is a determining impediment to selection. Residential development of this site would not promote physical, mental and social health and wellbeing.

Settlement Name: Skipton

Site Number and Address: SK113; Land between Skipton Auction Mart and canal

Stage 1: Settlement Level Analysis (Sustainability Appraisal)



Result: Site does not perform to an adequate standard in the Sustainability Analysis, and the site is not deemed sustainable in order to enter the **Pool of Sites**. The majority of it is within Flood Zone Risk 3, which is a determining impediment to selection. In addition the Employment Land Review 2017 (ELR) recommends that this site should be considered for employment.

Settlement Name: Skipton

Site Number and Address: JN Bentley Ltd, Snaygill Industrial Estate, west of Keighley Road

Stage 1: Settlement Level Analysis (Sustainability Appraisal)

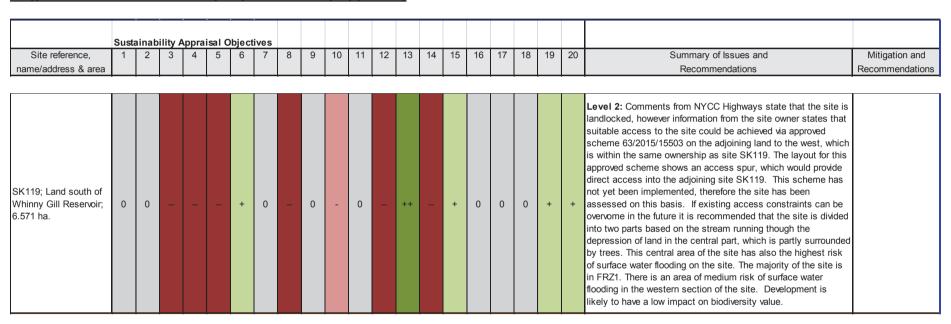
	Sust	ainab	ility A	Appra	isal O	bject	ives															
Site reference,	1	2	3	4	5	6	7	8	9	10	11	12	13	14	15	16	17	18	19	20	Summary of Issues and	Mitigation and
name/address & area																					Recommendations	Recommendations
SK118; JN Bentley Ltd, Snaygill Industrial Estate, west of Keighley Road; 0.792 ha.	+	+	0	0	0	0	+	+	+	0	+	0	++	0	+	+	+	0	+	+	Level 2: An employment use can be considered suitable in this existing industrial area. Acceptable access exists. ELR 2017 recommends this site is retained as employment use. Development is likely to have a low impact on biodiversity value.	

Result: Although the site performs to an adequate standard in the Sustainability Analysis, the site is not deemed suitable to enter the **Pool of Sites** because the ELR recommends that this site should be considered for employment.

Settlement Name: Skipton

Site Number and Address: Land south of Whinny Gill Reservoir

Stage 1: Settlement Level Analysis (Sustainability Appraisal)

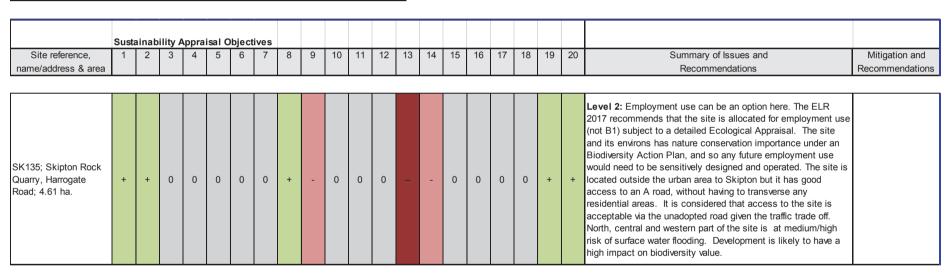


Result: Site does not perform to an adequate standard in the Sustainability Analysis, and the site is not deemed sustainable in order to enter the **Pool of Sites**. The site is a greenfield site which is currently not connected to the existing built form of Skipton and does not currently have a suitable access. It is an elevated site to the east of Skipton, which is characterised by open moorland. This site is remote from existing services within the town and therefore would not achieve the objectives of providing access for all to essential facilities, would not help to minimise air, noise and light pollution and impacts on climate change. Allocation of this site for residential use would have a significant negative effect in terms of protecting and enhancing the open countryside and the wider landscape. These are all factors in determining impediment to selection.

Settlement Name: Skipton

Site Number and Address: Skipton Rock Quarry, Harrogate Road

Stage 1: Settlement Level Analysis (Sustainability Appraisal)



Result: Although the site performs to an adequate standard in the Sustainability Analysis, the site is not deemed suitable to enter the **Pool of Sites** because the ELR recommends that this site should be considered for employment.

Settlement Name: Skipton

Site Number and Address: Land to east of canal and west of High Laithe Farm, Snaygill

Stage 1: Settlement Level Analysis (Sustainability Appraisal)

	Sust	ainab	ility A	Appra	isal C	Object	tives															
Site reference,	1	2	3	4	5	6	7	8	9	10	11	12	13	14	15	16	17	18	19	20		Mitigation and
name/address & area																					Recommendations	Recommendations
SK116; Land to east of canal and west of High Laithe Farm, Snaygill; 3.806 ha.	0	0	+	-	+	+	0	0	+	0	-	0	++	-	+	+	+	0	+	+	Level 2: The site itself has no direct connection/frontage to a highway maintainable at the public expense, is accessed via a track from the A6131 Keighley Road and crossed the canal using a narrow bridge. This would need a wider traffic assessment undertaking. Access to this site could be achieved via site SK101, located immediately to the north, however NYCC Residential Highway Design Guide recommends that sites yielding over 100 dwellings should preferably have two points of access. As the two sites would yield well over 100 dwellings it is considered that this site is constrined in terms of access. Opportunity for sustainable travel with the existing walkway by the canal. Flood zone 3a is adjacent to the western site boundary, along the canal. Area of medium risk of surface water flooding along the northern boundary of the site. Development is likely to have a low impact on biodiversity value.	

Result: Site performs satisfactorily in the Sustainability Analysis. The site is deemed sustainable in order to enter the **Pool of Sites** (with mitigation measures and recommendations). The site is a candidate for the Preferred Sites list for Skipton, subject to Stage 2 analysis below, and also a possible comparison of the site's merits with other sustainable sites in Skipton if a surplus of sites exists.

Stage 2: District Level Analysis

(I) Delivery of Affordable Housing

A. The site is likely to deliver 11 or more dwellings (irrespective of being in a designated rural area or not). Affordable housing on site is	Yes
obtained.	
B. The site is in a designated rural area, and is likely to deliver 6 or more dwellings. A financial contribution towards affordable housing is obtained.	
C. The site is unlikely to deliver affordable housing (either less than 11 dwellings is likely and the site is not in a designated rural area, or less than six dwellings is likely in a designated rural area).	

(II) Site Proximity to Designated Landscape Features

A.	Site is likely to have potential to harm the special qualities of the designated landscapes of the YDNP or the AONB, and any harm	No
	cannot be mitigated against.	
В.	The location of the site in the context of the settlement (i.e. north-west, central, south-east, etc.; this gives an indication of relative	South
	proximity to YDNP or AONB, whichever is the nearest).	

(III) Site Proximity to Designated Natural Environment Features

ite is likely to have potential to harm the special qualities of the designated landscapes of the SPA, SAC or Ramsar, and any harm annot be mitigated against.	No
he location of the site in the context of the settlement (i.e. north-west, central, south-east, etc.; this gives an indication of relative roximity to a SPA, SAC or Ramsar, whichever is the nearest).	South

A. The site lies in the outer Health & Safety Executive zone, or not in an HSE zone.

B. The site lies in the Health & Safety Executive middle zone.

C. The site lies in the Health & Safety Executive inner zone.

Result: The site passes all four District Level Analyses. After a comparison with other Pool of Site options in Skipton, the site is not considered suitable as one of the **Preferred Sites** in this settlement. Access to the site via site SK101, which adjoins the site to the north cannot be achieved as the NYCC Residential Highway Design Guide recommends that sites yielding over 100 dwellings should preferably have two points if access. As the two sites would yield well over 100 dwellings it is considered that this site is constrained in terms of access. There are sites closer to Skipton town centre that are preferred to meet the residual housing requirement for the town.

Settlement Name: Skipton

Site Number and Address: Land to east of Grassington Road, Skipton

Stage 1: Settlement Level Analysis (Sustainability Appraisal)

	Susta	ainal	oility	Appra	nisal C	Object	ives															
Site reference,	1	2	3	4	5	6	7	8	9	10	11	12	13	14	15	16	17	18	19	20	Summary of Issues and	Mitigation and
name/address & area																					Recommendations	Recommendations
SK137; Land to east of Grassington Road; 2.541ha	0	0	0	0	0	+	0	+	+	0	-	-	+	-	+	-	-	0	+	+	Level 3 (Pass): It is a greenfield site located on the edge of Skipton, within the Conservation Area. Site is within flood zone 1, however the southern part of the site is at high risk of surface water flooding. Safe access can be achieved to the site. Development is likely to have a low impact on biodiversity value.	

Result: Site performs satisfactorily in the Sustainability Analysis. The site is deemed sustainable in order to enter the **Pool of Sites** (with mitigation measures and recommendations). The site is a candidate for the Preferred Sites list for Skipton, subject to Stage 2 analysis below, and also a possible comparison of the site's merits with other sustainable sites in Skipton if a surplus of sites exists.

Stage 2: District Level Analysis

(I) Delivery of Affordable Housing

A.	The site is likely to deliver 11 or more dwellings (irrespective of being in a designated rural area or not). Affordable housing on site is obtained.	Yes
В.	The site is in a designated rural area, and is likely to deliver 6 or more dwellings. A financial contribution towards affordable housing is obtained.	
C.	The site is unlikely to deliver affordable housing (either less than 11 dwellings is likely and the site is not in a designated rural area, or	

less than six dwellings is likely in a designated rural area).

(II) Site Proximity to Designated Landscape Features

A. Site is likely to have potential to harm the special qualities of the designated landscapes of the YDNP or the AONB, and any harm cannot be mitigated against.	No
B. The location of the site in the context of the settlement (i.e. north-west, central, south-east, etc.; this gives an indication of relative	North
proximity to YDNP or AONB, whichever is the nearest).	

(III) Site Proximity to Designated Natural Environment Features

A.	Site is likely to have potential to harm the special qualities of the designated landscapes of the SPA, SAC or Ramsar, and any harm	No
	cannot be mitigated against.	
В.	The location of the site in the context of the settlement (i.e. north-west, central, south-east, etc.; this gives an indication of relative	North
	proximity to a SPA, SAC or Ramsar, whichever is the nearest).	

(IV) Site Position in relation to Health & Safety Executive (HSE) Zone

A. The site lies in the outer Health & Safety Executive zone, or not in an HSE zone.	Yes
B. The site lies in the Health & Safety Executive middle zone.	
C. The site lies in the Health & Safety Executive inner zone.	

Result: The site passes all four District Level Analyses. After a comparison with other Pool of Site options in Skipton, the site is not considered suitable as one of the **Preferred Sites** in this settlement. The site is proposed as a larger area of Local Green Space located to the north of Skipton (Land to north of Skipton, bounded to the north by Skipton Bypass, to the east by Embsay Road & The Bailey; and to the west by Grassington Road, Skipton).

Settlement Name: Skipton

Site Number and Address: Land west of Whinny Gill Road (garages)

Stage 1: Settlement Level Analysis (Sustainability Appraisal)



Result: Site performs satisfactorily in the Sustainability Analysis. The site is deemed sustainable in order to enter the **Pool of Sites** (with mitigation measures and recommendations). The site is a candidate for the Preferred Sites list for Skipton, subject to Stage 2 analysis below, and also a possible comparison of the site's merits with other sustainable sites in Skipton if a surplus of sites exists.

Stage 2: District Level Analysis

(I) Viability of Affordable Housing Provision

A. The site is likely to deliver 11 or more dwellings (irrespective of being in a designated rural area or not). Affordable housing on site is obtained.
 B. The site is in a designated rural area, and is likely to deliver 6 or more dwellings. A financial contribution towards affordable housing is obtained.

C.	The site is unlikely to deliver affordable housing (either less than 11 dwellings is likely and the site is not in a designated rural area, or	Yes
	less than six dwellings is likely in a designated rural area).	

(II) Site Proximity to Designated Landscape Features

	Site is likely to have potential to harm the special qualities of the designated landscapes of the YDNP or the AONB, and any harm cannot be mitigated against.	No
	The location of the site in the context of the settlement (i.e. north-west, central, south-east, etc.; this gives an indication of relative proximity to YDNP or AONB, whichever is the nearest).	East

(III) Site Proximity to Designated Natural Environment Features

Site is likely to have potential to harm the special qualities of the designated landscapes of the SPA, SAC or Ramsar, and any harm cannot be mitigated against.	No
The location of the site in the context of the settlement (i.e. north-west, central, south-east, etc.; this gives an indication of relative proximity to a SPA, SAC or Ramsar, whichever is the nearest).	East

(IV) Site Position in relation to Health & Safety Executive (HSE) Zone

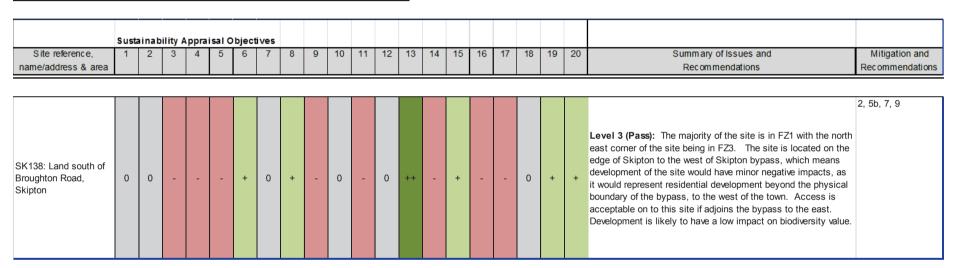
A. The site lies in the outer Health & Safety Executive zone, or not in an HSE zone.	Yes
B. The site lies in the Health & Safety Executive middle zone.	
C. The site lies in the Health & Safety Executive inner zone.	

Result: The site does not pass all four District Level Analyses, as given the site size it is unlikely to deliver affordable housing. Therefore the site is not considered suitable as one of the **Preferred Sites** in this settlement.

Settlement Name: Skipton

Site Number and Address: Land south of Broughton Road, Skipton

Stage 1: Settlement Level Analysis (Sustainability Appraisal)



Result: Site performs satisfactorily in the Sustainability Analysis. The site is deemed sustainable in order to enter the **Pool of Sites** (with mitigation measures and recommendations). The site is a candidate for the Preferred Sites list for Skipton, subject to Stage 2 analysis below, and also a possible comparison of the site's merits with other sustainable sites in Skipton if a surplus of sites exists.

Stage 2: District Level Analysis

(I) Viability of Affordable Housing Provision

F	A. The site is likely to deliver 11 or more dwellings (irrespective of being in a designated rural area or not). Affordable housing on site is	Yes
	obtained.	
E	3. The site is in a designated rural area, and is likely to deliver 6 or more dwellings. A financial contribution towards affordable housing is obtained.	
(The site is unlikely to deliver affordable housing (either less than 11 dwellings is likely and the site is not in a designated rural area, or less than six dwellings is likely in a designated rural area).	

(II) Site Proximity to Designated Landscape Features

A.	Site is likely to have potential to harm the special qualities of the designated landscapes of the YDNP or the AONB, and any harm	No
	cannot be mitigated against.	
B.	The location of the site in the context of the settlement (i.e. north-west, central, south-east, etc.; this gives an indication of relative	West
	proximity to YDNP or AONB, whichever is the nearest).	

(III) Site Proximity to Designated Natural Environment Features

A. Site is likely to have potential to harm the special qualities of the designated landscapes of the SPA, SAC or Ramsar, and any harm cannot be mitigated against.	No
B. The location of the site in the context of the settlement (i.e. north-west, central, south-east, etc.; this gives an indication of relative	West
proximity to a SPA, SAC or Ramsar, whichever is the nearest).	

A. The site lies in the outer Health & Safety Executive zone, or not in an HSE zone.

B. The site lies in the Health & Safety Executive middle zone.

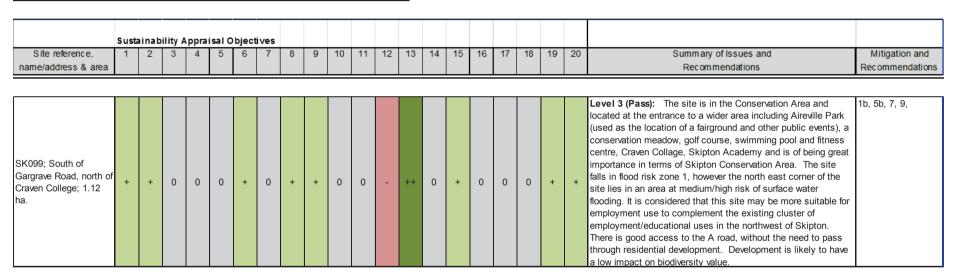
C. The site lies in the Health & Safety Executive inner zone.

Result: The site passes all four District Level Analyses. After a comparison with other Pool of Site options in Skipton, the site is not considered suitable as one of the Preferred Sites in this settlement. Residential development on this site would represent an extension beyond the physical boundary of Skipton bypass to the west of the town. The built up area of Skipton is enclosed within the boundary of the bypass to the north, west and southwest of Skipton. There are sites closer to Skipton town centre that are preferred to meet the residual housing requirement for the town.

Settlement Name: Skipton

Site Number and Address: South of Gargrave Road, north of Craven College

Stage 1: Settlement Level Analysis (Sustainability Appraisal)



Result: Site performs satisfactorily in the Sustainability Analysis. The site is deemed sustainable in order to enter the **Pool of Sites** (with mitigation measures and recommendations). The site is a candidate for the Preferred Sites list for Skipton, subject to Stage 2 analysis below, and also a possible comparison of the site's merits with other sustainable sites in Skipton if a surplus of sites exists.

Stage 2: District Level Analysis

(I) Viability of Affordable Housing Provision

A.	The site is likely to deliver 11 or more dwellings (irrespective of being in a designated rural area or not). Affordable housing on site is	Yes
	obtained.	
В.	The site is in a designated rural area, and is likely to deliver 6 or more dwellings. A financial contribution towards affordable housing is obtained.	
C.	The site is unlikely to deliver affordable housing (either less than 11 dwellings is likely and the site is not in a designated rural area, or less than six dwellings is likely in a designated rural area).	

(II) Site Proximity to Designated Landscape Features

А	A. Site is likely to have potential to harm the special qualities of the designated landscapes of the YDNP or the AONB, and any harm cannot be mitigated against.	No
В	3. The location of the site in the context of the settlement (i.e. north-west, central, south-east, etc.; this gives an indication of relative proximity to YDNP or AONB, whichever is the nearest).	North west

(III) Site Proximity to Designated Natural Environment Features

ſ	A.	Site is likely to have potential to harm the special qualities of the designated landscapes of the SPA, SAC or Ramsar, and any harm	No
		cannot be mitigated against.	
L			
	B.	The location of the site in the context of the settlement (i.e. north-west, central, south-east, etc.; this gives an indication of relative	North west
		proximity to a SPA, SAC or Ramsar, whichever is the nearest).	

A. The site lies in the outer Health & Safety Executive zone, or not in an HSE zone.	Yes
B. The site lies in the Health & Safety Executive middle zone.	

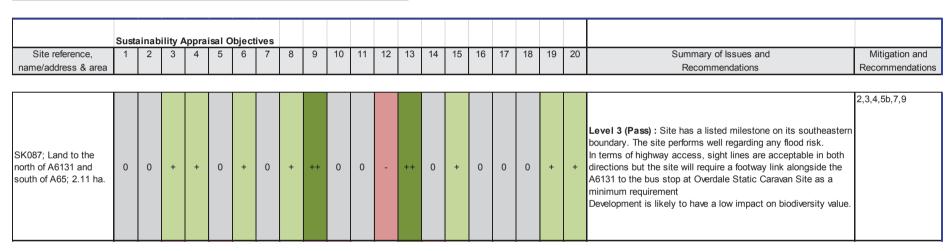
C. The site lies in the Health & Safety Executive inner zone.

Result: The site passes all four District Level Analyses. After a comparison with other Pool of Site options in Skipton, the site is not considered suitable as one of the **Preferred Sites** for residential development in this settlement. The site is of importance within Skipton Conservation Area. It is located at the entrance to a wider area including Aireville Park, a conservation meadow, golf course, swimming pool and fitness centre, Craven Collage, Skipton Academy. It is considered that this site may be more suitable for employment use to complement the existing cluster of employment/educational uses in the northwest of Skipton.

Settlement Name: Skipton

Site Number and Address: SK087; Land to north of A6131 and south of A65.

Stage 1: Settlement Level Analysis (Sustainability Appraisal)



Result: Site does not perform to an adequate standard in the Sustainability Analysis, and the site is not deemed sustainable in order to enter the **Pool of Sites**.

Stage 2: District Level Analysis

(I) Viability of Affordable Housing Provision

A.	The site is likely to deliver 11 or more dwellings (irrespective of being in a designated rural area or not). Affordable housing on site is	Yes
	obtained.	
В.	The site is in a designated rural area, and is likely to deliver 6 or more dwellings. A financial contribution towards affordable housing is obtained.	
C.	The site is unlikely to deliver affordable housing (either less than 11 dwellings is likely and the site is not in a designated rural area, or less than six dwellings is likely in a designated rural area).	

(II) Site Proximity to Designated Landscape Features

	Site is likely to have potential to harm the special qualities of the designated landscapes of the YDNP or the AONB, and any harm cannot be mitigated against.	No
В.	The location of the site in the context of the settlement (i.e. north-west, central, south-east, etc.; this gives an indication of relative proximity to YDNP or AONB, whichever is the nearest).	North

(III) Site Proximity to Designated Natural Environment Features

A. Site is likely to have potential to harm the special qualities of the designated landscapes of the SPA, SAC or Ramsar, and any has sanget be mitigated against	arm No
cannot be mitigated against.	
B. The location of the site in the context of the settlement (i.e. north-west, central, south-east, etc.; this gives an indication of relative proximity to a SPA, SAC or Ramsar, whichever is the nearest).	North

A. The site lies in the outer Health & Safety Executive zone, or not in an HSE zone.	Yes
B. The site lies in the Health & Safety Executive middle zone.	
C. The site lies in the Health & Safety Executive inner zone.	

Result: The site passes all four District Level Analyses. After a comparison with other Pool of Site options in Skipton, the site is considered suitable as one of the **Preferred Sites** in this settlement.

Narrative of Site Analysis

Site SK087 has numerous positive aspects which have determined the site's selection as a Preferred Site. The site is a greenfield site located to the north east of Skipton adjacent to an existing residential area known as Overdale Caravan Park. This site is separated from Overdale Caravan Park by a track running along the northern boundary of the site and opportunities exist for the links to be made to the existing PROW which runs along the track. The site is in close proximity to the YDNP boundary and a SINC. This site is a protected road approach under saved policy BE2: Protection of Road Approaches to Skipton, within the 1999 Craven adopted Local Plan. Part of the area protected as a road approach in the 1999 Local Plan is proposed as Local Green Space Designation (LGS) given the existing wildlife value of this site. The area of LGS designation is proposed immediately to the south, north east and west of the site.

An acceptable access can be achieved from Harrogate Road (A6131).

There may be areas of archaeological significance beneath the site, which subject to the outcomes of site investigations, may possibly reduce the site's area or instead require other suitable mitigation measures.

The net developable area of the site would form a smaller part of the site area submitted in the SHLAA.

Net Developable Area: 1.104 hectares (excludes the western tip of the SHLAA site)

Number of Dwellings Generated: 35 dwellings (1.104 hectares x 32 dwellings per hectare).

Development Principles:

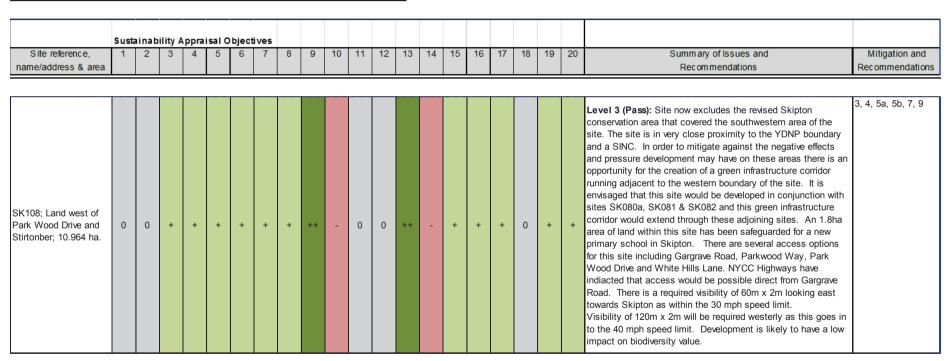
• A Flood Risk Assessment is required, as a fluvial and/or surface water hazard has been identified within part of the site area. Proposals for development on this site will incorporate Sustainable Urban Drainage Systems (SUDS), unless this is not possible or feasible;

- Development proposals will seek to maximise opportunities for links to be made to existing green infrastructure networks to the existing PROW which runs along the track located immediately to the north of the site. Landscaping along the northern boundary of the site to be provided to enhance the amenity of the PROW and to filter long distance views from the Yorkshire Dales National Park.
- A Landscape Visual Impact Assessment (LVIA) is required to assess the likely effects of change on the landscape as a result of the development, specifically on views into and out of the Yorkshire Dales National Park. The LVIA will help locate and design the development so that negative landscape effects are avoided, appropriately reduced or offset.
- The site is a greenfield site in a prominent position on the edge of Skipton, in relatively close proximity to the Yorkshire Dales National Park boundary. Development proposals will be carefully and sensitively designed to minimise visual impact on the character and appearance of the area, and include measures to minimise impacts on air quality, noise and light pollution.
- Dwellings on the southern boundary will be front-facing, but set back from the A6131 to maintain an attractive entrance to this north eastern part of the town;
- There is a requirement for a Biodiversity Appraisal to assess the existing ecological conditions on the site. This is to be accompanied by a standardised Biodiversity Mitigation Plan (BMP) which must cover matters of both habitat and protected species, with the aim that negative effects on biodiversity are avoided or suitably offset, and enhancement effects are implemented.
- Ground work assessment will be required as part of the on-site works to investigate areas thought to be of archaeological significance;
- Access to the site is to be gained from Harrogate Road (A6131) and a footway link alongside the A6131 to the bus stop at Overdale Static Caravan Site shall be provided.
- Development proposals for this site must accord with local plan policies ENV10, H2, INF3 and INF6 (which set out requirements for contributions towards affordable housing, education provision and sport, open space and recreation facilities) and all other relevant local plan policies.

Settlement Name: Skipton

Site Number and Address: Land west of Park Wood Drive and Stirtonber

Stage 1: Settlement Level Analysis (Sustainability Appraisal)



Result: Site performs satisfactorily in the Sustainability Analysis. The site is deemed sustainable in order to enter the **Pool of Sites** (with mitigation measures and recommendations). The site is a candidate for the Preferred Sites list for Skipton, subject to Stage 2 analysis below, and also a possible comparison of the site's merits with other sustainable sites in Skipton if a surplus of sites exists.

Stage 2: District Level Analysis

(I) Viability of Affordable Housing Provision

A. The site is likely to deliver 11 or more dwellings (irrespective of being in a designated rural area or not). Affordable housing on site is	Yes
obtained.	
B. The site is in a designated rural area, and is likely to deliver 6 or more dwellings. A financial contribution towards affordable housing obtained.	is
C. The site is unlikely to deliver affordable housing (either less than 11 dwellings is likely and the site is not in a designated rural area, o less than six dwellings is likely in a designated rural area).	f

(II) Site Proximity to Designated Landscape Features

Α	. Site is likely to have potential to harm the special qualities of the designated landscapes of the YDNP or the AONB, and any harm	No
	cannot be mitigated against.	
В	. The location of the site in the context of the settlement (i.e. north-west, central, south-east, etc.; this gives an indication of relative	North west
	proximity to YDNP or AONB, whichever is the nearest).	

(III) Site Proximity to Designated Natural Environment Features

Į.	A. Site is likely to have potential to harm the special qualities of the designated landscapes of the SPA, SAC or Ramsar, and any harm cannot be mitigated against.	No
E	B. The location of the site in the context of the settlement (i.e. north-west, central, south-east, etc.; this gives an indication of relative	North west
	proximity to a SPA, SAC or Ramsar, whichever is the nearest).	

(IV) Site Position in relation to Health & Safety Executive (HSE) Zone

A. The site lies in the outer Health & Safety Executive zone, or not in an HSE zone.	Yes
B. The site lies in the Health & Safety Executive middle zone.	
C. The site lies in the Health & Safety Executive inner zone.	

Result: The site passes all four District Level Analyses. After a comparison with other Pool of Site options in Skipton, the site is considered suitable as one of the **Preferred Sites** in this settlement.

Narrative of Site Analysis

Site SK108 has numerous positive aspects which have determined the site's selection as a Preferred Site. The site is a greenfield site situated to the west of Skipton adjacent to an existing residential area.

Sites SK080a, SK081, SK082 & SK108 (Land north of Gargrave Road and west of Park Wood Drive and Stirtonber, Skipton) are being considered together as a potential housing allocation. Site SK108 is centrally located within this group of sites. The site analysis set out below relates to all these sites.

An acceptable safe access can be achieved to the site. There are several access options for this site including Gargrave Road, Parkwood Way, Park Wood Drive and White Hills Lane. NYCC Highways have indicated that access would be possible direct from Gargrave Road. There is a required visibility of 60m x 2m looking east towards Skipton as within the 30 mph speed limit. Visibility of 120m x 2m will be required westerly as this goes in to the 40 mph speed limit.

NYCC Education have indicated that given the likely housing growth proposed there is a need for 1 or 2 new primary schools within Skipton, or significant expansion of existing primary schools and that a new school site might offer the opportunity to relocate an existing school, however this would require additional funding. It is considered that this group of sites provide a possible location for a new primary school in Skipton. NYCC have indicated that the land requirement for a new school is 1.8ha. An area of this size has been identified to the north west of the net development area of this group of sites.

The site is in very close proximity to the YDNP boundary and a SINC. In order to mitigate against the negative effects and pressure development may have on these areas there is an opportunity for the creation of a green infrastructure corridor within the site, along the western boundary of the site in order to provide a buffer to the SINC & the YDNP. Existing tree copses within the site should be protected through the creation of green infrastructure areas in the

centre and west of the site. The creation of these areas would mitigate against the negative effects and pressure development may have on this part of the site. These proposed areas of green infrastructure within the site would provide links to the existing PROW network to the north of this group of sites.

The southern portion of the site running parallel to Gargrave Road is recommended as a LGS designation.

There may be areas of archaeological significance beneath the site, which subject to the outcomes of site investigations, may possibly reduce the site's area or instead require other suitable mitigation measures.

Given the impact of development on the YDNP the SINC, the recommendation of part of this site as LGS designation and the proposed location for a new primary school a smaller part of the site area submitted to the SHLAA database can be utilised.

Net Developable Area: Sites SK080a, SK081, SK082 & SK108 are identified as a single preferred site as it is envisaged that they would be development in conjunction with each other. The total site allocation is 15.918ha. The net developable area of this group of sites is 10.119 hectares, which excludes 3.999ha of green infrastructure and 1.8ha of land for the provision of a new primary school.

Number of Dwellings Generated: 324 dwellings generated from sites SK081, SK082 & SK108.

Development Principles (relating to sites SK080a, SK081, SK082 & SK108 as a single preferred site allocation):

- An area of land (1.8ha) in the north east corner of the site is allocated for the provision of a new primary school.
- The site is a greenfield site in a prominent position on the edge of Skipton, in relatively close proximity to the Yorkshire Dales National Park boundary and a SINC. Development proposals for this site will incorporate a green infrastructure corridor along the entire western boundary of the site to provide landscape mitigation for the YDNP and SINC and provide a new PROW connection with the existing residential area at Rockwood, Aireville Park and the Railway Station beyond.
- The two existing tree copses in the south east of the site will be protected as areas of green infrastructure. These areas will be retained and improved through suitable management in order to retain existing wooded areas within the site and along the Gargrave Road approach into Skipton.
- Landscaping will be provided along the eastern boundary in order to lessen the impact of development on existing residents on the Rockwood Estate, and to provide opportunities for pedestrian links to the existing PROW network.

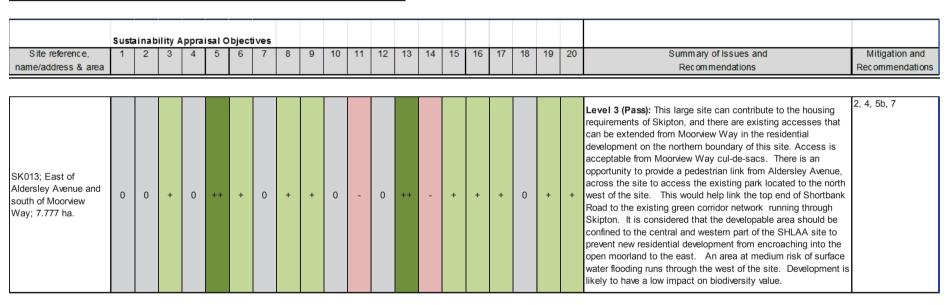
- Development proposals on this site will incorporate the maintenance and restoration of the existing stone boundary walls and tree copses on the site in order to retain the existing landscape character of the site.
- An area of land (3.999ha) to the south of the site adjacent to Gargrave Road is proposed as a Local Green Space designation (LGS) in Policy ENV10, therefore any proposed development scheme will be designed to ensure that this area of land is retained as open land and that development proposals comply with the provisions of Policy ENV10.
- The siting and design of development on the site to conserve the setting of the Skipton conservation area, which adjoins the site to the south and south west of the site.
- Proposals must demonstrate that development along the south west edge of the site would not have an urbanising effect on the setting of the Skipton conservation area by retaining the existing open aspect of the area proposed as LGS, immediately south of the site.
- Ground work assessment will be required as part of the on-site works to investigate areas thought to be of archaeological significance;
- The site is a greenfield site in a prominent position on the edge of Skipton. Development proposals will be carefully and sensitively designed to minimise visual impact on the character and appearance of the area, and include measures to minimise impacts on air quality, noise and light pollution.
- There are several access options for this site including Gargrave Road, Parkwood Way, Park Wood Drive and White Hills Lane. A Traffic Impact Assessment will be required.
- A Flood Risk Assessment is required. Proposals for development on this site should incorporate Sustainable Urban Drainage Systems (SUDS), unless this is not possible or feasible
- A Landscape Visual Impact Assessment (LVIA) is required to assess the likely effects of change on the landscape as a result of the development, specifically on views into and out of the Yorkshire Dales National Park. The LVIA will help locate and design the development so that negative landscape effects are avoided, appropriately reduced or offset.
- There is a requirement for a Biodiversity Appraisal to assess the existing ecological conditions on the site, including biodiversity within the adjoining SINC. This is to be accompanied by a standardised Biodiversity Mitigation Plan (BMP) which must cover matters of both habitat and protected species, with the aim that negative effects on biodiversity are avoided or suitably offset, and enhancement effects are implemented.

- Before any development takes place, a comprehensive Masterplan for the site, including the incorporation of the development and design principles detailed above, shall be produced in collaboration with, and to the satisfaction of, the local planning authority and other key stakeholders. Development proposals will be expected to accord with the principles of the Masterplan.
- Development proposals for this site must accord with local plan policies H2, INF3 and INF6 (which set out requirements for contributions towards affordable housing, education provision and sport, open space and recreation facilities) and all other relevant local plan policies.

Settlement Name: Skipton

Site Number and Address: East of Aldersley Avenue and south of Moorview Way

Stage 1: Settlement Level Analysis (Sustainability Appraisal)



Result: Site performs satisfactorily in the Sustainability Analysis. The site is deemed sustainable in order to enter the **Pool of Sites** (with mitigation measures and recommendations). The site is a candidate for the Preferred Sites list for Skipton, subject to Stage 2 analysis below, and also a possible comparison of the site's merits with other sustainable sites in Skipton if a surplus of sites exists.

Stage 2: District Level Analysis

(I) Viability of Affordable Housing Provision

A. The site is likely to deliver 11 or more dwellings (irrespective of being in a designated rural area or not). Affordable housing on site is	Yes
obtained.	
B. The site is in a designated rural area, and is likely to deliver 6 or more dwellings. A financial contribution towards affordable housing is obtained.	
C. The site is unlikely to deliver affordable housing (either less than 11 dwellings is likely and the site is not in a designated rural area, or less than six dwellings is likely in a designated rural area).	_

(II) Site Proximity to Designated Landscape Features

A. Site is likely to have potential to harm the special qualities of the designated landscapes of the YDNP or the AONB, and any harm cannot be mitigated against.	No
3. The location of the site in the context of the settlement (i.e. north-west, central, south-east, etc.; this gives an indication of relative proximity to YDNP or AONB, whichever is the nearest).	East

(III) Site Proximity to Designated Natural Environment Features

A. Site is likely to have potential to harm the special qualities of the designated landscap	pes of the SPA, SAC or Ramsar, and any harm	No
cannot be mitigated against.		
B. The location of the site in the context of the settlement (i.e. north-west, central, south-e proximity to a SPA, SAC or Ramsar, whichever is the nearest).	east, etc.; this gives an indication of relative	East

A. The site lies in the outer Health & Safety Executive zone, or not in an HSE zone.	Yes
B. The site lies in the Health & Safety Executive middle zone.	

C. The site lies in the Health & Safety Executive inner zone.

Result: The site passes all four District Level Analyses. After a comparison with other Pool of Site options in Skipton, the site is considered suitable as one of the **Preferred Sites** in this settlement. The site passes all four Macro Level Analyses. After a comparison with other Pool of Site options in Skipton, the site is considered suitable as one of the **Preferred Sites** in this settlement.

Narrative of Site Analysis

Site SK013 has numerous positive aspects which have determined the site's selection as a Preferred Site. The site is situated adjacent to the edge of an existing residential area of Skipton. The site has an existing, safe access with good sightlines available. The site is located to the east of Skipton, however it is considered that development of the site for residential or mixed uses would not have a negative impact on the nearby the National Park, SPA, SAC or Ramsar sites. The site is not located in or near HSE zones in the district.

There is an opportunity to create green infrastructure within the overall site boundary in the and south east of the site to provide a buffer to the open moorland to the south and east. The provision of an area of green infrastructure in the west of the site would provide an opportunity to create a connection with the existing residential area at Aldersley Avenue and the play park to the north west of the site. This would help link the top end of Shortbank Road to the existing green corridor network running through Skipton. It is considered therefore that the net developable area should be confined to the central and western part of the SHLAA site to prevent new residential development from encroaching into the open moorland to the east.

There may be areas of archaeological significance beneath the site, which subject to the outcomes of site investigations, may possibly reduce the site's area or instead require other suitable mitigation measures.

Net Developable Area: 3.112 hectares

Number of Dwellings Generated: 100 dwellings (3.112 hectares x 32 dwellings per hectare).

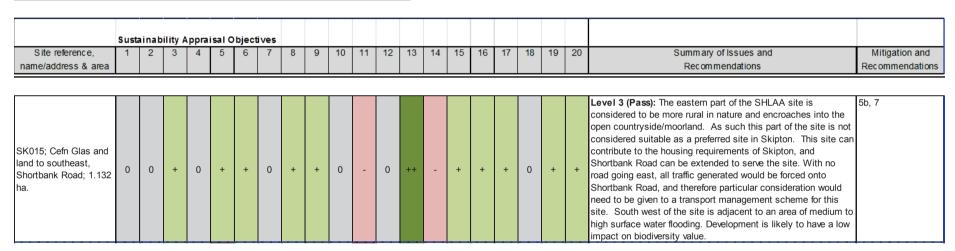
Development Principles:

- Ground work assessment will be required as part of the on-site works to investigate areas thought to be of archaeological significance;
- Development proposals for this site will incorporate green infrastructure in the west, south and south east of the site to provide a buffer to the open moorland to the south and east, enhance biodiversity and provide a new PROW connection with the existing residential area at Aldersley Avenue and the play park to the north west of the site.
- A Flood Risk Assessment is required, as a fluvial and/or surface water hazard has been identified within part of the site area. Proposals for development on this site will incorporate Sustainable Urban Drainage Systems (SUDS), unless this is not possible or feasible;
- The site is in a prominent location on the edge of Skipton. Development proposals will be carefully and sensitively designed to minimise visual impact on the character and appearance of the area, and include measures to minimise impacts on air quality, noise and light pollution.
- Access to the site is to be gained from Moorview Way. A traffic impact assessment will be required.
- A Landscape Visual Impact Assessment (LVIA) is required to assess the likely effects of change on the landscape as a result of the development, specifically on views into and out of the Yorkshire Dales National Park. The LVIA will help locate and design the development so that negative landscape effects are avoided, appropriately reduced or offset
- Development proposals for this site must accord with local plan policies H2, INF3 and INF6 (which set out requirements for contributions towards affordable housing, education provision and sport, open space and recreation facilities) and all other relevant local plan policies.

Settlement Name: Skipton

Site Number and Address: Cefn Glas and land to southeast, Shortbank Road

Stage 1: Settlement Level Analysis (Sustainability Appraisal)



Result: Site performs satisfactorily in the Sustainability Analysis. The site is deemed sustainable in order to enter the **Pool of Sites** (with mitigation measures and recommendations). The site is a candidate for the Preferred Sites list for Skipton, subject to Stage 2 analysis below, and also a possible comparison of the site's merits with other sustainable sites in Skipton if a surplus of sites exists.

Stage 2: District Level Analysis

(I) Viability of Affordable Housing Provision

A.	The site is likely to deliver 11 or more dwellings (irrespective of being in a designated rural area or not). Affordable housing on site is	Yes
	obtained.	
B.	The site is in a designated rural area, and is likely to deliver 6 or more dwellings. A financial contribution towards affordable housing is obtained.	
C.	The site is unlikely to deliver affordable housing (either less than 11 dwellings is likely and the site is not in a designated rural area, or less than six dwellings is likely in a designated rural area).	

(II) Site Proximity to Designated Landscape Features

A.	. Site is likely to have potential to harm the special qualities of the designated landscapes of the YDNP or the AONB, and any harm cannot be mitigated against.	No
В.	. The location of the site in the context of the settlement (i.e. north-west, central, south-east, etc.; this gives an indication of relative proximity to YDNP or AONB, whichever is the nearest).	East

(III) Site Proximity to Designated Natural Environment Features

A.	Site is likely to have potential to harm the special qualities of the designated landscapes of the SPA, SAC or Ramsar, and any harm	No
	cannot be mitigated against.	
В.	The location of the site in the context of the settlement (i.e. north-west, central, south-east, etc.; this gives an indication of relative	East
	proximity to a SPA, SAC or Ramsar, whichever is the nearest).	

A. The site lies in the outer Health & Safety Executive zone, or not in an HSE zone.	Yes
B. The site lies in the Health & Safety Executive middle zone.	
C. The site lies in the Health & Safety Executive inner zone.	

Result: The site passes all four District Level Analyses. After a comparison with other Pool of Site options in Skipton, part of the site relating to the dwelling known as Cefn Glas and residential curtilage is considered suitable as one of the **Preferred Sites** in this settlement as this part of the site is considered to be in line with the existing built form of this part of Skipton. The eastern part of the SHLAA site is considered to be more rural in nature and encroaches into the open countryside/moorland. As such this part of the site is not considered suitable as a preferred site in Skipton. The preferred site is likely to deliver 11 or more dwellings and therefore ensuring the provision of affordable housing.

There may be areas of archaeological significance beneath the site, which subject to the outcomes of site investigations, may possibly reduce the site's area or instead require other suitable mitigation measures.

Net Developable Area: 0.442 hectares (part of available SHLAA site).

Number of Dwellings Generated: 14 dwellings (0.442 hectares x 32 dwellings per hectare).

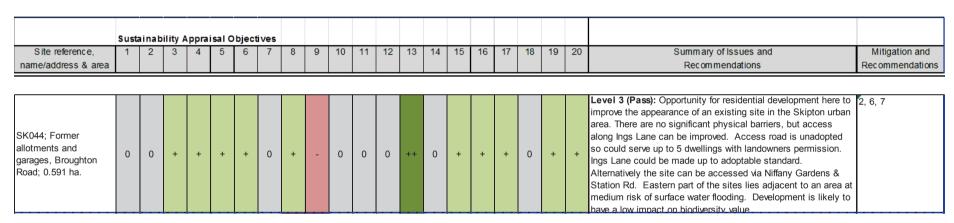
Development Principles:

- Ground work assessment will be required as part of the on-site works to investigate areas thought to be of archaeological significance;
- The site is in a prominent position on the edge of Skipton. Development proposals will be carefully and sensitively designed to minimise visual impact on the character and appearance of the area, and include measures to minimise impacts on air quality, noise and light pollution.
- A Landscape Visual Impact Assessment (LVIA) is required to assess the likely effects of change on the landscape as a result of the development, specifically on views into and out of the Yorkshire Dales National Park. The LVIA will help locate and design the development so that negative landscape effects are avoided, appropriately reduced or offset
- Access to the site is to be gained from Shortbank Road.
- Development proposals for this site must accord with local plan policies H2 and INF3 (which set out requirements for contributions towards affordable housing and sport, open space and recreation facilities) and all other relevant local plan policies.

Settlement Name: Skipton

Site Number and Address: Former allotments and garages, Broughton Road;

Stage 1: Settlement Level Analysis (Sustainability Appraisal)



Result: Site performs satisfactorily in the Sustainability Analysis. The site is deemed sustainable in order to enter the **Pool of Sites** (with mitigation measures and recommendations). The site is a candidate for the Preferred Sites list for Skipton, subject to Stage 2 analysis below, and also a possible comparison of the site's merits with other sustainable sites in Skipton if a surplus of sites exists.

Stage 2: District Level Analysis

(I) Viability of Affordable Housing Provision

A. The site is likely to deliver 11 or more dwellings (irrespective of being in a designated rural area or not). Affordable housing on site is Yes

	obtained.	
В.	The site is in a designated rural area, and is likely to deliver 6 or more dwellings. A financial contribution towards affordable housing is obtained.	
C.	The site is unlikely to deliver affordable housing (either less than 11 dwellings is likely and the site is not in a designated rural area, or	
	less than six dwellings is likely in a designated rural area).	

(II) Site Proximity to Designated Landscape Features

A.	Site is likely to have potential to harm the special qualities of the designated landscapes of the YDNP or the AONB, and any harm cannot be mitigated against.	No
В.	,,,	Central
	proximity to YDNP or AONB, whichever is the nearest).	

(III) Site Proximity to Designated Natural Environment Features

A. Site is likely to have potential to harm the special qualities of the designated landscapes of the SPA, SAC or Ramsar, and any harm cannot be mitigated against.	No
B. The location of the site in the context of the settlement (i.e. north-west, central, south-east, etc.; this gives an indication of relative proximity to a SPA, SAC or Ramsar, whichever is the nearest).	Central

A. The site lies in the outer Health & Safety Executive zone, or not in an HSE zone.	Yes
B. The site lies in the Health & Safety Executive middle zone.	
C. The site lies in the Health & Safety Executive inner zone.	

Result: The site passes all four District Level Analyses. After a comparison with other Pool of Site options in Skipton, the site is considered suitable as one of the **Preferred Sites** in this settlement.

Narrative of Site Analysis

Site SK044 has numerous positive aspects which have determined the site's selection as a Preferred Site. The site is situated in the centre of Skipton's built up area, which allows easier access to the town's services, and hence improving connectivity and reducing the need for travel. The site has an existing, safe access from Niffany Gardens and Station Road. If access is from the un-adopted Ings Lane, only up to 5 dwellings can be served from this access point. The site has formally been used for garaging and as allotments therefore part of the site is brownfield site which is suitable for development. As the site is in the central area of the existing built up settlement, it also performs favourably regarding a likely low level of potential impact on the nearby National Park boundary. The site is also not in the north or north-east of the settlement, closest to the National Park's boundary. The whole of the site area submitted to the SHLAA database can be utilised.

Net Developable Area: 0.591 hectares (all of available SHLAA site).

Number of Dwellings Generated: 19 dwellings (0.591 hectares x 32 dwellings per hectare).

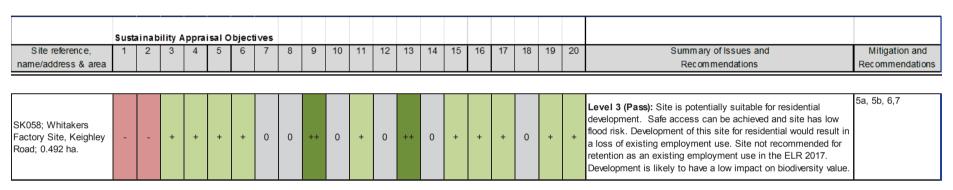
Development Principles:

- A Flood Risk Assessment is required, as a fluvial and/or surface water hazard has been identified within part of the site area. Proposals for development on this site will incorporate Sustainable Urban Drainage Systems (SUDS), unless this is not possible or feasible;
- Air quality, noise pollution and/or light pollution measures to be included in the design and layout of the scheme on the site;
- The site is a town centre site with very good accessibility to key services and public transport. Proposals for development will therefore maximise the opportunities for future occupiers to walk or cycle to most key services rather than using a private vehicle;
- Access to the site is to be gained from Niffany Gardens & Station Road.
- Development proposals for this site must accord with local plan policies H2, INF3 and INF6 (which set out requirements for contributions towards affordable housing, education provision and sport, open space and recreation facilities) and all other relevant local plan policies.

Settlement Name: Skipton

Site Number and Address: Whitakers Chocolate Factory Site, Keighley Road

Stage 1: Settlement Level Analysis (Sustainability Appraisal)



Result: Site performs satisfactorily in the Sustainability Analysis. The site is deemed sustainable in order to enter the **Pool of Sites** (with mitigation measures and recommendations). The site is a candidate for the Preferred Sites list for Skipton, subject to Stage 2 analysis below, and also a possible comparison of the site's merits with other sustainable sites in Skipton if a surplus of sites exists.

Stage 2: District Level Analysis

(I) Viability of Affordable Housing Provision

	A.	The site is likely to deliver 11 or more dwellings (irrespective of being in a designated rural area or not). Affordable housing on site is obtained.	Yes
Ī	В.	The site is in a designated rural area, and is likely to deliver 6 or more dwellings. A financial contribution towards affordable housing is	

obtained.	
C. The site is unlikely to deliver affordable housing (either less than 11 dwellings is likely and the site is not in a designated rural area, or	
less than six dwellings is likely in a designated rural area).	

(II) Site Proximity to Designated Landscape Features

	A. Site is likely to have potential to harm the special qualities of the designated landscapes cannot be mitigated against.	s of the YDNP or the AONB, and any harm	No
-	B. The location of the site in the context of the settlement (i.e. north-west, central, south-east proximity to YDNP or AONB, whichever is the nearest).	, etc.; this gives an indication of relative	Central

(III) Site Proximity to Designated Natural Environment Features

A.	Site is likely to have potential to harm the special qualities of the designated landscapes of the SPA, SAC or Ramsar, and any harm cannot be mitigated against.	No
В.	The location of the site in the context of the settlement (i.e. north-west, central, south-east, etc.; this gives an indication of relative	Central
	proximity to a SPA, SAC or Ramsar, whichever is the nearest).	

(IV) Site Position in relation to Health & Safety Executive (HSE) Zone

A. The site lies in the outer Health & Safety Executive zone, or not in an HSE zone.	Yes
B. The site lies in the Health & Safety Executive middle zone.	
C. The site lies in the Health & Safety Executive inner zone.	

Result: The site passes all four District Level Analyses. After a comparison with other Pool of Site options in Skipton, the site is considered suitable as one of the **Preferred Sites** in this settlement.

Narrative of Site Analysis

Site SK058 has numerous positive aspects which have determined the site's selection as a Preferred Site. The main negative aspect of identifying this site as a preferred site is the potential loss of existing employment land (Whitakers Chocolate Ltd), however the last Land Availability Questionnaire indicates that the site is still available for residential development. The site is a brownfield field site situated in the centre of Skipton's built up area, which allows easier access to the town's services, and hence improving connectivity and reducing the need for travel. The site has an existing, safe access. As the site is in the central area of the existing built up settlement, it also performs favourably regarding a likely low level of potential impact on the nearby National Park boundary. The site is also not in the north or north-east of the settlement, closest to the National Park's boundary.

There may be areas of archaeological significance beneath the site, which subject to the outcomes of site investigations, may possibly reduce the site's area or instead require other suitable mitigation measures. The whole of the site area submitted to the SHLAA database can be utilised.

Net Developable Area: 0.492 hectares (all of available SHLAA site).

Number of Dwellings Generated: 16 dwellings (0.492 hectares x 32 dwellings per hectare).

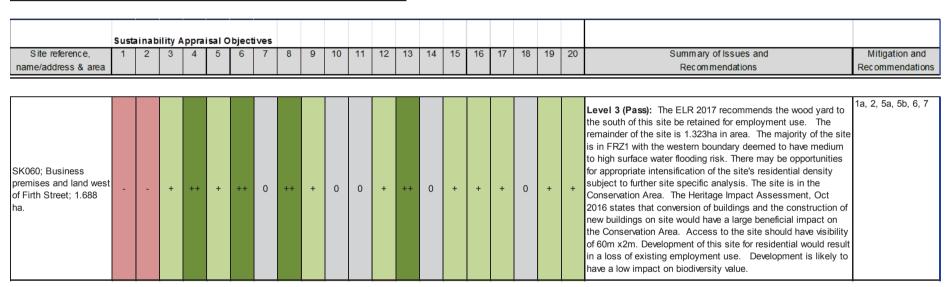
Development Principles:

- Proposals for the redevelopment of this site will conserve the character and appearance of this part of the Skipton Conservation Area. Any
 proposals for the demolition of the existing building will retain and convert the two villa- style houses, retain the boundary walls on Upper Union
 Street, and will not exceed the scale and massing of the existing buildings.
- Ground work assessment will be required as part of the on-site works to investigate areas thought to be of archaeological significance.
- The site is a town centre site with very good accessibility to key services and public transport. Proposals for development will therefore maximise the opportunities for future occupiers to walk or cycle to most key services rather than using a private vehicle.
- Air quality, noise pollution and/or light pollution measures to be included in the design and design and layout of the scheme on the site;
- Access to the site is to be gained from Keighley Road.
- Development proposals for this site must accord with local plan policies H2, INF3 and INF6 (which set out requirements for contributions towards affordable housing, education provision and sport, open space and recreation facilities) and all other relevant local plan policies.

Settlement Name: Skipton

Site Number and Address: Business premises and land west of Firth Street

Stage 1: Settlement Level Analysis (Sustainability Appraisal)



Result: Site performs satisfactorily in the Sustainability Analysis. The site is deemed sustainable in order to enter the **Pool of Sites** (with mitigation measures and recommendations). The site is a candidate for the Preferred Sites list for Skipton, subject to Stage 2 analysis below, and also a possible comparison of the site's merits with other sustainable sites in Skipton if a surplus of sites exists.

Stage 2: District Level Analysis

(I) Viability of Affordable Housing Provision

Α.	The site is likely to deliver 11 or more dwellings (irrespective of being in a designated rural area or not). Affordable housing on site is	Yes
	obtained.	
В.	The site is in a designated rural area, and is likely to deliver 6 or more dwellings. A financial contribution towards affordable housing is obtained.	
C.	The site is unlikely to deliver affordable housing (either less than 11 dwellings is likely and the site is not in a designated rural area, or less than six dwellings is likely in a designated rural area).	

(II) Site Proximity to Designated Landscape Features

A.	Site is likely to have potential to harm the special qualities of the designated landscapes of the YDNP or the AONB, and any harm	No
	cannot be mitigated against.	
B.	The location of the site in the context of the settlement (i.e. north-west, central, south-east, etc.; this gives an indication of relative	Central
	proximity to YDNP or AONB, whichever is the nearest).	

(III) Site Proximity to Designated Natural Environment Features

A. Site is likely to have potential to harm the special qualities of the designated landscapes of the SPA, SAC or Ramsar, and any har cannot be mitigated against.	m No
B. The location of the site in the context of the settlement (i.e. north-west, central, south-east, etc.; this gives an indication of relative	Central
proximity to a SPA, SAC or Ramsar, whichever is the nearest).	

(IV) Site Position in relation to Health & Safety Executive (HSE) Zone

A. The site lies in the outer Health & Safety Executive zone, or not in an HSE zone.	Yes
B. The site lies in the Health & Safety Executive middle zone.	
C. The site lies in the Health & Safety Executive inner zone.	

Result: The site passes all four District Level Analyses. After a comparison with other Pool of Site options in Skipton, the site is considered suitable as one of the **Preferred Sites** in this settlement.

Narrative of Site Analysis

Site SK060 has numerous positive aspects which have determined the site's selection as a Preferred Site. The main negative aspect of identifying this site as a preferred site is the potential loss of existing employment land (Merritt & Fryers Ltd), however the last Land Availability Questionnaire indicates that the site is still available for residential development. The site is a brownfield field site situated in the centre of Skipton's built up area, which allows easier access to the town's services, and hence improving connectivity and reducing the need for travel. The site has an existing, safe access. As the site is in the central area of the existing built up settlement, it also performs favourably regarding a likely low level of potential impact on the nearby National Park boundary. The site is also not in the north or north-east of the settlement, closest to the National Park's boundary.

There may be areas of archaeological significance beneath the site, which subject to the outcomes of site investigations, may possibly reduce the site's area or instead require other suitable mitigation measures. The Employment Land Review 2017 (ELR) recommends that the wood yard to the south of this site be retained for employment use, therefore 1.323ha of the site area submitted to the SHLAA database can be utilised.

Net Developable Area: 1.323 hectares (all of available SHLAA site).

Number of Dwellings Generated: It is considered that this large brownfield site located within the centre of Skipton has potential to provide new dwellings from both new build and conversion. As such a higher density of 32 dwellings per hectare can be achieved. In order to calculate the a realistic possible yield from this site planning permissions for new build residential development on land to the north of Firth Street Mill and the conversion of Firth Street Mill have been looked at. The scheme with consent for residential new build on this site (Sackville Mills) to the north of site SK060 is at a density of 82 dwellings per hectare. The Firth Street Mill conversion scheme is at a density of 250 dwellings per hectare. It is considered that the existing three storey stone building on the site (measuring approximately 0.094ha) has potential for conversion. If this building was converted at a density of 250 dwellings per hectare the building would yield 23 units. If the remainder of the site (1.22ha) was developed at 82 dwellings per hectare, this part of the site could yield 100 units. Given this context it is considered that site SK060 could yield a minimum of 123 dwellings.

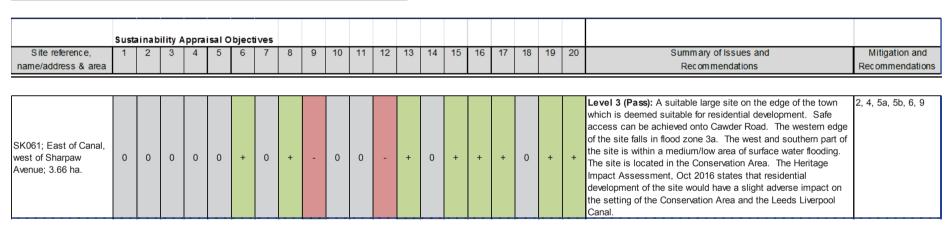
Development Principles:

- Proposals for the redevelopment of this site will conserve the character and appearance of this part of the Skipton Conservation Area. The historic Mill Buildings identified in the Heritage Impact Assessments will be retained and converted as will the stone boundary wall along Firth Street;
- Ground work assessment will be required as part of the on-site works to investigate areas thought to be of archaeological significance;
- A Flood Risk Assessment is required, as a fluvial and/or surface water hazard has been identified within part of the site area. Proposals for development on this site will incorporate Sustainable Urban Drainage Systems (SUDS), unless this is not possible or feasible;
- Air quality, noise pollution and/or light pollution measures to be included in the design and layout of the scheme on the site;
- A Traffic Impact Assessment will be required;
- The site is a town centre site with very good accessibility to key services and public transport. Proposals for development will therefore maximise the opportunities for future occupiers to walk or cycle to most key services rather than using a private vehicle;
- Access to the site is to be gained from Firth Street;
- Connectivity of the canal corridor for wildlife will be enhanced through the use of sensitive planting and low level lighting within any proposed scheme;
- Development proposals for this site must accord with local plan policies H2, INF3 and INF6 (which set out requirements for contributions towards affordable housing, education provision and sport, open space and recreation facilities) and all other relevant local plan policies.

Settlement Name: Skipton

Site Number and Address: East of Canal, west of Sharpaw Avenue

Stage 1: Settlement Level Analysis (Sustainability Appraisal)



Result: Site performs satisfactorily in the Sustainability Analysis. The site is deemed sustainable in order to enter the **Pool of Sites** (with mitigation measures and recommendations). The site is a candidate for the Preferred Sites list for Skipton, subject to Stage 2 analysis below, and also a possible comparison of the site's merits with other sustainable sites in Skipton if a surplus of sites exists.

Stage 2: District Level Analysis

(I) Viability of Affordable Housing Provision

A. The site is likely to deliver 11 or more dwellings (irrespective of being in a designated rural area or not). Affordable housing on site is Yes

	obtained.	
В.	The site is in a designated rural area, and is likely to deliver 6 or more dwellings. A financial contribution towards affordable housing is obtained.	
C.	The site is unlikely to deliver affordable housing (either less than 11 dwellings is likely and the site is not in a designated rural area, or	
	less than six dwellings is likely in a designated rural area).	

(II) Site Proximity to Designated Landscape Features

A. Site is likely to have potential to harm the special qualities of the designated landscapes of the cannot be mitigated against.	the AONB, and any harm No
B. The location of the site in the context of the settlement (i.e. north-west, central, south-east, etc.; proximity to YDNP or AONB, whichever is the nearest).	n indication of relative South

(III) Site Proximity to Designated Natural Environment Features

А	A. Site is likely to have potential to harm the special qualities of the designated landscapes of the SPA, SAC or Ramsar, and any harm cannot be mitigated against.	No
В	3. The location of the site in the context of the settlement (i.e. north-west, central, south-east, etc.; this gives an indication of relative	South
	proximity to a SPA, SAC or Ramsar, whichever is the nearest).	

(IV) Site Position in relation to Health & Safety Executive (HSE) Zone

A. The site lies in the outer Health & Safety Executive zone, or not in an HSE zone.	Yes
B. The site lies in the Health & Safety Executive middle zone.	
C. The site lies in the Health & Safety Executive inner zone.	

Result: The site passes all four District Level Analyses. After a comparison with other Pool of Site options in Skipton, the site is considered suitable as one of the **Preferred Sites** in this settlement.

Narrative of Site Analysis

Site SK061 has numerous positive aspects which have determined the site's selection as a Preferred Site. The site is situated south of the centre of Skipton's built up area, which allows easier access to the town's services, and hence improving connectivity and reducing the need for travel. Safe access can be achieved onto Cawder Lane. Access to Keighley Road from Cawder Lane is via the existing Horse Close Bridge, which is currently restricted in terms of width. It would therefore be recommended that a bridge be built/widened to serve the new housing. As the site is slightly south of central Skipton, it also performs favourably regarding a likely low level of potential impact on the nearby National Park boundary. The site is also not in the north or north-east of the settlement, closest to the National Park's boundary.

Development on this site should be set back from the Leeds Liverpool Canal to mirror the existing residential development located immediately to the north of the site. This set back area would then provide an area of green infrastructure within the site.

There may be areas of archaeological significance beneath the site, which subject to the outcomes of site investigations, may possibly reduce the site's area or instead require other suitable mitigation measures. Otherwise, the whole of the site area submitted to the SHLAA database can be utilised.

Net Developable Area: 2.781 hectares

Number of Dwellings Generated: 89 dwellings (2.781 hectares x 32 dwellings per hectare).

Development Principles:

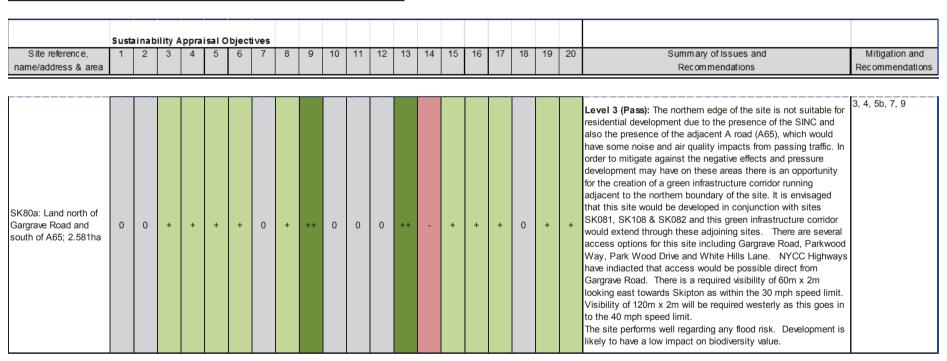
- Siting and design of development on the site to conserve the setting of the conservation area, which adjoins the western boundary of the site and includes the Leeds & Liverpool Canal corridor.
- Ground work assessment will be required as part of the on-site works to investigate areas thought to be of archaeological significance;
- Development on this site should be set back from the Leeds & Liverpool Canal to mirror the residential development located immediately to the north of the site and to provide an area of green infrastructure within the site;

- A PROW will be created along the proposed green infrastructure corridor to promote short walks for exercise and recreation, and to provide pedestrian links from the site to the surrounding footpath network;
- The site is a town centre site with very good accessibility to key services and public transport. Proposals for development will therefore maximise the opportunities for future occupiers to walk or cycle to most key services rather than using a private vehicle;
- A Flood Risk Assessment is required, as a fluvial and/or surface water hazard has been identified within part of the site area. Proposals for development on this site will incorporate Sustainable Urban Drainage Systems (SUDS), unless this is not possible or feasible;
- The site is in a prominent location. Development proposals will be carefully and sensitively designed to minimise visual impact on the character and appearance of the area, and include measures to minimise impacts on air quality, noise and light pollution;
- Access to the site is to be gained from Cawder Lane. Access to Keighley Road from Cawder Lane is via the existing Horse Close Bridge, which is currently restricted in terms of width. Development proposals for the site will therefore demonstrate how access to the site via Horse Close Bridge can be improved (by either widening the existing bridge or the provision of a new bridge) to serve the new housing. A traffic impact assessment will be required;
- Connectivity of the canal corridor for wildlife will be enhanced through the use of sensitive planting and low level lighting within any proposed scheme;
- Development proposals for this site must accord with local plan policies H2, INF3 and INF6 (which set out requirements for contributions towards affordable housing, education provision and sport, open space and recreation facilities) and all other relevant local plan policies.

Settlement Name: Skipton

Site Number and Address: Land north of Gargrave Road and south of A65

Stage 1: Settlement Level Analysis (Sustainability Appraisal)



Result: Site performs satisfactorily in the Sustainability Analysis. The site is deemed sustainable in order to enter the **Pool of Sites** (with mitigation measures and recommendations). The site is a candidate for the Preferred Sites list for Skipton, subject to Stage 2 analysis below, and also a possible comparison of the site's merits with other sustainable sites in Skipton if a surplus of sites exists.

Stage 2: District Level Analysis

(I) Viability of Affordable Housing Provision

1	A. The site is likely to deliver 11 or more dwellings (irrespective of being in a designated rural area or not). Affordable housing on site is	Yes
	obtained.	
1	3. The site is in a designated rural area, and is likely to deliver 6 or more dwellings. A financial contribution towards affordable housing is obtained.	
(C. The site is unlikely to deliver affordable housing (either less than 11 dwellings is likely and the site is not in a designated rural area, or less than six dwellings is likely in a designated rural area).	

(II) Site Proximity to Designated Landscape Features

A.	Site is likely to have potential to harm the special qualities of the designated landscapes of the YDNP or the AONB, and any harm cannot be mitigated against.	No
В.	The location of the site in the context of the settlement (i.e. north-west, central, south-east, etc.; this gives an indication of relative	North west
	proximity to YDNP or AONB, whichever is the nearest).	

(III) Site Proximity to Designated Natural Environment Features

	A.	Site is likely to have potential to harm the special qualities of the designated landscapes of the SPA, SAC or Ramsar, and any harm cannot be mitigated against.	No
	В.	The location of the site in the context of the settlement (i.e. north-west, central, south-east, etc.; this gives an indication of relative	North west
l		proximity to a SPA, SAC or Ramsar, whichever is the nearest).	

(IV) Site Position in relation to Health & Safety Executive (HSE) Zone

A. The site lies in the outer Health & Safety Executive zone, or not in an HSE zone.	Yes
B. The site lies in the Health & Safety Executive middle zone.	
C. The site lies in the Health & Safety Executive inner zone.	

Result: The site passes all four District Level Analyses. After a comparison with other Pool of Site options in Skipton, the site is considered suitable as one of the **Preferred Sites** in this settlement.

Narrative of Site Analysis

Site SK080a is a greenfield site located immediately to the east of the A65 roundabout.

Sites SK080a, SK081, SK082 & SK108 (Land north of Gargrave Road and west of Park Wood Drive and Stirtonber, Skipton) are being considered together as a potential housing allocation. Site SK080a is located within the north west of this group of sites. The site analysis set out below relates to all these sites.

These sites are in very close proximity to the YDNP boundary and a SINC. In order to mitigate against the negative effects development may have on these areas residential development should be set back from the north west boundary of the site, providing an opportunity to provide a green infrastructure corridor linking the existing public right of way and green infrastructure network to the north, south and east of these sites. In order to provide such a green infrastructure corridor it is considered that site SK080a be incorporated within this corridor in the west of the site. The preferred housing site known as Land north of Gargrave Road and west of Park Wood Drive and Stirtonber, Skipton includes sites SK081, SK082 & SK108 and incorporates site SK080a.

There are several access options for this site including Gargrave Road, Parkwood Way, Park Wood Drive and White Hills Lane. The site performs well in terms of flood risk. There is a required visibility of 60m x 2m looking east towards Skipton as within the 30 mph speed limit. Visibility of 120m x 2m will be required westerly as this goes in to the 40 mph speed limit.

NYCC Education have indicated this group of sites are a possible location for a new primary school in Skipton.

There may be areas of archaeological significance beneath the site, which subject to the outcomes of site investigations, may possibly reduce the site's area or instead require other suitable mitigation measures.

Net Developable Area: Sites SK080a, SK081, SK082 & SK108 are identified as a single preferred site as it is envisaged that they would be development in conjunction with each other. Given the impact of development on the YDNP the SINC it is considered that site SK080a be incorporated into a proposed green infrastructure corridor within this wider site and excluded from the net developable area of sites SK081, SK082 & SK108. The preferred housing site known as Land north of Gargrave Road and west of Park Wood Drive and Stirtonber, Skipton includes sites SK081, SK082 & SK108 and incorporates site SK080a. The total site allocation is 15.918ha. The net developable area of this group of sites is 10.119 hectares, which excludes 3.999ha of green infrastructure and 1.8ha of land for the provision of a new primary school.

Number of Dwellings Generated: 0 dwellings generated from site SK080a. 324 dwellings generated from sites SK081, SK082 & SK108.

Development Principles (relating to sites SK080a, SK081, SK082 & SK108 as a single preferred site allocation):

- An area of land (1.8ha) in the north east corner of the site is allocated for the provision of a new primary school.
- The site is a greenfield site in a prominent position on the edge of Skipton, in relatively close proximity to the Yorkshire Dales National Park boundary and a SINC. Development proposals for this site will incorporate a green infrastructure corridor along the entire western boundary of the site to provide landscape mitigation for the YDNP and SINC and provide a new PROW connection with the existing residential area at Rockwood, Aireville Park and the Railway Station beyond.
- The two existing tree copses in the south east of the site will be protected as areas of green infrastructure. These areas will be retained and improved through suitable management in order to retain existing wooded areas within the site and along the Gargrave Road approach into Skipton.
- Landscaping will be provided along the eastern boundary in order to lessen the impact of development on existing residents on the Rockwood Estate, and to provide opportunities for pedestrian links to the existing PROW network.
- Development proposals on this site will incorporate the maintenance and restoration of the existing stone boundary walls and tree copses on the site in order to retain the existing landscape character of the site.
- An area of land (3.999ha) to the south of the site adjacent to Gargrave Road is proposed as a Local Green Space designation (LGS) in Policy ENV10, therefore any proposed development scheme will be designed to ensure that this area of land is retained as open land and that development proposals comply with the provisions of Policy ENV10.

- The siting and design of development on the site to conserve the setting of the Skipton conservation area, which adjoins the site to the south and south west of the site.
- Proposals must demonstrate that development along the south west edge of the site would not have an urbanising effect on the setting of the Skipton conservation area by retaining the existing open aspect of the area proposed as LGS, immediately south of the site.
- Ground work assessment will be required as part of the on-site works to investigate areas thought to be of archaeological significance;
- The site is a greenfield site in a prominent position on the edge of Skipton. Development proposals will be carefully and sensitively designed to minimise visual impact on the character and appearance of the area, and include measures to minimise impacts on air quality, noise and light pollution.
- There are several access options for this site including Gargrave Road, Parkwood Way, Park Wood Drive and White Hills Lane. A Traffic Impact Assessment will be required.
- A Flood Risk Assessment is required. Proposals for development on this site should incorporate Sustainable Urban Drainage Systems (SUDS), unless this is not possible or feasible
- A Landscape Visual Impact Assessment (LVIA) is required to assess the likely effects of change on the landscape as a result of the development, specifically on views into and out of the Yorkshire Dales National Park. The LVIA will help locate and design the development so that negative landscape effects are avoided, appropriately reduced or offset.
- There is a requirement for a Biodiversity Appraisal to assess the existing ecological conditions on the site, including biodiversity within the adjoining SINC. This is to be accompanied by a standardised Biodiversity Mitigation Plan (BMP) which must cover matters of both habitat and protected species, with the aim that negative effects on biodiversity are avoided or suitably offset, and enhancement effects are implemented.
- Before any development takes place, a comprehensive Masterplan for the site, including the incorporation of the development and design principles detailed above, shall be produced in collaboration with, and to the satisfaction of, the local planning authority and other key stakeholders. Development proposals will be expected to accord with the principles of the Masterplan.
- Development proposals for this site must accord with local plan policies H2, INF3 and INF6 (which set out requirements for contributions towards affordable housing, education provision and sport, open space and recreation facilities) and all other relevant local plan policies.

Settlement Name: Skipton

Site Number and Address: Land west of Parkwood Drive and Stirtonber

Stage 1: Settlement Level Analysis (Sustainability Appraisal)

	Sust	ainab	ility A	ppra	isal C	bject	ives															
Site reference, ame/address & area	1	2	3	4	5	6	7	8	9	10	11	12	13	14	15	16	17	18	19	20	*	Mitigation and Recommendation
K081; Land west of arkwood Drive and tirtonber; 4.963 ha.	0	0	+	+	+	+	0	+	+	0	0	-	++	-	+	+	+	0	+	+	Level 3 (Pass): A large part of this site is recommended for LGS. The site is a relatively tranquil site within the Skipton urban area. The western and southern boundary of the site is immediately adjacent to Skipton Conservation Area. The only part of this site that is considered suitable for allocation is the eastern part of the site. Existing tree copse within this part of the site should be protected through the creation of green infrastructure areas in the centre and west of the site. Th creation of these areas would mitigate against the negative effects and pressure development may have on this part of the site. The site is in very close proximity to the YDNP boundary and a SINC. It is envisaged that this site would be developed in conjunction with sites SK080a, SK108 & SK082 and this green infrastructure corridor would extend through these adjoining sites. There are several access options for this site including Gargrave Road, Parkwood Way, Park Wood Drive and White Hills Lane. NYCC Highways have indiacted that access would be possible direct from Gargrave Road. There is a required visibility of 60m x 2m looking east towards Skipton as within the 30 mph speed limit. Visibility of 120m x 2m will be required westerly as this goes in to the 40 mph speed limit. The eastern part of the site is within a medium risk of surface water flooding. Development is likely to have a low impact on biodiversity value.	3, 4, 5a, 5b, 7, 9

Result: Site performs satisfactorily in the Sustainability Analysis. The site is deemed sustainable in order to enter the **Pool of Sites** (with mitigation measures and recommendations). The site is a candidate for the Preferred Sites list for Skipton, subject to Stage 2 analysis below, and also a possible comparison of the site's merits with other sustainable sites in Skipton if a surplus of sites exists.

Stage 2: District Level Analysis

(I) Viability of Affordable Housing Provision

А	The site is likely to deliver 11 or more dwellings (irrespective of being in a designated rural area or not). Affordable housing on site is obtained.	Yes
В	The site is in a designated rural area, and is likely to deliver 6 or more dwellings. A financial contribution towards affordable housing is obtained.	
С	The site is unlikely to deliver affordable housing (either less than 11 dwellings is likely and the site is not in a designated rural area, or less than six dwellings is likely in a designated rural area).	

(II) Site Proximity to Designated Landscape Features

А	A. Site is likely to have potential to harm the special qualities of the designated landscapes of the YDNP or the AONB, and any harm cannot be mitigated against.	No
В	3. The location of the site in the context of the settlement (i.e. north-west, central, south-east, etc.; this gives an indication of relative proximity to YDNP or AONB, whichever is the nearest).	North west

(III) Site Proximity to Designated Natural Environment Features

A. Site is likely to have potential to harm the special qualities of the designated landscapes of the SPA, SAC or Ramsar, and any harm	No
cannot be mitigated against.	

- B. The location of the site in the context of the settlement (i.e. north-west, central, south-east, etc.; this gives an indication of relative proximity to a SPA, SAC or Ramsar, whichever is the nearest).
- (IV) Site Position in relation to Health & Safety Executive (HSE) Zone

A. The site	lies in the outer Health & Safety Executive zone, or not in an HSE zone.	Yes
B. The site	lies in the Health & Safety Executive middle zone.	
C. The site	lies in the Health & Safety Executive inner zone.	

Result: The site passes all four District Level Analyses. After a comparison with other Pool of Site options in Skipton, the site is considered suitable as one of the **Preferred Sites** in this settlement.

Narrative of Site Analysis

Site SK081 has numerous positive aspects which have determined the site's selection as a Preferred Site. The site is a greenfield site situated to the west of Skipton adjacent to an existing residential area. A large part of site SK081 is proposed as Local Green Space Designation (LGS) given the existing wildlife value and historic significance of this site. The only part of site SK081 that is considered suitable for allocation is the eastern part of the site.

Sites SK080a, SK081, SK082 & SK108 (Land north of Gargrave Road and west of Park Wood Drive and Stirtonber, Skipton) are being considered together as a potential housing allocation. Site SK081 is located within the south of this group of sites. The site analysis set out below relates to all these sites.

An acceptable safe access can be achieved to the site. There are several access options for this site including Gargrave Road, Parkwood Way, Park Wood Drive and White Hills Lane. NYCC Highways have indicated that access would be possible direct from Gargrave Road. There is a required visibility of 60m x 2m looking east towards Skipton as within the 30 mph speed limit. Visibility of 120m x 2m will be required westerly as this goes in to the 40 mph speed limit.

NYCC Education have indicated that given the likely housing growth proposed there is a need for 1 or 2 new primary schools within Skipton, or significant expansion of existing primary schools and that a new school site might offer the opportunity to relocate an existing school, however this would require additional funding. It is considered that this group of sites provide a possible location for a new primary school in Skipton. NYCC have indicated that the land requirement for a new school is 1.8ha. An area of this size has been identified to the north west of the net development area of this group of sites.

The site is in very close proximity to the YDNP boundary and a SINC. In order to mitigate against the negative effects and pressure development may have on these areas there is an opportunity for the creation of a green infrastructure corridor within the site, along the western boundary of the site in order to provide a buffer to the SINC & the YDNP. Existing tree copses within the site should be protected through the creation of green infrastructure areas in the centre and west of the site. The creation of these areas would mitigate against the negative effects and pressure development may have on this part of the site. These proposed areas of green infrastructure within the site would provide links to the existing PROW network to the north of this group of sites.

There may be areas of archaeological significance beneath the site, which subject to the outcomes of site investigations, may possibly reduce the site's area or instead require other suitable mitigation measures.

Given the impact of development on the YDNP the SINC, the recommendation of part of this site as LGS designation and the proposed location for a new primary school a smaller part of the site area submitted to the SHLAA database can be utilised.

Net Developable Area: Sites SK080a, SK081, SK082 & SK108 are identified as a single preferred site as it is envisaged that they would be development in conjunction with each other. The total site allocation is 15.918ha. The net developable area of this group of sites is 10.119 hectares, which excludes 3.999ha of green infrastructure and 1.8ha of land for the provision of a new primary school.

Number of Dwellings Generated: 324 dwellings generated from sites SK081, SK082 & SK108.

Development Principles (relating to sites SK080a, SK081, SK082 & SK108 as a single preferred site allocation):

- An area of land (1.8ha) in the north east corner of the site is allocated for the provision of a new primary school.
- The site is a greenfield site in a prominent position on the edge of Skipton, in relatively close proximity to the Yorkshire Dales National Park boundary and a SINC. Development proposals for this site will incorporate a green infrastructure corridor along the entire western boundary of the site to provide landscape mitigation for the YDNP and SINC and provide a new PROW connection with the existing residential area at Rockwood, Aireville Park and the Railway Station beyond.
- The two existing tree copses in the south east of the site will be protected as areas of green infrastructure. These areas will be retained and improved through suitable management in order to retain existing wooded areas within the site and along the Gargrave Road approach into Skipton.

- Landscaping will be provided along the eastern boundary in order to lessen the impact of development on existing residents on the Rockwood Estate, and to provide opportunities for pedestrian links to the existing PROW network.
- Development proposals on this site will incorporate the maintenance and restoration of the existing stone boundary walls and tree copses on the site in order to retain the existing landscape character of the site.
- An area of land (3.999ha) to the south of the site adjacent to Gargrave Road is proposed as a Local Green Space designation (LGS) in Policy ENV10, therefore any proposed development scheme will be designed to ensure that this area of land is retained as open land and that development proposals comply with the provisions of Policy ENV10.
- The siting and design of development on the site to conserve the setting of the Skipton conservation area, which adjoins the site to the south and south west of the site.
- Proposals must demonstrate that development along the south west edge of the site would not have an urbanising effect on the setting of the Skipton conservation area by retaining the existing open aspect of the area proposed as LGS, immediately south of the site.
- Ground work assessment will be required as part of the on-site works to investigate areas thought to be of archaeological significance;
- The site is a greenfield site in a prominent position on the edge of Skipton. Development proposals will be carefully and sensitively designed to minimise visual impact on the character and appearance of the area, and include measures to minimise impacts on air quality, noise and light pollution.
- There are several access options for this site including Gargrave Road, Parkwood Way, Park Wood Drive and White Hills Lane. A Traffic Impact Assessment will be required.
- A Flood Risk Assessment is required. Proposals for development on this site should incorporate Sustainable Urban Drainage Systems (SUDS), unless this is not possible or feasible
- A Landscape Visual Impact Assessment (LVIA) is required to assess the likely effects of change on the landscape as a result of the development, specifically on views into and out of the Yorkshire Dales National Park. The LVIA will help locate and design the development so that negative landscape effects are avoided, appropriately reduced or offset.

- There is a requirement for a Biodiversity Appraisal to assess the existing ecological conditions on the site, including biodiversity within the adjoining SINC. This is to be accompanied by a standardised Biodiversity Mitigation Plan (BMP) which must cover matters of both habitat and protected species, with the aim that negative effects on biodiversity are avoided or suitably offset, and enhancement effects are implemented.
- Before any development takes place, a comprehensive Masterplan for the site, including the incorporation of the development and design principles detailed above, shall be produced in collaboration with, and to the satisfaction of, the local planning authority and other key stakeholders. Development proposals will be expected to accord with the principles of the Masterplan.
- Development proposals for this site must accord with local plan policies H2, INF3 and INF6 (which set out requirements for contributions towards affordable housing, education provision and sport, open space and recreation facilities) and all other relevant local plan policies.

Settlement Name: Skipton

Site Number and Address: Land bounded by White Hills Land and A65

Stage 1: Settlement Level Analysis (Sustainability Appraisal)

	Sust	ainab	ility A	ppra	isal C	bject	tives															
Site reference, name/address & area	1	2	3	4	5	6	7	8	9	10	11	12	13	14	15	16	17	18	19	20		Mitigation and Recommendation
K082; Land bounded y White Hills Land nd A65; 0.843 ha.	0	0	+	+	+	+	+	+	++	0	0	0	++	-	+	+	+	0	+	+	Level 3 (Pass): The site performs well regarding flood risk. The site is in very close proximity to the YDNP boundary and a SINC. In order to mitigate against the negative effects and pressure development may have on these areas there is an opportunity for the creation of a green infrastructure corridor running adjacent to the western boundary of the site. It is envisaged that this site would be developed in conjunction with sites SK080a, SK108 & SK081 and this green infrastructure corridor would extend through these adjoining sites. Links may be developed with the existing childrens' outdoor play facilities on land to the south east. Potential site for new primary school provision in Skipton located to the south east of the site (within site SK108). There are several access options for this site including Gargrave Road, Parkwood Way, Park Wood Drive and White Hills Lane. NYCC Highways have indiacted that access would be possible direct from Gargrave Road. There is a required visibility of 60m x 2m looking east towards Skipton as within the 30 mph speed limit. Visibility of 120m x 2m will be required westerly as this goes in to the 40 mph speed limit. Development is likely to have a low impact on biodiversity value.	4, 5b, 9

Result: Site performs satisfactorily in the Sustainability Analysis. The site is deemed sustainable in order to enter the **Pool of Sites** (with mitigation measures and recommendations). The site is a candidate for the Preferred Sites list for Skipton, subject to Stage 2 analysis below, and also a possible comparison of the site's merits with other sustainable sites in Skipton if a surplus of sites exists.

Stage 2: District Level Analysis

(I) Viability of Affordable Housing Provision

A.	The site is likely to deliver 11 or more dwellings (irrespective of being in a designated rural area or not). Affordable housing on site is obtained.	Yes
В.	The site is in a designated rural area, and is likely to deliver 6 or more dwellings. A financial contribution towards affordable housing is obtained.	
C.	The site is unlikely to deliver affordable housing (either less than 11 dwellings is likely and the site is not in a designated rural area, or less than six dwellings is likely in a designated rural area).	

(II) Site Proximity to Designated Landscape Features

A.	Site is likely to have potential to harm the special qualities of the designated landscapes of the YDNP or the AONB, and any harm cannot be mitigated against.	No	1
В.	The location of the site in the context of the settlement (i.e. north-west, central, south-east, etc.; this gives an indication of relative proximity to YDNP or AONB, whichever is the nearest).	North west	

(III) Site Proximity to Designated Natural Environment Features

	Site is likely to have potential to harm the special qualities of the designated landscapes of the SPA, SAC or Ramsar, and any harm cannot be mitigated against.	No	
В.	The location of the site in the context of the settlement (i.e. north-west, central, south-east, etc.; this gives an indication of relative proximity to a SPA, SAC or Ramsar, whichever is the nearest).	North west	

(IV) Site Position in relation to Health & Safety Executive (HSE) Zone

A. The site lies in the outer Health & Safety	Executive zone, or not in an HSE zone.	Yes
B. The site lies in the Health & Safety Execu	tive middle zone.	
C. The site lies in the Health & Safety Execu	tive inner zone.	

Result: The site passes all four District Level Analyses. After a comparison with other Pool of Site options in Skipton, the site is considered suitable as one of the **Preferred Sites** in this settlement.

Narrative of Site Analysis

Site SK082 has numerous positive aspects which have determined the site's selection as a Preferred Site. The site is a greenfield site situated to the west of Skipton.

Sites SK080a, SK081, SK082 & SK108 (Land north of Gargrave Road and west of Park Wood Drive and Stirtonber, Skipton) are being considered together as a potential housing allocation. Site SK082 is located within the north of this group of sites. The site analysis set out below relates to all these sites.

An acceptable safe access can be achieved to the site. There are several access options for this site including Gargrave Road, Parkwood Way, Park Wood Drive and White Hills Lane. NYCC Highways have indicated that access would be possible direct from Gargrave Road. There is a required visibility of 60m x 2m looking east towards Skipton as within the 30 mph speed limit. Visibility of 120m x 2m will be required westerly as this goes in to the 40 mph speed limit.

NYCC Education have indicated that given the likely housing growth proposed there is a need for 1 or 2 new primary schools within Skipton, or significant expansion of existing primary schools and that a new school site might offer the opportunity to relocate an existing school, however this would require additional funding. It is considered that this group of sites provide a possible location for a new primary school in Skipton. NYCC have indicated that the land requirement for a new school is 1.8ha. An area of this size has been identified to the north west of the net development area of this group of sites.

The site is in very close proximity to the YDNP boundary and a SINC. In order to mitigate against the negative effects and pressure development may have on these areas there is an opportunity for the creation of a green infrastructure corridor within the site, along the western boundary of the site in order to

provide a buffer to the SINC & the YDNP. Existing tree copses within the site should be protected through the creation of green infrastructure areas in the centre and west of the site. The creation of these areas would mitigate against the negative effects and pressure development may have on this part of the site. These proposed areas of green infrastructure within the site would provide links to the existing PROW network to the north of this group of sites.

The southern portion of the site running parallel to Gargrave Road is recommended as a LGS designation.

There may be areas of archaeological significance beneath the site, which subject to the outcomes of site investigations, may possibly reduce the site's area or instead require other suitable mitigation measures.

Given the impact of development on the YDNP the SINC, the recommendation of part of this site as LGS designation and the proposed location for a new primary school a smaller part of the site area submitted to the SHLAA database can be utilised.

Net Developable Area: Sites SK080a, SK081, SK082 & SK108 are identified as a single preferred site as it is envisaged that they would be development in conjunction with each other. The total site allocation is 15.918ha. The net developable area of this group of sites is 10.119 hectares, which excludes 3.999ha of green infrastructure and 1.8ha of land for the provision of a new primary school.

Number of Dwellings Generated: 324 dwellings generated from sites SK081, SK082 & SK108.

Development Principles (relating to sites SK080a, SK081, SK082 & SK108 as a single preferred site allocation):

- An area of land (1.8ha) in the north east corner of the site is allocated for the provision of a new primary school.
- The site is a greenfield site in a prominent position on the edge of Skipton, in relatively close proximity to the Yorkshire Dales National Park boundary and a SINC. Development proposals for this site will incorporate a green infrastructure corridor along the entire western boundary of the site to provide landscape mitigation for the YDNP and SINC and provide a new PROW connection with the existing residential area at Rockwood, Aireville Park and the Railway Station beyond.
- The two existing tree copses in the south east of the site will be protected as areas of green infrastructure. These areas will be retained and improved through suitable management in order to retain existing wooded areas within the site and along the Gargrave Road approach into Skipton.

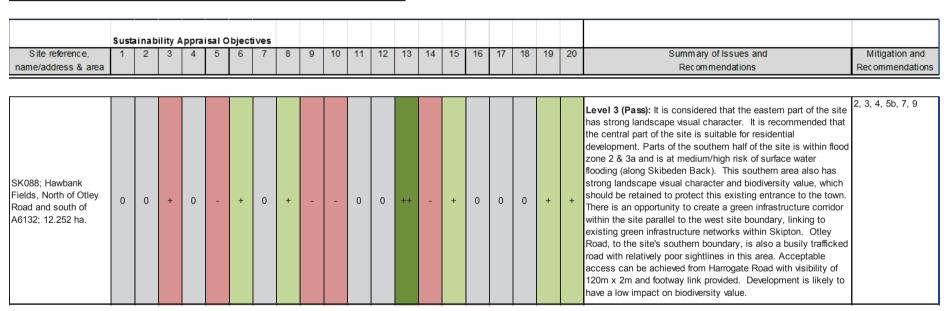
- Landscaping will be provided along the eastern boundary in order to lessen the impact of development on existing residents on the Rockwood Estate, and to provide opportunities for pedestrian links to the existing PROW network.
- Development proposals on this site will incorporate the maintenance and restoration of the existing stone boundary walls and tree copses on the site in order to retain the existing landscape character of the site.
- An area of land (3.999ha) to the south of the site adjacent to Gargrave Road is proposed as a Local Green Space designation (LGS) in Policy ENV10, therefore any proposed development scheme will be designed to ensure that this area of land is retained as open land and that development proposals comply with the provisions of Policy ENV10.
- The siting and design of development on the site to conserve the setting of the Skipton conservation area, which adjoins the site to the south and south west of the site.
- Proposals must demonstrate that development along the south west edge of the site would not have an urbanising effect on the setting of the Skipton conservation area by retaining the existing open aspect of the area proposed as LGS, immediately south of the site.
- Ground work assessment will be required as part of the on-site works to investigate areas thought to be of archaeological significance;
- The site is a greenfield site in a prominent position on the edge of Skipton. Development proposals will be carefully and sensitively designed to minimise visual impact on the character and appearance of the area, and include measures to minimise impacts on air quality, noise and light pollution.
- There are several access options for this site including Gargrave Road, Parkwood Way, Park Wood Drive and White Hills Lane. A Traffic Impact Assessment will be required.
- A Flood Risk Assessment is required. Proposals for development on this site should incorporate Sustainable Urban Drainage Systems (SUDS), unless this is not possible or feasible
- A Landscape Visual Impact Assessment (LVIA) is required to assess the likely effects of change on the landscape as a result of the development, specifically on views into and out of the Yorkshire Dales National Park. The LVIA will help locate and design the development so that negative landscape effects are avoided, appropriately reduced or offset.

- There is a requirement for a Biodiversity Appraisal to assess the existing ecological conditions on the site, including biodiversity within the adjoining SINC. This is to be accompanied by a standardised Biodiversity Mitigation Plan (BMP) which must cover matters of both habitat and protected species, with the aim that negative effects on biodiversity are avoided or suitably offset, and enhancement effects are implemented.
- Before any development takes place, a comprehensive Masterplan for the site, including the incorporation of the development and design principles detailed above, shall be produced in collaboration with, and to the satisfaction of, the local planning authority and other key stakeholders. Development proposals will be expected to accord with the principles of the Masterplan.
- Development proposals for this site must accord with local plan policies H2, INF3 and INF6 (which set out requirements for contributions towards affordable housing, education provision and sport, open space and recreation facilities) and all other relevant local plan policies.

Settlement Name: Skipton

Site Number and Address: Hawbank Fields, North of Otley Road and south of A6132

Stage 1: Settlement Level Analysis (Sustainability Appraisal)



Result: Site performs satisfactorily in the Sustainability Analysis. The site is deemed sustainable in order to enter the **Pool of Sites** (with mitigation measures and recommendations). The site is a candidate for the Preferred Sites list for Skipton, subject to Stage 2 analysis below, and also a possible comparison of the site's merits with other sustainable sites in Skipton if a surplus of sites exists.

Stage 2: District Level Analysis

(I) Viability of Affordable Housing Provision

Α.	The site is likely to deliver 11 or more dwellings (irrespective of being in a designated rural area or not). Affordable housing on site is	Yes
	obtained.	
В.	The site is in a designated rural area, and is likely to deliver 6 or more dwellings. A financial contribution towards affordable housing is obtained.	
C.	The site is unlikely to deliver affordable housing (either less than 11 dwellings is likely and the site is not in a designated rural area, or less than six dwellings is likely in a designated rural area).	

(II) Site Proximity to Designated Landscape Features

Α.	. Site is likely to have potential to harm the special qualities of the designated landscapes of the YDNP or the AONB, and any harm cannot be mitigated against.	No
В.	. The location of the site in the context of the settlement (i.e. north-west, central, south-east, etc.; this gives an indication of relative	North east
	proximity to YDNP or AONB, whichever is the nearest).	

(III) Site Proximity to Designated Natural Environment Features

,	A. Site is likely to have potential to harm the special qualities of the designated landscapes of the SPA, SAC or Ramsar, and any harm cannot be mitigated against.	No
	B. The location of the site in the context of the settlement (i.e. north-west, central, south-east, etc.; this gives an indication of relative	North east
	proximity to a SPA, SAC or Ramsar, whichever is the nearest).	

(IV) Site Position in relation to Health & Safety Executive (HSE) Zone

A. The site lies in the outer Health & Safety Executive zone, or not in an HSE zone.	Yes
B. The site lies in the Health & Safety Executive middle zone.	
C. The site lies in the Health & Safety Executive inner zone.	

Result: The site passes all four District Level Analyses. After a comparison with other Pool of Site options in Skipton, the site is considered suitable as one of the **Preferred Sites** in this settlement.

Narrative of Site Analysis

Site SK088 has numerous positive aspects which have determined the site's selection as a Preferred Site. The site is a greenfield site located to the north east of Skipton adjacent to an existing residential area, however the site is separated from this residential area by the railway line. The site is in close proximity to the YDNP boundary and a SINC. The eastern section of the site is more elevated and visible than the central and western part of the site, therefore it is considered that residential development on the eastern section would have a negative impact on landscape character, however the impact of development on the central and western parts of the site would be minimal as any new residential development would be located on a less elevated part of the site. Development would form an extension to the existing built-up residential area to the west of the site. This proposed site allocation includes the central and western sections of the site and excludes the eastern section due to the impacts development of this part of the site would have on existing landscape character. In order to mitigate against the negative effects and pressure development may have there are opportunities for the creation of approximately 4.114ha of green infrastructure in the north, south and east of the site, including the protection of the existing area of wood land in the south west of the site. The creation of green infrastructure within the site provides opportunities for links to be made to existing green infrastructure networks to the north, south and west of the site. The creation of a green corridor in the north of the site would continue the existing pattern of residential development on Green Acres where the dwellings are set back from Harrogate Road. An acceptable access can be achieved from Harrogate Road (A6131) and Greenacres.

There may be areas of archaeological significance beneath the site, which subject to the outcomes of site investigations, may possibly reduce the site's area or instead require other suitable mitigation measures.

Given the impact of development on the YDNP and the SINC the net developable area of the site would form a smaller part of the site area submitted in the SHLAA.

Net Developable Area: 4.484 hectares (central and western part of SHLAA site)

Number of Dwellings Generated: 143 dwellings (4.484 hectares x 32 dwellings per hectare).

Development Principles:

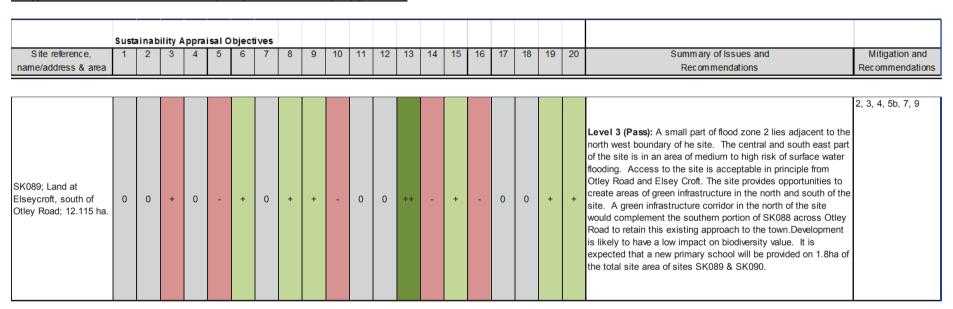
- A Flood Risk Assessment is required, as a fluvial and/or surface water hazard has been identified within part of the site area. Proposals for development on this site will incorporate Sustainable Urban Drainage Systems (SUDS), unless this is not possible or feasible.
- The site is a greenfield site in a prominent position on the edge of Skipton, in relatively close proximity to the Yorkshire Dales National Park.

 Development proposals for this site will incorporate landscape mitigation(s) including approximately 4.144ha of green infrastructure in the north, south and east of the site, which shall include the protection of the existing area of woodland in the south west of the site.
- Development proposals will seek to maximise opportunities for links to be made to existing green infrastructure and PROW networks to the north, south and west of the site. The creation of a green corridor in the north of the site will continue the existing pattern of residential development on Green Acres where the dwellings are set back from Harrogate Road.
- Ground work assessment will be required as part of the on-site works to investigate areas thought to be of archaeological significance.
- The site is a greenfield site in a prominent position on the edge of Skipton. Development proposals will be carefully and sensitively designed to minimise visual impact on the character and appearance of the area, and include measures to minimise impacts on air quality, noise and light pollution.
- Access to the site is to be gained from Harrogate Road (A6131) with an opportunity for pedestrian access to be provided onto the site from Greenacres to the west.
- A Landscape Visual Impact Assessment (LVIA) is required to assess the likely effects of change on the landscape as a result of the development, specifically on views into and out of the Yorkshire Dales National Park. The LVIA will help locate and design the development so that negative landscape effects are avoided, appropriately reduced or offset.
- There is a requirement for a Biodiversity Appraisal to assess the existing ecological conditions on the site. This is to be accompanied by a standardised Biodiversity Mitigation Plan (BMP) which must cover matters of both habitat and protected species, with the aim that negative effects on biodiversity are avoided or suitably offset, and enhancement effects are implemented.

Settlement Name: Skipton

Site Number and Address: Land at Elseycroft, south of Otley Road

Stage 1: Settlement Level Analysis (Sustainability Appraisal)



Result: Site performs satisfactorily in the Sustainability Analysis. The site is deemed sustainable in order to enter the **Pool of Sites** (with mitigation measures and recommendations). The site is a candidate for the Preferred Sites list for Skipton, subject to Stage 2 analysis below, and also a possible comparison of the site's merits with other sustainable sites in Skipton if a surplus of sites exists.

Stage 2: District Level Analysis

(I) Viability of Affordable Housing Provision

A	. The site is likely to deliver 11 or more dwellings (irrespective of being in a designated rural area or not). Affordable housing on site is	Yes
	obtained.	
В.	The site is in a designated rural area, and is likely to deliver 6 or more dwellings. A financial contribution towards affordable housing is obtained.	
C.	The site is unlikely to deliver affordable housing (either less than 11 dwellings is likely and the site is not in a designated rural area, or less than six dwellings is likely in a designated rural area).	

(II) Site Proximity to Designated Landscape Features

Α.	. Site is likely to have potential to harm the special qualities of the designated landscapes of the YDNP or the AONB, and any harm cannot be mitigated against.	No
В.	. The location of the site in the context of the settlement (i.e. north-west, central, south-east, etc.; this gives an indication of relative	North east
	proximity to YDNP or AONB, whichever is the nearest).	

(III) Site Proximity to Designated Natural Environment Features

,	A. Site is likely to have potential to harm the special qualities of the designated landscapes of the SPA, SAC or Ramsar, and any harm cannot be mitigated against.	No
	B. The location of the site in the context of the settlement (i.e. north-west, central, south-east, etc.; this gives an indication of relative	North east
	proximity to a SPA, SAC or Ramsar, whichever is the nearest).	

(IV) Site Position in relation to Health & Safety Executive (HSE) Zone

A. The site lies in the outer Health & Safety Executive zone, or not in an HSE zone.	Yes
B. The site lies in the Health & Safety Executive middle zone.	
C. The site lies in the Health & Safety Executive inner zone.	

Result: The site passes all four District Level Analyses. After a comparison with other Pool of Site options in Skipton, the site is considered suitable as one of the **Preferred Sites** in this settlement.

Narrative of Site Analysis

Site SK089 has numerous positive aspects which have determined the site's selection as a Preferred Site. The site is a greenfield site located to the north east of Skipton adjacent to an existing residential area. It is envisaged that site SK089 would be developed in conjunction with site SK090. The site analysis set out below relates to all these sites.

These sites are in close proximity to the YDNP boundary and a SINC. In order to mitigate against the negative effects and pressure development may have on this area there is an opportunity for the creation of green infrastructure corridors. An area of green infrastructure is proposed in the south west of site SK090 incorporating an existing footpath running within the site adjacent to the south west boundary, which provides links to the east of Skipton and beyond. An area of green infrastructure is also proposed within the site boundary adjacent to the northern boundary of site SK089, providing the continuation of a proposed green buffer to the north of Otley Road (site SK088). These green corridors would protect this road approach to Skipton by maintaining the existing open, rural feel of this approach to Skipton up to the railway bridge on Otley Road. A third green infrastructure corridor is also proposed within the site running adjacent to the south boundary, providing a buffer between existing residential development at Elsey Croft and new residential development on sites SK089 & SK090. This area would also maintain an open feel to the existing PROW running along the southern boundary of the site. An acceptable access can be achieved from Otley Road and Elsey Croft.

NYCC Education have indicated that given the likely housing growth proposed there is a need for 1 or 2 new primary schools within Skipton, or significant expansion of existing primary schools and that a new school site might offer the opportunity to relocate an existing school, however this would require additional funding. It is considered that this group of sites provide a possible location for a new primary school to serve the east of Skipton. NYCC have indicated that the land requirement for a new school is 1.8ha. It is expected that a new primary school will be provided on 1.8ha of the total site area of sites SK089 & SK090.

There may be areas of archaeological significance beneath the site, which subject to the outcomes of site investigations, may possibly reduce the site's area or instead require other suitable mitigation measures.

Given the impact of development on the YDNP the SINC a smaller part of the site area submitted to the SHLAA database can be utilised.

Net Developable Area: Sites SK089 & SK090 (Land to the north of Airedale Avenue & Elsey Croft and east of Railway Line, Skipton) are identified as a single preferred site as it is envisaged that they would be development in conjunction with each other. The total site allocation is 10.591ha. The net developable area of this group of sites is 6.807 hectares, which excludes 1.984ha of green infrastructure and 1.8ha of land for the provision of a new primary school.

Number of Dwellings Generated: 218 dwellings (6.807 hectares x 32 dwellings per hectare).

Development Principles (relating to sites SK089 & SK090 as a single preferred site allocation):

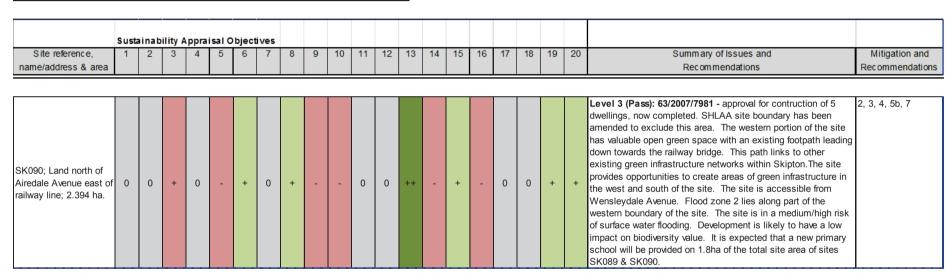
- A new primary school will be provided on 1.8ha of the total site area of sites SK089 & SK090 to meet the educational requirements for Skipton over the plan period.
- A Flood Risk Assessment is required, as a fluvial and/or surface water hazard has been identified within part of the site area. Proposals for development on this site will incorporate Sustainable Urban Drainage Systems (SUDS), unless this is not possible or feasible;
- The site is a greenfield site in a prominent position on the edge of Skipton, in relatively close proximity to the Yorkshire Dales National Park boundary. Development proposals for this site will incorporate landscape mitigation(s) including green infrastructure corridors. A green infrastructure corridor along the northern boundary of the site along Otley Road will be provided to maintain the existing open, rural feel of this approach to Skipton up to the railway bridge. A green infrastructure corridor will also be provided to the south west of site SK090 incorporating an existing footpath running within the site adjacent to the south west boundary, providing links to the east of Skipton and beyond. A third green infrastructure corridor will also be provided adjacent to the south boundary, providing a buffer between existing residential development at Elsey Croft and new residential development on sites SK089 & SK090. This area will also maintain an open feel to the existing PROW running along the southern boundary of the site.
- Ground work assessment will be required as part of the on-site works to investigate areas thought to be of archaeological significance;
- Development proposals will be carefully and sensitively designed to minimise visual impact on the character and appearance of the area, and include measures to minimise impacts on air quality, noise and light pollution.

- A Landscape Visual Impact Assessment (LVIA) is required to assess the likely effects of change on the landscape as a result of the development, specifically on views into and out of the Yorkshire Dales National Park. The LVIA will help locate and design the development so that negative landscape effects are avoided, appropriately reduced or offset.
- There is a requirement for a Biodiversity Appraisal to assess the existing ecological conditions on the site. This is to be accompanied by a standardised Biodiversity Mitigation Plan (BMP) which must cover matters of both habitat and protected species, with the aim that negative effects on biodiversity are avoided or suitably offset, and enhancement effects are implemented.
- Access to site SK090 is to be gained from Wensleydale Avenue, Otley Road and Elsey Croft
- Development proposals for this site must accord with local plan policies H2, INF3 and INF6 (which set out requirements for contributions towards affordable housing, education provision and sport, open space and recreation facilities) and all other relevant local plan policies.

Settlement Name: Skipton

Site Number and Address: Land north of Airedale Avenue east of railway line

Stage 1: Settlement Level Analysis (Sustainability Appraisal)



Result: Site performs satisfactorily in the Sustainability Analysis. The site is deemed sustainable in order to enter the **Pool of Sites** (with mitigation measures and recommendations). The site is a candidate for the Preferred Sites list for Skipton, subject to Stage 2 analysis below, and also a possible comparison of the site's merits with other sustainable sites in Skipton if a surplus of sites exists.

(I) Viability of Affordable Housing Provision

Α	. The site is likely to deliver 11 or more dwellings (irrespective of being in a designated rural area or not). Affordable housing on site is	Yes
	obtained.	
В	. The site is in a designated rural area, and is likely to deliver 6 or more dwellings. A financial contribution towards affordable housing is obtained.	
C.	The site is unlikely to deliver affordable housing (either less than 11 dwellings is likely and the site is not in a designated rural area, or less than six dwellings is likely in a designated rural area).	

(II) Site Proximity to Designated Landscape Features

A. Site is likely to have potential to harm the special qualities of the designated landscapes of the YDNP or the AON cannot be mitigated against.	IB, and any harm	No
B. The location of the site in the context of the settlement (i.e. north-west, central, south-east, etc.; this gives an indication of the site in the context of the settlement (i.e. north-west, central, south-east, etc.; this gives an indication of the settlement (i.e. north-west, central, south-east, etc.; this gives an indication of the settlement (i.e. north-west, central, south-east, etc.; this gives an indication of the settlement (i.e. north-west, central, south-east, etc.; this gives an indication of the settlement (i.e. north-west, central, south-east, etc.; this gives an indication of the settlement (i.e. north-west, central, south-east, etc.)	on of relative	North west
proximity to YDNP or AONB, whichever is the nearest).		

(III) Site Proximity to Designated Natural Environment Features

A. Site is likely to have potential to harm the special qualities of the designated landscapes of the SPA, SAC or Ramsar, and a cannot be mitigated against.	ny harm	No
B. The location of the site in the context of the settlement (i.e. north-west, central, south-east, etc.; this gives an indication of relaproximity to a SPA, SAC or Ramsar, whichever is the nearest).	ative Nor	th west

(IV) Site Position in relation to Health & Safety Executive (HSE) Zone

A. The site lies in the outer Health & Safety Executive zone, or not in an HSE zone.	Yes
B. The site lies in the Health & Safety Executive middle zone.	
C. The site lies in the Health & Safety Executive inner zone.	

Result: The site passes all four District Level Analyses. After a comparison with other Pool of Site options in Skipton, the site is considered suitable as one of the **Preferred Sites** in this settlement.

Narrative of Site Analysis

Site SK090 has numerous positive aspects which have determined the site's selection as a Preferred Site. The site is a greenfield site located to the north east of Skipton adjacent to an existing residential area. It is envisaged that site SK090 would be developed in conjunction with site SK089. The site analysis set out below relates to all these sites.

These sites are in close proximity to the YDNP boundary and a SINC. In order to mitigate against the negative effects and pressure development may have on this area there is an opportunity for the creation of green infrastructure corridors. An area of green infrastructure is proposed in the south west of site SK090 incorporating an existing footpath running within the site adjacent to the south west boundary, which provides links to the east of Skipton and beyond. An area of green infrastructure is also proposed within the site boundary adjacent to the northern boundary of site SK089, providing the continuation of a proposed green buffer to the north of Otley Road (site SK088). These green corridors would protect this road approach to Skipton by maintaining the existing open, rural feel of this approach to Skipton up to the railway bridge on Otley Road. A third green infrastructure corridor is also proposed within the site running adjacent to the south boundary, providing a buffer between existing residential development at Elsey Croft and new residential development on sites SK089 & SK090. This area would also maintain an open feel to the existing PROW running along the southern boundary of the site. An acceptable access can be achieved from Otley Road and Elsey Croft.

NYCC Education have indicated that given the likely housing growth proposed there is a need for 1 or 2 new primary schools within Skipton, or significant expansion of existing primary schools and that a new school site might offer the opportunity to relocate an existing school, however this would require additional funding. It is considered that this group of sites provide a possible location for a new primary school to serve the east of Skipton. NYCC have indicated that the land requirement for a new school is 1.8ha. It is expected that a new primary school will be provided on 1.8ha of the total site area of sites SK089 & SK090.

There may be areas of archaeological significance beneath the site, which subject to the outcomes of site investigations, may possibly reduce the site's area or instead require other suitable mitigation measures.

Given the impact of development on the YDNP the SINC a smaller part of the site area submitted to the SHLAA database can be utilised.

Net Developable Area: Sites SK089 & SK090 (Land to the north of Airedale Avenue & Elsey Croft and east of Railway Line, Skipton) are identified as a single preferred site as it is envisaged that they would be development in conjunction with each other. The total site allocation is 10.591ha. The net developable area of this group of sites is 6.807 hectares, which excludes 1.984ha of green infrastructure and 1.8ha of land for the provision of a new primary school.

Number of Dwellings Generated: 218 dwellings (6.807 hectares x 32 dwellings per hectare).

Development Principles (relating to sites SK089 & SK090 as a single preferred site allocation):

- A new primary school will be provided on 1.8ha of the total site area of sites SK089 & SK090 to meet the educational requirements for Skipton over the plan period.
- A Flood Risk Assessment is required, as a fluvial and/or surface water hazard has been identified within part of the site area. Proposals for development on this site will incorporate Sustainable Urban Drainage Systems (SUDS), unless this is not possible or feasible;
- The site is a greenfield site in a prominent position on the edge of Skipton, in relatively close proximity to the Yorkshire Dales National Park boundary. Development proposals for this site will incorporate landscape mitigation(s) including green infrastructure corridors. A green infrastructure corridor along the northern boundary of the site along Otley Road will be provided to maintain the existing open, rural feel of this approach to Skipton up to the railway bridge. A green infrastructure corridor will also be provided to the south west of site SK090 incorporating an existing footpath running within the site adjacent to the south west boundary, providing links to the east of Skipton and beyond. A third green infrastructure corridor will also be provided adjacent to the south boundary, providing a buffer between existing residential development at Elsey Croft and new residential development on sites SK089 & SK090. This area will also maintain an open feel to the existing PROW running along the southern boundary of the site.
- Ground work assessment will be required as part of the on-site works to investigate areas thought to be of archaeological significance;
- Development proposals will be carefully and sensitively designed to minimise visual impact on the character and appearance of the area, and include measures to minimise impacts on air quality, noise and light pollution.

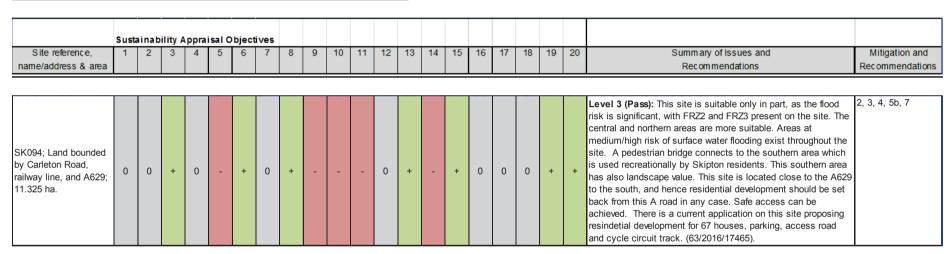
- A Landscape Visual Impact Assessment (LVIA) is required to assess the likely effects of change on the landscape as a result of the development, specifically on views into and out of the Yorkshire Dales National Park. The LVIA will help locate and design the development so that negative landscape effects are avoided, appropriately reduced or offset.
- There is a requirement for a Biodiversity Appraisal to assess the existing ecological conditions on the site. This is to be accompanied by a standardised Biodiversity Mitigation Plan (BMP) which must cover matters of both habitat and protected species, with the aim that negative effects on biodiversity are avoided or suitably offset, and enhancement effects are implemented.
- Access to site SK090 is to be gained from Wensleydale Avenue, Otley Road and Elsey Croft
- Development proposals for this site must accord with local plan policies H2, INF3 and INF6 (which set out requirements for contributions towards affordable housing, education provision and sport, open space and recreation facilities) and all other relevant local plan policies.

Craven Local Plan: Residential Site Selection Process

Settlement Name: Skipton

Site Number and Address: Land bounded by Carleton Road, railway line, and A629

Stage 1: Settlement Level Analysis (Sustainability Appraisal)



Result: Site performs satisfactorily in the Sustainability Analysis. The site is deemed sustainable in order to enter the **Pool of Sites** (with mitigation measures and recommendations). The site is a candidate for the Preferred Sites list for Skipton, subject to Stage 2 analysis below, and also a possible comparison of the site's merits with other sustainable sites in Skipton if a surplus of sites exists.

Stage 2: District Level Analysis

(I) Viability of Affordable Housing Provision

F	A. The site is likely to deliver 11 or more dwellings (irrespective of being in a designated rural area or not). Affordable housing on site is	Yes
	obtained.	
E	3. The site is in a designated rural area, and is likely to deliver 6 or more dwellings. A financial contribution towards affordable housing is obtained.	
(The site is unlikely to deliver affordable housing (either less than 11 dwellings is likely and the site is not in a designated rural area, or less than six dwellings is likely in a designated rural area).	

(II) Site Proximity to Designated Landscape Features

A.	Site is likely to have potential to harm the special qualities of the designated landscapes of the YDNP or the AONB, and any harm cannot be mitigated against.	No
B.	The location of the site in the context of the settlement (i.e. north-west, central, south-east, etc.; this gives an indication of relative	South
	proximity to YDNP or AONB, whichever is the nearest).	

(III) Site Proximity to Designated Natural Environment Features

A.	Site is likely to have potential to harm the special qualities of the designated landscapes of the SPA, SAC or Ramsar, and any harm	No
	cannot be mitigated against.	
В.	The location of the site in the context of the settlement (i.e. north-west, central, south-east, etc.; this gives an indication of relative	South
	proximity to a SPA, SAC or Ramsar, whichever is the nearest).	

(IV) Site Position in relation to Health & Safety Executive (HSE) Zone

A. The site lies in the outer Health & Safety Executive zone, or not in an HSE zone.	Yes
B. The site lies in the Health & Safety Executive middle zone.	
C. The site lies in the Health & Safety Executive inner zone.	

Result: The site passes all four District Level Analyses. After a comparison with other Pool of Site options in Skipton, the site is considered suitable as one of the **Preferred Sites** in this settlement.

Narrative of Site Analysis

Site SK094 has numerous positive aspects which have determined the site's selection as a Preferred Site. The site is a greenfield site situated to the south of Skipton's built up area and is adjacent to an existing residential area. The sites location allows relatively good access to the town's services, and hence improving connectivity and reducing the need for travel. Safe access can be achieved to the site. It also performs favourably regarding a likely low level of potential impact on the Yorkshire Dales National Park, SPA, SAC or RAMSAR sites given the fact that the site is located to the south of Skipton. The area of land to the south of this preferred site falls in Flood Risk Zones 3a and 3b. There is an area in the east, west and south of the site that is located within flood risk zone 2 & 3, which provides an opportunity to incorporate an area of open space/green infrastructure into any scheme for this site.

There may be areas of archaeological significance beneath the site, which subject to the outcomes of site investigations, may possibly reduce the site's area or instead require other suitable mitigation measures.

Given the flooding constraint on the site the northern and central parts of the SHLAA site is identified as a preferred site.

Net Developable Area: 3.082 hectares

Number of Dwellings Generated: 99 dwellings (3.082 hectares x 32 dwellings per hectare).

Development Principles:

- A Flood Risk Assessment is required, as a fluvial and/or surface water hazard has been identified within part of the site area. Proposals for development on this site will incorporate Sustainable Urban Drainage Systems (SUDS), unless this is not possible or feasible;
- The site is a greenfield site in a prominent location on the edge of Skipton. Development proposals for this site will incorporate landscape mitigation(s) including approximately 7.4 ha of green infrastructure in the east, west and south of the site, providing an opportunity for an area of open space/green infrastructure to be created, potentially incorporating a closed road cycle circuit track. This part of the site lies within flood risk zone 2 & 3, which incorporates an existing PROW along the southern boundary of the site. Proposals will incorporate the route of this PROW in order to maintain this link from the site to the wider area.

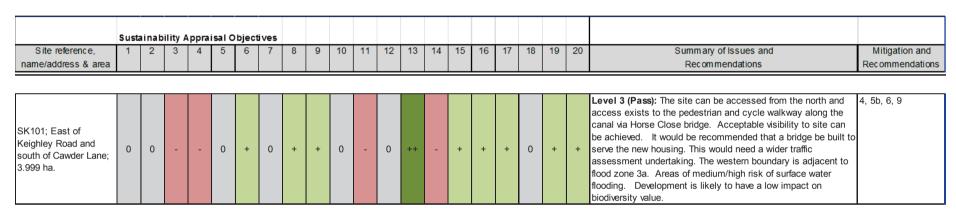
- There is a requirement for a Biodiversity Appraisal to assess the existing ecological conditions on the site. This is to be accompanied by a standardised Biodiversity Mitigation Plan (BMP) which must cover matters of both habitat and protected species, with the aim that negative effects on biodiversity are avoided or suitably offset, and enhancement effects are implemented.
- Siting and design of development on the site to conserve the setting of the adjacent Conservation Area.
- Ground work assessment will be required as part of the on-site works to investigate areas thought to be of archaeological significance;
- As the site is in a prominent position on the edge of Skipton, development proposals will be carefully and sensitively designed to minimise visual impact on the character and appearance of the area, and include measures to minimise impacts on air quality, noise and light pollution.
- Access to the site is to be gained from Carleton Road and Burnside Crescent.
- Development proposals for this site must accord with local plan policies H2, INF3 and INF6 (which set out requirements for contributions towards affordable housing, education provision and sport, open space and recreation facilities) and all other relevant local plan policies.

Craven Local Plan: Residential Site Selection Process

Settlement Name: Skipton

Site Number and Address: East of Keighley Road and south of Cawder Lane

Stage 1: Settlement Level Analysis (Sustainability Appraisal)



Result: Site performs satisfactorily in the Sustainability Analysis. The site is deemed sustainable in order to enter the **Pool of Sites** (with mitigation measures and recommendations). The site is a candidate for the Preferred Sites list for Skipton, subject to Stage 2 analysis below, and also a possible comparison of the site's merits with other sustainable sites in Skipton if a surplus of sites exists.

Stage 2: District Level Analysis

(I) Viability of Affordable Housing Provision

A. The site is likely to deliver 11 or more dwellings (irrespective of being in a designated rural area or not). Affordable housing on site is Yes

	obtained.	
В.	The site is in a designated rural area, and is likely to deliver 6 or more dwellings. A financial contribution towards affordable housing is obtained.	
C.	The site is unlikely to deliver affordable housing (either less than 11 dwellings is likely and the site is not in a designated rural area, or less than six dwellings is likely in a designated rural area).	

(II) Site Proximity to Designated Landscape Features

A. Site is likely to have potential to harm the special qualities of the designated landscapes of the cannot be mitigated against.	the AONB, and any harm No
B. The location of the site in the context of the settlement (i.e. north-west, central, south-east, etc.; proximity to YDNP or AONB, whichever is the nearest).	n indication of relative South

(III) Site Proximity to Designated Natural Environment Features

A. Site is likely to have potential to harm the special qualities of the designated landscapes of the SPA, SAC or Ramsar, and any harm cannot be mitigated against.	No
B. The location of the site in the context of the settlement (i.e. north-west, central, south-east, etc.; this gives an indication of relative proximity to a SPA, SAC or Ramsar, whichever is the nearest).	South

(IV) Site Position in relation to Health & Safety Executive (HSE) Zone

A. The site lies in the outer Health & Safety Executive zone, or not in an HSE zone.	Yes
B. The site lies in the Health & Safety Executive middle zone.	
C. The site lies in the Health & Safety Executive inner zone.	

Result: The site passes all four District Level Analyses. After a comparison with other Pool of Site options in Skipton, the site is considered suitable as one of the **Preferred Sites** in this settlement.

Narrative of Site Analysis

Site SK101 has numerous positive aspects which have determined the site's selection as a Preferred Site. The site is a greenfield site situated on the edge of south Skipton. Given this southern location it performs favourably regarding a likely low level of potential impact on the National Park boundary, SPA, SAC or Ramsar sites. Access exists from the site via Horse Close Bridge to the pedestrian and cycle walkway along the canal, providing access to the town's services to the north, and hence improving connectivity and reducing the need for travel. Acceptable visibility to site can be achieved onto Cawder Lane. Access to Keighley Road from Cawder Lane is via the existing Horse Close Bridge, which is currently restricted in terms of width. It would therefore be recommended that a bridge be built/widened to serve the new housing.

There may be areas of archaeological significance beneath the site, which subject to the outcomes of site investigations, may possibly reduce the site's area or instead require other suitable mitigation measures.

Net Developable Area: 3.422 hectares

Number of Dwellings Generated: 110 dwellings (3.422 hectares x 32 dwellings per hectare).

Development Principles:

- Ground work assessment will be required as part of the on-site works to investigate areas thought to be of archaeological significance;
- Siting and design of development on the site to conserve the setting of the conservation area, which adjoins the western boundary of the site and includes the Leeds & Liverpool Canal corridor.
- Connectivity of the canal corridor for wildlife will be enhanced through the use of sensitive planting and low level lighting within any proposed scheme.
- Development on this site will be set back from the Leeds & Liverpool Canal to provide an area of green infrastructure within the site, which will promote urban short walks for exercise & recreation.

- The site is in a prominent location. Development proposals will be carefully and sensitively designed to minimise visual impact on the character and appearance of the area, and include measures to minimise impacts on air quality, noise and light pollution.
- The site is a town centre site with very good accessibility to key services and public transport. Proposals for development will therefore maximise the opportunities for future occupiers to walk or cycle to most key services rather than using a private vehicle;
- A Flood Risk Assessment is required. Proposals for development on this site will incorporate Sustainable Urban Drainage Systems (SUDS), unless this is not possible or feasible
- Access to the site is to be gained from Cawder Lane. Access to Keighley Road from Cawder Lane is via the existing Horse Close Bridge, which is currently restricted in terms of width. Development proposals for the site will therefore demonstrate how access to the site via Horse Close Bridge can be improved (by either widening the existing bridge or the provision of a new bridge) to serve the new housing. A traffic impact assessment will be required.
- Development proposals for this site must accord with local plan policies H2, INF3 and INF6 (which set out requirements for contributions towards affordable housing, education provision and sport, open space and recreation facilities) and all other relevant local plan policies.

Craven Local Plan: Residential Site Selection Process

Settlement Name: Skipton

Site Number and Address: Cawder Gill/Horse Close

Stage 1: Settlement Level Analysis (Sustainability Appraisal)

	Sust	aina	bility /	A ppra	isal (bjec	tives															
Site reference, name/address & area	1	2	3	4	5	6	7	8	9	10	11	12	13	14	15	16	17	18	19	20	Summary of Issues and Recommendations	Mitigation and Recommendation
K114; Cawder sill/Horse Close; 9.919 a.	0	0	0	0	0	+	0	+	++	0	-	0	++	-	+	-	-	0	+	+	Level 3 (Pass): Only southern half of this site is available after a planning application for residential development was approved for the northern half (63/2015/15503). Access could be achieved via site SK124 (gargage site) or via existing reservoir track from Whinny Gill Road, which provides access to scheme 63/2015/15503. This scheme has not yet been implemented, therefore the site has been assessed on this basis. Two wooded ghylls exist on the site. One running east to west across the north boundary of the site (immediately to the south of the northern portion of SHLAA site SK116, subject to planning consent 63/2015/15503), and the other running east to west across the middle of the site. These areas are proposed as a green infrastructure corridors within the site, providing links to the existing PROW network. The site slopes steeply to the east and the most north eastern part of the site is characterised by open moorland. This area is proposed as a green infrastructure corridor linking to the area of GI proposed running east to west across the northern boundary of the site, characterised by the existing wooded ghyll. Site in FRZ1. Development is likely to have a low impact on biodiversity value.	

Result: Site performs satisfactorily in the Sustainability Analysis. The site is deemed sustainable in order to enter the **Pool of Sites** (with mitigation measures and recommendations). The site is a candidate for the Preferred Sites list for Skipton, subject to Stage 2 analysis below, and also a possible comparison of the site's merits with other sustainable sites in Skipton if a surplus of sites exists.

(I) Viability of Affordable Housing Provision

Α	. The site is likely to deliver 11 or more dwellings (irrespective of being in a designated rural area or not). Affordable housing on site is	Yes
	obtained.	
В	. The site is in a designated rural area, and is likely to deliver 6 or more dwellings. A financial contribution towards affordable housing is obtained.	
C.	The site is unlikely to deliver affordable housing (either less than 11 dwellings is likely and the site is not in a designated rural area, or less than six dwellings is likely in a designated rural area).	

(II) Site Proximity to Designated Landscape Features

Α	A. Site is likely to have potential to harm the special qualities of the designated landscapes of the YDNP or the AONB, and any harm	No
	cannot be mitigated against.	
В	3. The location of the site in the context of the settlement (i.e. north-west, central, south-east, etc.; this gives an indication of relative	South east
	proximity to YDNP or AONB, whichever is the nearest).	

(III) Site Proximity to Designated Natural Environment Features

,	A. Site is likely to have potential to harm the special qualities of the designated landscapes of the SPA, SAC or Ramsar, and any harm cannot be mitigated against.	No
	B. The location of the site in the context of the settlement (i.e. north-west, central, south-east, etc.; this gives an indication of relative	South east
	proximity to a SPA, SAC or Ramsar, whichever is the nearest).	

(IV) Site Position in relation to Health & Safety Executive (HSE) Zone

A. The site lies in the outer Health & Safety Executive zone, or not in an HSE zone.	Yes
B. The site lies in the Health & Safety Executive middle zone.	
C. The site lies in the Health & Safety Executive inner zone.	

Result: The site passes all four District Level Analyses. After a comparison with other Pool of Site options in Skipton, the site is considered suitable as one of the **Preferred Sites** in this settlement.

Narrative of Site Analysis

Sites SK124 & SK114 (Land to east of North Parade & Cawder Road garage site, Horse Close, Skipton) are being considered together as a potential housing allocation. Site SK124 is located within the west of this group of sites. The site analysis set out below relates to both these sites:

Site SK114 is a greenfield site situated in the edge of an existing residential area to the south east of Skipton. Site SK124 is a brownfield site situated in the edge of an existing residential area to the south east of Skipton. Access could be achieved via site SK124 (CDC owned garage site) or via existing reservoir track from Whinny Gill Road, which provides access to scheme 63/2015/15503, which is located in the northern section of site SK114. Note: this scheme has not yet been implemented and therefore the site has been assessed on this basis. If access to the site is achieved via site SK124 the two sites are currently in two different ownerships, however both owners have indicated that both sites are potential development sites to be sold for future development. The site is not in the north or north-east of the settlement, closest to the National Park's boundary. An area in the east of the original SHLAA site has been excluded given the topography of this part of the site (steeply sloping to the east). The eastern boundary of the site has been drawn to follow a continuation of built development given consent under application 63/2015/15503 to the north of site.

Two wooded ghylls exist on the site. One running east to west across the north boundary of the site (immediately to the south of the northern portion of SHLAA site SK116, subject to planning consent 63/2015/15503), and the other running east to west across the middle of the site. These areas are proposed as a green infrastructure corridors within the site, providing links to the existing PROW network. The site slopes steeply to the east and the most north eastern part of the site is characterised by open moorland. This area is proposed as a green infrastructure corridor linking to the area of GI proposed running east to west across the northern boundary of the site, characterised by the existing wooded ghyll.

There may be areas of archaeological significance beneath the site, which subject to the outcomes of site investigations, may possibly reduce the site's area or instead require other suitable mitigation measures. The majority of the site submitted to the SHLAA database can be utilised. This excludes the area with planning permission (63/2015/15503).

Net Developable Area: The total site allocation is 4.571ha. The net developable area of this group of sites is 3.489 hectares, which excludes 1.082ha of green infrastructure

Number of Dwellings Generated: 112 dwellings (3.489 hectares x 32 dwellings per hectare).

Development Principles (relating to sites SK124 & SK114 as a single preferred site allocation):

- Ground work assessment will be required as part of the on-site works to investigate areas thought to be of archaeological significance;
- The site is a greenfield site in a prominent location on the edge of Skipton. Development proposals for this site will incorporate landscape mitigation(s) including three green infrastructure corridors. Two existing wooded ghylls on the site in the north and central part of the site are identified as areas of green infrastructure, providing links to the existing PROW network to the north. The most north eastern part of the site is steeply sloping and characterised by open moorland. This area is proposed as a green infrastructure corridor linking to the area of GI running east to west across the northern boundary of the site.
- As the site is in a prominent location, development proposals will be carefully and sensitively designed to minimise visual impact on the character and appearance of the area, and include measures to minimise impacts on air quality, noise and light pollution.
- A Flood Risk Assessment is required. Proposals for development on this site will incorporate Sustainable Urban Drainage Systems (SUDS), unless this is not possible or feasible.
- A Landscape Visual Impact Assessment (LVIA) is required to assess the likely effects of change on the landscape as a result of the development, specifically on views into and out of the Yorkshire Dales National Park. The LVIA will help locate and design the development so that negative landscape effects are avoided, appropriately reduced or offset.
- There is a requirement for a Biodiversity Appraisal to assess the existing ecological conditions on the site. This is to be accompanied by a standardised Biodiversity Mitigation Plan (BMP) which must cover matters of both habitat and protected species, with the aim that negative effects on biodiversity are avoided or suitably offset, and enhancement effects are implemented.
- Access to the site is to be gained from the Cawder Road garage site located in the south west of the site. Alternatively there is the potential to access the site via existing reservoir track from Whinny Gill Road, which provides access to a residential scheme with consent to the north of the site. Access to Keighley Road from Cawder Lane is via the existing Horse Close Bridge, which is currently restricted in terms of width. Development

5

Craven Local Plan: Residential Site Selection Process

Settlement Name: Skipton

Site Number and Address: Garages off Cawder Road

Stage 1: Settlement Level Analysis (Sustainability Appraisal)



Result: Site performs satisfactorily in the Sustainability Analysis. The site is deemed sustainable in order to enter the **Pool of Sites** (with mitigation measures and recommendations). The site is a candidate for the Preferred Sites list for Skipton, subject to Stage 2 analysis below, and also a possible comparison of the site's merits with other sustainable sites in Skipton if a surplus of sites exists.

Stage 2: District Level Analysis

(I) Viability of Affordable Housing Provision

A.	. The site is likely to deliver 11 or more dwellings (irrespective of being in a designated rural area or not). Affordable housing on site is	No
	obtained.	
B.	. The site is in a designated rural area, and is likely to deliver 6 or more dwellings. A financial contribution towards affordable housing is	
	obtained.	

- C. The site is unlikely to deliver affordable housing (either less than 11 dwellings is likely and the site is not in a designated rural area, or less than six dwellings is likely in a designated rural area).
- (II) Site Proximity to Designated Landscape Features
- A. Site is likely to have potential to harm the special qualities of the designated landscapes of the YDNP or the AONB, and any harm cannot be mitigated against.

 B. The location of the site in the context of the settlement (i.e. north-west, central, south-east, etc.; this gives an indication of relative proximity to YDNP or AONB, whichever is the nearest).
 - (III) Site Proximity to Designated Natural Environment Features
- A. Site is likely to have potential to harm the special qualities of the designated landscapes of the SPA, SAC or Ramsar, and any harm cannot be mitigated against.

 B. The location of the site in the context of the settlement (i.e. north-west, central, south-east, etc.; this gives an indication of relative proximity to a SPA, SAC or Ramsar, whichever is the nearest).
 - (IV) Site Position in relation to Health & Safety Executive (HSE) Zone

A. The site lies in the outer Health & Safety Executive zone, or not in an HSE zone.	Yes
B. The site lies in the Health & Safety Executive middle zone.	
C. The site lies in the Health & Safety Executive inner zone.	

Result: The site does not pass all four District Level Analyses, as this site would not deliver any affordable housing, given the site size. It is envisaged that this site would be development in conjunction with site SK114 as this site would provide access to the larger site SK114 to the west. After a comparison with other Pool of Site options in Skipton, sites SK124 and SK114 are considered suitable as one of the **Preferred Sites** in this settlement.

Narrative of Site Analysis

Sites SK124 & SK114 (Land to east of North Parade & Cawder Road garage site, Horse Close, Skipton) are being considered together as a potential housing allocation. Site SK124 is located within the west of this group of sites. The site analysis set out below relates to both these sites:

Site SK124 is a brownfield site situated in the edge of an existing residential area to the south east of Skipton. Site SK114 is a greenfield site situated in the edge of an existing residential area to the south east of Skipton. The last use of the site was as a garage site o owned by Craven District Council. Access could be achieved via site SK124 or via existing reservoir track from Whinny Gill Road, which provides access to scheme 63/2015/15503, which is located in the northern section of site SK114. Note: this scheme has not yet been implemented and therefore the site has been assessed on this basis. If access to the site is achieved via site SK124 the two sites are currently in two different ownerships, however both owners have indicated that both sites are potential development sites to be sold for future development. The site is not in the north or north-east of the settlement, closest to the National Park's boundary. An area in the east of the original SHLAA site has been excluded given the topography of this part of the site (steeply sloping to the east). The eastern boundary of the site has been drawn to follow a continuation of built development given consent under application 63/2015/15503 to the north of site.

Two wooded ghylls exist on the site. One running east to west across the north boundary of the site (immediately to the south of the northern portion of SHLAA site SK116, subject to planning consent 63/2015/15503), and the other running east to west across the middle of the site. These areas are proposed as a green infrastructure corridors within the site, providing links to the existing PROW network. The site slopes steeply to the east and the most north eastern part of the site is characterised by open moorland. This area is proposed as a green infrastructure corridor linking to the area of GI proposed running east to west across the northern boundary of the site, characterised by the existing wooded ghyll.

There may be areas of archaeological significance beneath the site, which subject to the outcomes of site investigations, may possibly reduce the site's area or instead require other suitable mitigation measures. The majority of the site submitted to the SHLAA database can be utilised. This excludes the area with planning permission (63/2015/15503).

Net Developable Area: The total site allocation is 4.571ha. The net developable area of this group of sites is 3.489 hectares, which excludes 1.082ha of green infrastructure

Number of Dwellings Generated: 112 dwellings (3.489 hectares x 32 dwellings per hectare).

Development Principles (relating to sites SK124 & SK114 as a single preferred site allocation):

- Ground work assessment will be required as part of the on-site works to investigate areas thought to be of archaeological significance;
- The site is a greenfield site in a prominent location on the edge of Skipton. Development proposals for this site will incorporate landscape mitigation(s) including three green infrastructure corridors. Two existing wooded ghylls on the site in the north and central part of the site are identified as areas of green infrastructure, providing links to the existing PROW network to the north. The most north eastern part of the site is steeply sloping and characterised by open moorland. This area is proposed as a green infrastructure corridor linking to the area of GI running east to west across the northern boundary of the site.
- As the site is in a prominent location, development proposals will be carefully and sensitively designed to minimise visual impact on the character and appearance of the area, and include measures to minimise impacts on air quality, noise and light pollution.
- A Flood Risk Assessment is required. Proposals for development on this site will incorporate Sustainable Urban Drainage Systems (SUDS), unless this is not possible or feasible.
- A Landscape Visual Impact Assessment (LVIA) is required to assess the likely effects of change on the landscape as a result of the development, specifically on views into and out of the Yorkshire Dales National Park. The LVIA will help locate and design the development so that negative landscape effects are avoided, appropriately reduced or offset.
- There is a requirement for a Biodiversity Appraisal to assess the existing ecological conditions on the site. This is to be accompanied by a standardised Biodiversity Mitigation Plan (BMP) which must cover matters of both habitat and protected species, with the aim that negative effects on biodiversity are avoided or suitably offset, and enhancement effects are implemented.
- Access to the site is to be gained from the Cawder Road garage site located in the south west of the site. Alternatively there is the potential to access the site via existing reservoir track from Whinny Gill Road, which provides access to a residential scheme with consent to the north of the site. Access to Keighley Road from Cawder Lane is via the existing Horse Close Bridge, which is currently restricted in terms of width. Development proposals for the site should therefore demonstrate how access to the site via Horse Close Bridge can be improved (by either widening the existing bridge or the provision of a new bridge) to serve the new housing. A traffic impact assessment will be required.
- Development proposals for this site must accord with local plan policies H2, INF3 and INF6 (which set out requirements for contributions towards affordable housing, education provision and sport, open space and recreation facilities) and all other relevant local plan policies.

Craven Local Plan: Employment Site Selection Process

Settlement Name: Skipton

Site Number and Address: Land north of Skipton Railway Station 'B' [Broughton Road] 0.05 ha

Stage 1: Settlement Level Analysis (Sustainability Appraisal)

	Susta	ainab	oility /	Appra	isal C	bjec	tives															
Site reference,	1	2	3	4	5	6	7	8	9	10	11	12	13	14	15	16	17	18	19	20	Summary of Issues and	Mitigation and
name/address & area																					Recommendations	Recommendations
Land north of Skipton Railway Station "B"																						No longer available for allocation

Result: Site does not move past a Level 1 acknowledgement, and the site is not suitable to undergo a Sustainability Analysis. The site has been granted planning permission and redeveloped to provide an improved delivery entrance for an adjoining supermarket.

Craven Local Plan: Employment Site Selection Process

Settlement Name: Skipton

Site Number and Address: SK080, Land north of Skipton Auction Mart 1.59 ha

Stage 1: Settlement Level Analysis (Sustainability Appraisal)

Site reference,	Susta 1	ainab 2	ility A	Appra 4	isal O	bject	ives	8	9	10	11	12	13	14	15	16	17	18	19	20	Summary of Issues and	Mitigation and
name/address & area																					Recommendations	Recommendations
SK080: Land north of Skipton Auction Mart	+	+	++	++	++	+	+	++	++	0	+	+	0	0	+	-	0	-	+	+	The ELR recommends allocation of the site for employment use subject to detailed ecological, landscape and visual assessments. The site is in FZ1, outside the conservation area, adjacent to a SINC and in a prominent position at an entrance to the town. There is some archaeological interest.	comparison with

Result: Site performs satisfactorily in the Sustainability Analysis. The site is deemed sustainable in order to enter the **Pool of Sites** (with mitigation measures and recommendations). The site is a candidate for the Preferred Sites list for Skipton, subject to Stage 2 analysis below, and also a possible comparison of the site's merits with other sustainable sites in Skipton if a surplus of sites exists.

(I) Site Proximity to Designated Landscape Features

	A.	Site is likely to have potential to harm the special qualities of the designated landscapes of the YDNP or the AONB, and any harm cannot be mitigated against.	No
-	В.	The location of the site in the context of the settlement (i.e. north-west, central, south-east, etc.; this gives an indication of relative proximity to YDNP or AONB, whichever is the nearest).	North-west

(II) Site Proximity to Designated Natural Environment Features

A	A. Site is likely to have potential to harm the special qualities of the designated landscapes of the SPA, SAC or Ramsar, and any harm cannot be mitigated against.	No
E	B. The location of the site in the context of the settlement (i.e. north-west, central, south-east, etc.; this gives an indication of relative	North-west
	proximity to a SPA, SAC or Ramsar, whichever is the nearest).	

(III) Site Position in relation to Health & Safety Executive (HSE) Zone

Ī	A. The site lies in the outer Health & Safety Executive zone, or not in an HSE zone.	Yes
Ī	B. The site lies in the Health & Safety Executive middle zone.	
Ī	C. The site lies in the Health & Safety Executive inner zone.	

Result: The site passes all four District Level Analyses. However after a comparison with other Pool of Site options in Skipton, the site is not considered suitable as a **Preferred Site** in this settlement given the fact that the remaining site size excluding the proposed Local Green Space designation is in close proximity to the SINC and is within a prominent location on rising ground at the entrance to Skipton.

Craven Local Plan: Employment Site Selection Process

Settlement Name: Skipton

Site Number and Address: SK049, Land east of Skipton bypass, 23.17ha

Stage 1: Settlement Level Analysis (Sustainability Appraisal)

	Sust	ainab	oility /	Appra	isal C	bject	ives															
Site reference, name/address & area	1	2	3	4	5	6	7	8	9	10	11	12	13	14	15	16	17	18	19	20	Summary of Issues and Recommendations	Mitigation and Recommendations
SK049: Land east of Skipton bypass	++	++	++	++	++	+	+	++	-	0	+	+	0	0	+	-	0	-	+	0	The ELR recommends allocation of the site for employment led mixed use development. The site is within FZ3b and is at risk from surface water flooding and groundwater emergence, but is likely to benefit from the Skipton Flood Alleviation Scheme, which is currently under construction. The site is outside the conservation area, but in a prominent position adjacent to the bypass. The area is of some interest for sand and gravel.	Continue to consider in

Result: Site performs satisfactorily in the Sustainability Analysis. The site is deemed sustainable in order to enter the **Pool of Sites** (with mitigation measures and recommendations). The site is a candidate for the Preferred Sites list for Skipton, subject to Stage 2 analysis below, and also a possible comparison of the site's merits with other sustainable sites in Skipton if a surplus of sites exists.

(I) Site Proximity to Designated Landscape Features

A.	Site is likely to have potential to harm the special qualities of the designated landscapes of the YDNP or the AONB, and any harm cannot be mitigated against.	No
В.	The location of the site in the context of the settlement (i.e. north-west, central, south-east, etc.; this gives an indication of relative	South-west
	proximity to YDNP or AONB, whichever is the nearest).	

(II) Site Proximity to Designated Natural Environment Features

A.	Site is likely to have potential to harm the special qualities of the designated landscapes of the SPA, SAC or Ramsar, and any harm cannot be mitigated against.	No
В.	The location of the site in the context of the settlement (i.e. north-west, central, south-east, etc.; this gives an indication of relative	South-west
	proximity to a SPA, SAC or Ramsar, whichever is the nearest).	

(III) Site Position in relation to Health & Safety Executive (HSE) Zone

Ī	A. The site lies in the outer Health & Safety Executive zone, or not in an HSE zone.	Yes
Ī	B. The site lies in the Health & Safety Executive middle zone.	
Ī	C. The site lies in the Health & Safety Executive inner zone.	

Result: The site passes all four District Level Analyses. After a comparison with other Pool of Site options in Skipton, the site is considered suitable as a **Preferred Site** in this settlement.

Narrative of Site Analysis

Part of the gross site area already benefits from planning permission for mixed use development and the ELR recommends allocation of the remainder (or 'net developable area') for employment-led mixed use development. The net developable area returns a mixture of positive, negative and neutral results in the analysis. High flood risk is likely to be reduced once the current Skipton Flood Alleviation Scheme is completed and whilst the land is outside the conservation area, it is also in a prominent location adjacent to the bypass. Therefore, employment-led mixed use development is likely to require mitigation against visual impact and any residual flood risk. As such the north western section of the site area submitted to the SHLAA database can be utilised.

Total Site Allocation Area: 6.02 hectares (north western part of available SHLAA site).

Development Principles:

- Development of the site will be employment led (B1, B2, B8) to ensure the delivery of socio-economic objectives set out in the Local Plan.
- High flood risk is likely to be reduced on completion of the Skipton Flood Alleviation Scheme. However, a Flood Risk Assessment is likely to be required in order to assess any residual fluvial or surface water hazard within the site. Proposals for development on this site will incorporate Sustainable Urban Drainage Systems (SUDS), unless this is not possible or feasible.
- The site's prominent location adjacent to the bypass on the town's south-east periphery and Waltonwrays Cemetery will be addressed in the design, layout and landscaping of the development to ensure that the character and appearance of the local area and existing sensitive land uses is not adversely affected.
- Connections, including pedestrian and cycle routes to/from the town, railway station and adjacent employment and residential areas shall be created/enhanced.
- A ground conditions assessment is required to consider the potential presence of ground contaminants potentially arising from historical uses/activities in the area. Mitigation is to be provided where it is necessary.
- Development proposals on this site must accord with all relevant policies of the local plan.

Craven Local Plan: Employment Site Selection Process

Settlement Name: Skipton

Site Number and Address: SK113, Land south of Skipton Auction Mart, 3.66ha

Stage 1: Settlement Level Analysis (Sustainability Appraisal)

	Susta	ainab	ility A	Appra	isal O	bject	ives															
Site reference,	1	2	3	4	5	6	7	8	9	10	11	12	13	14	15	16	17	18	19	20	Summary of Issues and	Mitigation and
name/address & area																					Rec om mendations	Recommendations
SK113: Land south of Skipton Auction Mart	++	++	++	++	++	+	+	++	+	0	+	-	0	0	+	-				0	Conservation Area and the Leeds and Liverpool Canal, which is	mitigation:

Result: Site performs satisfactorily in the Sustainability Analysis. The site is deemed sustainable in order to enter the **Pool of Sites** (with mitigation measures and recommendations). The site is a candidate for the Preferred Sites list for Skipton, subject to Stage 2 analysis below, and also a possible comparison of the site's merits with other sustainable sites in Skipton if a surplus of sites exists.

(I) Site Proximity to Designated Landscape Features

A. Site is likely to have potential to harm the special qualities of the designation cannot be mitigated against.	ated landscapes of the YDNP or the AONB, and any harm	No
B. The location of the site in the context of the settlement (i.e. north-west, cer proximity to YDNP or AONB, whichever is the nearest).	ntral, south-east, etc.; this gives an indication of relative	West

(II) Site Proximity to Designated Natural Environment Features

Site is likely to have potential to harm the special qualities of the designated landscapes of the SPA, SAC or Ramsar, and any harm cannot be mitigated against.	No
The location of the site in the context of the settlement (i.e. north-west, central, south-east, etc.; this gives an indication of relative proximity to a SPA, SAC or Ramsar, whichever is the nearest).	West

(III) Site Position in relation to Health & Safety Executive (HSE) Zone

Ī	A. The site lies in the outer Health & Safety Executive zone, or not in an HSE zone.	Yes
Ī	B. The site lies in the Health & Safety Executive middle zone.	
Ī	C. The site lies in the Health & Safety Executive inner zone.	

Result: The site passes all four District Level Analyses. After a comparison with other Pool of Site options in Skipton, the site is considered suitable as a **Preferred Site** in this settlement.

Narrative of Site Analysis

The site returns mostly positive results in the analysis, with some negative and neutral results. Flood risk is mostly low with some higher risk areas within the site. The ELR recommends allocation for employment use. However, due to some sensitive aspects of the site's location, any development is likely to require the incorporation of mitigation measures relating to flood risk, visual impact and heritage impact – particularly the impact on the setting of Skipton Conservation Area, the Leeds and Liverpool Canal and any archaeological remains.

Total Site Allocation Area: 3.01 hectares

Development Principles:

- A Flood Risk Assessment is required, as fluvial and surface water hazards have been identified within parts of the site. Proposals for development on this site will incorporate Sustainable Urban Drainage Systems (SUDS), unless this is not possible or feasible;
- The site adjoins the Skipton Conservation Area and is in a prominent location on the Leeds & Liverpool Canal at an important gateway to the town. Therefore, the developer is required to carry out a detailed assessment of the likely impact of development on the character and appearance of area, including the conservation area and its setting, and to incorporate any necessary mitigation measures into the proposals. Special attention will be paid to the proposed siting, design, layout and landscaping of development to ensure that the character and appearance of the area is not adversely affected with any buildings set back from the canal by at least 15 metres.
- Measures to enhance connectivity of the canal corridor for wildlife through the use of sensitive planting and low level lighting shall be designed into any proposed scheme;
- An existing PROW runs along the eastern boundary of the site. Proposals will incorporate the route of this PROW in order to maintain this link from the site to the wider existing PROW network.
- The developer is required to arrange an investigation and assessment of the site's archaeological interest, which may necessitate the carrying out of ground works before and/or during development. The findings of the investigation and assessment will be taken into account in the proposals and any necessary mitigation measures will be incorporated into the development, in the interests of archaeological conservation.
- Development proposals on this site must accord with all relevant policies of the local plan

Craven Local Plan: Employment Site Selection Process

Settlement Name: Skipton

Site Number and Address: SK135, Skipton Rock Quarry, 4.21 ha

Stage 1: Settlement Level Analysis (Sustainability Appraisal)

	Sust	ainab	ility A	Appra	isal O	bject	ives															
Site reference, name/address & area	1	2	3	4	5	6	7	8	9	10	11	12	13	14	15	16	17	18	19	20	Summary of Issues and Recommendations	Mitigation and Recommendations
SK135: Skipton Rock Quarry	+	+				+	+	++	+	+	++	+	0	0	+	-	0	-	+	0	lorrier quarry workings, arriver yard and some woodiand) for	Continue to consider in comparison with other sites and with mitigation: 2,3

Result: Site performs satisfactorily in the Sustainability Analysis. The site is deemed sustainable in order to enter the **Pool of Sites** (with mitigation measures and recommendations). The site is a candidate for the Preferred Sites list for Skipton, subject to Stage 2 analysis below, and also a possible comparison of the site's merits with other sustainable sites in Skipton if a surplus of sites exists.

(I) Site Proximity to Designated Landscape Features

A.	Site is likely to have potential to harm the special qualities of the designated landscapes of the YDNP or the AONB, and any harm	No	l
	cannot be mitigated against.		l
В.	The location of the site in the context of the settlement (i.e. north-west, central, south-east, etc.; this gives an indication of relative	North-east	l
	proximity to YDNP or AONB, whichever is the nearest).		ı

(II) Site Proximity to Designated Natural Environment Features

A.	Site is likely to have potential to harm the special qualities of the designated landscapes of the SPA, SAC or Ramsar, and any harm cannot be mitigated against.	No
В.	The location of the site in the context of the settlement (i.e. north-west, central, south-east, etc.; this gives an indication of relative	North-east
	proximity to a SPA, SAC or Ramsar, whichever is the nearest).	

(III) Site Position in relation to Health & Safety Executive (HSE) Zone

Ī	A. The site lies in the outer Health & Safety Executive zone, or not in an HSE zone.	Yes
Ī	B. The site lies in the Health & Safety Executive middle zone.	
Ī	C. The site lies in the Health & Safety Executive inner zone.	

Result: The site passes all four District Level Analyses. After a comparison with other Pool of Site options in Skipton, the site is considered suitable as a **Preferred Site** in this settlement.

Narrative of Site Analysis

The site returns a mixture of positive, negative and neutral results in the analysis. Advantages of the site include low flood risk, with some surface water and groundwater issues, and nil impact on the conservation area. However, the site is adjacent to a SINC and contains some woodland. The ELR's recommendation to allocate the site for B2 and/or B8 employment use is subject to a detailed ecological appraisal. Any resulting development is likely to require mitigation against biodiversity impact and non-fluvial flood risk. As such the northern section of the site area submitted to the SHLAA database can be utilised.

Total Site Allocation Area: 1.064 hectares (northern part of available SHLAA site).

Development Principles:

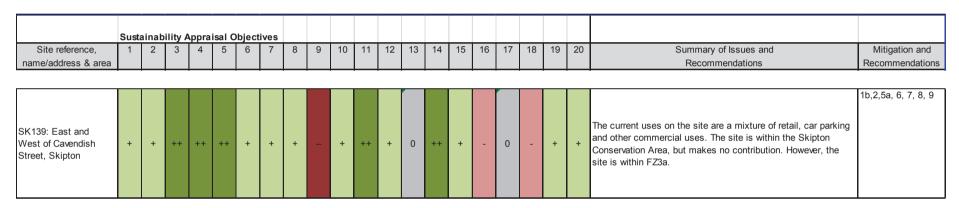
- A Flood Risk Assessment is required, as a surface water hazard has been identified within part of the site. Proposals for development on this site will incorporate Sustainable Urban Drainage Systems (SUDS), unless this is not possible or feasible;
- An existing PROW runs from east to west across the site in the north. Proposals will incorporate the route of this PROW in order to maintain this link from the site to the wider existing PROW network.
- There is a requirement for a Biodiversity Appraisal to assess the existing ecological conditions on the site, including biodiversity within the adjoining SINC. This is to be accompanied by a standardised Biodiversity Mitigation Plan (BMP) which must cover matters of both habitat and protected species, with the aim that negative effects on biodiversity are avoided or suitably offset, and enhancement effects are implemented.
- Development proposals on this site must accord with all relevant policies of the local plan.

Craven Local Plan: Employment Site Selection Process

Settlement Name: Skipton

Site Number and Address: East & West of Cavendish Street, Skipton 1.955 ha

Stage 1: Settlement Level Analysis (Sustainability Appraisal)



Result: Site performs satisfactorily in the Sustainability Analysis. The site is deemed sustainable in order to enter the **Pool of Sites** (with mitigation measures and recommendations). The site is a candidate for the Preferred Sites list for Skipton, subject to Stage 2 analysis below, and also a possible comparison of the site's merits with other sustainable sites in Skipton if a surplus of sites exists.

(I) Site Proximity to Designated Landscape Features

A.	Site is likely to have potential to harm the special qualities of the designated landscapes of the YDNP or the AONB, and any harm cannot be mitigated against.	No
В.	The location of the site in the context of the settlement (i.e. north-west, central, south-east, etc.; this gives an indication of relative	Central
	proximity to YDNP or AONB, whichever is the nearest).	

(II) Site Proximity to Designated Natural Environment Features

ative	Central
ıti	ve

(III) Site Position in relation to Health & Safety Executive (HSE) Zone

	A. The site lies in the outer Health & Safety Executive zone, or not in an HSE zone.	Yes
ſ	B. The site lies in the Health & Safety Executive middle zone.	
ſ	C. The site lies in the Health & Safety Executive inner zone.	

Result: The site passes all four District Level Analyses. After a comparison with other Pool of Site options in Skipton, the site is considered suitable as a **Preferred Site** in this settlement.

Narrative of Site Analysis

The site returns a mixture of positive, negative and neutral results in the analysis. Advantages of the site include its central location and the opportunity it presents to improve the conservation area. The site is at a higher risk of flooding, however the recently completed Skipton flood alleviation scheme will have an impact on this site in terms of current flood risk. The site is already occupied by existing retail and commercial businesses. In addition there is an existing car park on the site. This site provides an opportunity to regenerate this central area of Skipton to include retail (A1) commercial led missed use and car parking. As a result, the site is not preferred as an employment land allocation, but proposed as a designation as a mixed-use regeneration development opportunity.

Net Developable Area: 1.995 hectares, if redeveloped

Development Principles:

• A retail/commercial led mixed use regeneration opportunity area on land east and west of Cavendish Street, Skipton offering potential to enhance this part of the town. The site provides opportunities to address identified retail capacity requirements in Skipton, provide improvements to environmental quality and enhance connections in the town. Proposals will take account of the following development principles:

Use(s)

- The site will be re-developed for a retail and commercial-led mix of uses that complement and underpin the role and function of this part of Skipton whilst supporting the town centre as a whole;
- Proposals will provide for retail-led floorspace that takes account of the convenience and comparison retail capacity as identified in the 2016 Retail and Leisure Study;

Flood risk mitigation

- A Flood Risk Assessment is required and proposals will need to address and mitigate flood risk including making use of Sustainable Urban Drainage Systems (SUDS) to mitigate run off and localised flood risk, if possible and feasible;
- Proposals will take account of the presence of Eller Beck and the related flood alleviation works that apply to part of the opportunity area;

Heritage significance considerations

• A ground work assessment will be required as part of the on-site works to investigate areas of potential archaeological significance;

- Proposals will take account of and understand the significance of the Conservation Area designation that applies to part of the regeneration opportunity area;
- Regeneration proposals will take account of the setting and significance of surrounding Listed Buildings;
- The eastern boundary wall will be retained as part of the overall development but improved permeability through it will be considered. Other stone boundary walls throughout the site will be conserved;
- Important views over the site to Christ Church, Belle Vue Mills and the mill chimney will be retained.

Leeds Liverpool Canal

- Proposals will take account of the setting and significance of the Leeds-Liverpool canal as a community and tourism asset, and a local transport corridor;
- Proposals will take account of the potential for access and permeability to and from the Leeds Liverpool canal towpath;

Ground Conditions

- A ground conditions assessment is required to consider the potential presence of ground contaminants potentially arising from historical uses/activities in the opportunity area;
- Mitigation is to be provided where it is necessary;

Access

- Principal vehicular access to be gained from Cavendish Street, Broughton Road;
- Pedestrian access to be gained from Leeds Liverpool Canal, Gallows Bridge and to link to the bus station and town centre;
- Secondary access could be gained from Cross Street, and/or Gas Street;

Masterplanning

A Masterplan for the opportunity area, including the incorporation of the development and design principles detailed above, will be produced in collaboration with, and to the satisfaction of, the local planning authority and other key stakeholders. Development proposals will be expected to accord with the principles of the Masterplan. Regeneration will not occur on a piecemeal basis and a comprehensive approach is expected.

Development proposals for this site must accord with relevant local plan policies.



Craven Local Plan: Employment Site Selection Process

Settlement Name: Skipton

Site Number and Address: Land north of Skipton Railway Station 'A' [Carleton New Road] 0.31 ha

Stage 1: Settlement Level Analysis (Sustainability Appraisal)

	Sust	ainab	ility A	ppra	isal O	bject	ives															
Site reference, name/address & area	1	2	3	4	5	6	7	8	9	10	11	12	13	14	15	16	17	18	19	20	Summary of Issues and Recommendations	Mitigation and Recommendations
Land north of Skipton Railway Station "A"	0	0	++	++	++	+	+	+		+	++	+	0	++	+	-	0	-	+		The site is already in employment use and the ELR recommends allocation for mixed use employment led development. The site is within the Skipton Conservation Area, but makes no contribution. However, the site is within FZ3a.	Continue to consider in comparison with other sites and with mitigation: 1b,2,5a

Result: Site performs satisfactorily in the Sustainability Analysis. The site is deemed sustainable in order to enter the **Pool of Sites** (with mitigation measures and recommendations). The site is a candidate for the Preferred Sites list for Skipton, subject to Stage 2 analysis below, and also a possible comparison of the site's merits with other sustainable sites in Skipton if a surplus of sites exists.

Stage 2: District Level Analysis

(I) Site Proximity to Designated Landscape Features

A. Site is likely to have potential to harm the special qualities of the designated landscapes of the YDNP or the AONB, and a cannot be mitigated against.	iny harm No
B. The location of the site in the context of the settlement (i.e. north-west, central, south-east, etc.; this gives an indication of relaproximity to YDNP or AONB, whichever is the nearest).	ative Central

(II) Site Proximity to Designated Natural Environment Features

Site is likely to have potential to harm the special qualities of the designated landscapes of the SPA, SAC or Ramsar, and any harm cannot be mitigated against.	No
The location of the site in the context of the settlement (i.e. north-west, central, south-east, etc.; this gives an indication of relative proximity to a SPA, SAC or Ramsar, whichever is the nearest).	Central

(III) Site Position in relation to Health & Safety Executive (HSE) Zone

A. The site lies in the outer Health & Safety Executive zone, or not in an HSE zone.	Yes
B. The site lies in the Health & Safety Executive middle zone.	
C. The site lies in the Health & Safety Executive inner zone.	

Result: The site passes all four District Level Analyses. After a comparison with other Pool of Site options in Skipton, the site is not considered suitable as a **Preferred Site** in this settlement. [If a Preferred Site after comparison, explain in the narrative below, and if not a Preferred Site after comparison, explain comparative reasons here in the context of the settlement's chosen Preferred Sites]

Narrative of Site Analysis

The site returns a mixture of positive, negative and neutral results in the analysis. Advantages of the site include its central location and the opportunity it presents to improve the conservation area. However, the site is at a higher risk of flooding. The ELR notes that the site is already occupied by existing businesses and that the net developable area is therefore nil. Whilst the site's greatest potential may not lie in delivering B1, B2 or B8 employment uses, it may have a role in helping to regenerate this part of the town, which includes the canal and railway station, through mixed-use redevelopment. As a result, the site is not preferred as an employment land allocation, but designation as a mixed-use redevelopment opportunity may be appropriate.

Net Developable Area: 0.31 hectares, if redeveloped

Development Principles:

• A retail/commercial led mixed use regeneration opportunity area on land east and west of Cavendish Street, Skipton offering potential to enhance this part of the town. The site provides opportunities to address identified retail capacity requirements in Skipton, provide improvements to environmental quality and enhance connections in the town. Proposals will take account of the following development principles:

Use(s)

- The site will be re-developed for a retail and commercial-led mix of uses that complement and underpin the role and function of this part of Skipton whilst supporting the town centre as a whole;
- Proposals will provide for retail-led floorspace that takes account of the convenience and comparison retail capacity as identified in the 2016 Retail and Leisure Study;

Flood risk mitigation

- A Flood Risk Assessment is required and proposals will need to address and mitigate flood risk including making use of Sustainable Urban Drainage Systems (SUDS) to mitigate run off and localised flood risk, if possible and feasible;
- Proposals will take account of the presence of Eller Beck and the related flood alleviation works that apply to part of the opportunity area;

Heritage significance considerations

- A ground work assessment will be required as part of the on-site works to investigate areas of potential archaeological significance;
- Proposals will take account of and understand the significance of the Conservation Area designation that applies to part of the regeneration opportunity area;

- Regeneration proposals will take account of the setting and significance of surrounding Listed Buildings;
- The eastern boundary wall will be retained as part of the overall development but improved permeability through it will be considered. Other stone boundary walls throughout the site will be conserved;
- Important views over the site to Christ Church, Belle Vue Mills and the mill chimney will be retained.

Leeds Liverpool Canal

- Proposals will take account of the setting and significance of the Leeds-Liverpool canal as a community and tourism asset, and a local transport corridor;
- Proposals will take account of the potential for access and permeability to and from the Leeds Liverpool canal towpath;

Ground Conditions

- A ground conditions assessment is required to consider the potential presence of ground contaminants potentially arising from historical uses/activities in the opportunity area;
- Mitigation is to be provided where it is necessary;

Access

- Principal vehicular access to be gained from Cavendish Street, Broughton Road;
- Pedestrian access to be gained from Leeds Liverpool Canal, Gallows Bridge and to link to the bus station and town centre;
- Secondary access could be gained from Cross Street, and/or Gas Street;

Masterplanning

A Masterplan for the opportunity area, including the incorporation of the development and design principles detailed above, will be produced in collaboration with, and to the satisfaction of, the local planning authority and other key stakeholders. Development proposals will be expected to accord with the principles of the Masterplan. Regeneration will not occur on a piecemeal basis and a comprehensive approach is expected.

Development proposals for this site must accord with relevant local plan policies.

Site Assembly, Delivery

The opportunity area is in a range of ownerships and assembling the site will influence delivery timescales. Site assembly powers will be considered for use where it is expedient, appropriate and necessary for regeneration to succeed. Craven District Council is owner of part of the regeneration opportunity area.

Settlement Name: SG018

Site Number and Address: NYCC Depot, north of King's Mill.

Stage 1: Settlement Level Analysis (Sustainability Appraisal)

	Sust	ainab	oility A	Appra	isal C	Object	ives															
Site reference,	1	2	3	4	5	6	7	8	9	10	11	12	13	14	15	16	17	18	19	20	Summary of Issues and	Mitigation and
name/address & area																					Recommendations	Recommendations
SG018 NYCC Depot, north of King's Mill, Settle 0.526 ha.																					Level 1: The site contains less than 0.1 hectares of land that is at the lowest risk of flooding (flood zone 1)	

Result: The site does not proceed to Sustainability Analysis as it contains less than 0.1ha of land that is at the lowest risk of flooding. The site will therefore not be subject to Stage 2 analysis.

Settlement Name: Settle

Site Number and Address: SG029, CDC garaging and car parking, Ingfield Lane.

Stage 1: Settlement Level Analysis (Sustainability Appraisal)

	Susta	ainab	oility /	Appra	isal (Object	ives															
Site reference,	1	2	3	4	5	6	7	8	9	10	11	12	13	14	15	16	17	18	19	20	Summary of Issues and	Mitigation and
name/address & area																					Recommendations	Recommendations
SG029 CDC garaging and car parking, Ingfield Lane, Settle 0.17 ha.																					Level 1: Once area covered by planning permission for sheltered housing (62/2011/11789) and access to Pools Row is excluded, the site is below 0.1 hectares in size and is not capable of accommodating at least 5 dwellings.	

Result: The site does not proceed to Sustainability Analysis as it contains less than 0.1ha of uncommitted land and is therefore not capable of accommodating at least 5 dwellings. The site will therefore not be subject to Stage 2 analysis.

Settlement Name: Settle

Site Number and Address: SG031 Access road and amenity area, Ingfield Lane.

Stage 1: Settlement Level Analysis (Sustainability Appraisal)

	Sus	taina	bility	Appr	aisal	Objec	ctives															
Site reference, name/address & area	1	2	3	4	5	6	7	8	9	10	11	12	13	14	15	16	17	18	19	20	Summary of Issues and Recommendations	Mitigation and Recommendations
SG031 Access road and amenity area, Ingfield Lane, Settle 0.231 ha.																					Level 1 : Once area covered by planning permission for sheltered housing (62/2011/11789) and highways are excluded, the site is below 0.1 hectares in size and is not capable of accommodating at least 5 dwellings.	

Result: The site does not proceed to Sustainability Analysis as it contains less than 0.1ha of uncommitted land and is therefore not capable of accommodating at least 5 dwellings. The site will therefore not be subject to Stage 2 analysis.

Settlement Name: Settle

Site Number and Address: SG049; Land opposite Langcliffe Lodge, north east of Watershed Mill Business Centre.

Stage 1: Settlement Level Analysis (Sustainability Appraisal)

	Susta	ainab	ility /	Appra	isal C	bject	ives															
Site reference,	1	2	3	4	5	6	7	8	9	10	11	12	13	14	15	16	17	18	19	20	Summary of Issues and	Mitigation and
name/address & area																					Recommendations	Recommendations
SG049 Land opposite Langcliffe Lodge, north east of Watershed Mill Business Centre, Settle 0.776 ha.																					Level 1: The site is not located within, adjoining or adjacent to a principal town, key service centre, local service centre or service village identified in the local plan settlement hierarchy.	

Result: Site does not move past a Level 1 acknowledgement, and the site is not suitable to undergo a Sustainability Analysis as the site is judged to be located at an inappropriate distance from the built up area of the settlement in the Spatial Strategy.

Settlement Name: Settle

Site Number and Address: SG065; Gas Works House, Station Road.

Stage 1: Settlement Level Analysis (Sustainability Appraisal)

	Sust	ainab	ility /	Appra	isal C	Object	tives															
Site reference,	1	2	3	4	5	6	7	8	9	10	11	12	13	14	15	16	17	18	19	20	Summary of Issues and	Mitigation and
name/address & area																					Recommendations	Recommendations
	1	I	ı	1	I	I	1	I	1		ı	ı			ı	ı	ı			1	T	-
SG065 Gas Works House, Station Road, Settle 0.212 ha.																					Level 1 : The site contains less than 0.1 hectares of land that is at the lowest risk of flooding (flood zone 1).	

Result: Site does not move past a Level 1 acknowledgement, and the site is not suitable to undergo a Sustainability Analysis as the site has less than 0.1 hectares in Flood Risk Zone 1.

Settlement Name: Settle

Site Number and Address: SG069; Yorkshire Water Depot, Victoria Street.

Stage 1: Settlement Level Analysis (Sustainability Appraisal)

	Sust	ainab	ility A	Appra	isal (Object	ives															
Site reference,	1	2	3	4	5	6	7	8	9	10	11	12	13	14	15	16	17	18	19	20	Summary of Issues and	Mitigation and
name/address & area																					Recommendations	Recommendations
SG069 Yorkshire Water Depot, Victoria Street, Settle 0.06ha																					Level 1: The site is at less than 0.1 hectares in size and is incapable of accommodating at least 5 dwellings.	

Result: Site does not move past a Level 1 acknowledgement, and the site is not suitable to undergo a Sustainability Analysis as the site has an overall site size less than 0.1 hectares, and/or cannot accommodate five or more dwellings.

Settlement Name: Settle

Site Number and Address: SG077; Land to the east of The Sidings Industrial Estate.

Stage 1: Settlement Level Analysis (Sustainability Appraisal)

	Sust	ainab	oility /	Appra	isal O	bject	ives															
Site reference,	1	2	3	4	5	6	7	8	9	10	11	12	13	14	15	16	17	18	19	20	Summary of Issues and	Mitigation and
name/address & area																					Recommendations	Recommendations
SG077 Land to the east of The Sidings Industrial Estate, Settle 0.058 ha.																					Level 1: The site is less than 0.1 hectares in size and is not capable of accommodating at least 5 dwellings.	

Result: Site does not move past a Level 1 acknowledgement, and the site is not suitable to undergo a Sustainability Analysis as the site has an overall site size less than 0.1 hectares, and/or cannot accommodate five or more dwellings.

Settlement Name: Settle

Site Number and Address: SG081; Land to south of Runley Mill and east of A65.

Stage 1: Settlement Level Analysis (Sustainability Appraisal)

	Sust	ainab	oility A	Appra	isal C	Object	ives															
Site reference,	1	2	3	4	5	6	7	8	9	10	11	12	13	14	15	16	17	18	19	20	Summary of Issues and	Mitigation and
name/address & area																					Recommendations	Recommendations
SG081 Land to south of Runley Mill and east of A65, Settle 3.568 ha.																					Level 1: The site does not contain at least 0.1 hectares of land that is at the lowest risk of flooding (flood zone 1).	

Result: Site does not move past a Level 1 acknowledgement, and the site is not suitable to undergo a Sustainability Analysis as the site has less than 0.1 hectares in Flood Risk Zone 1.

Settlement Name: Settle

Site Number and Address: SG082; Land to the southwest of Anley Hall and East of the River Ribble.

Stage 1: Settlement Level Analysis (Sustainability Appraisal)

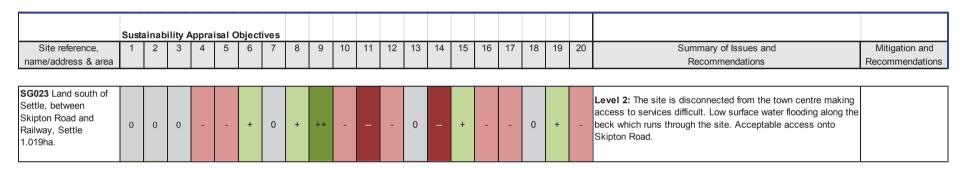
	Sust	ainab	oility .	Appra	isal O	bjecti	ives															
Site reference,	1	2	3	4	5	6	7	8	9	10	11	12	13	14	15	16	17	18	19	20	Summary of Issues and	Mitigation and
name/address & area																					Recommendations	Recommendations
SG082 Land to the southwest of Anley Hall and East of the River Ribble, Settle 8.133 ha.																					Level 1: The site does not contain at least 0.1 hectares of land that is at the lowest risk of flooding (flood zone 1).	

Result: Site does not move past a Level 1 acknowledgement, and the site is not suitable to undergo a Sustainability Analysis as the site has less than 0.1 hectares in Flood Risk Zone 1.

Settlement Name: Settle

Site Number and Address: SG023; Land south of Settle, between Skipton Road and Railway.

Stage 1: Settlement Level Analysis (Sustainability Appraisal)



Result: Site does not perform to an adequate standard in the Sustainability Analysis, and the site is not deemed sustainable in order to enter the **Pool of Sites**. The site has numerous negatives, which outnumber the positives for the site, including the site's unsustainable location which is disconnected from the town centre making it difficult to access services and facilities.

Settlement Name: Settle

Site Number and Address: SG026; Land south of the Falcon Hotel, Skipton Road.

Stage 1: Settlement Level Analysis (Sustainability Appraisal)

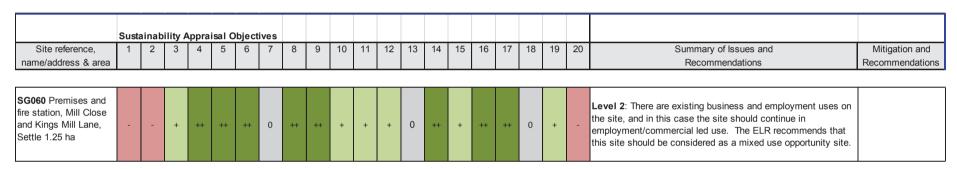
	Sust	ainab	ility /	Appra	isal (Object	ives															
Site reference, name/address & area	1	2	3	4	5	6	7	8	9	10	11	12	13	14	15	16	17	18	19	20	Summary of Issues and Recommendations	Mitigation and Recommendation
Tarrio addisco a disc																					1 doon mondations	recommendation
SG026 Land south of he Falcon Hotel, Skipton Road, Settle 0.341 ha	0	0	0	0	0	+	0	+	++	-	-	+	0	+	+	0	0	0	+	-	Level 2: The site falls within FRZ1. The site is in good proximity to the town centre to enable access to services and facilities. There are suitable access points. However, the site is in close proximity to the Falcon Manor Hotel, a grade II listed building, and allows views out to the fields to the south of the hotel which are identified as making a strong contribution to the Settle-Carlisle Conservation Area. The HIA states that the north west corner of these fields which form part of SHLAA site SG025 should be left undeveloped to allow views through from the Falcon Manor. Following the same reasoning, similar consideration should be taken with respect to this site (SG026) which lies directly to the north of SG025 and south of the Falcon Manor Hotel, in terms of allowing sightlines through from the Falcon Manor Hotel to the southern fields beyond.	, ,

Result: Site does not perform to an adequate standard in the Sustainability Analysis, and the site is not deemed sustainable in order to enter the **Pool of Sites**. Keeping the site undeveloped allows for important sightlines to be retained from the Grade II listed Falcon Manor Hotel to the north, through to the fields to the south, which are identified as making a strong contribution to the Settle Carlisle Conservation Area.

Settlement Name: SG060

Site Number and Address: SG060; Premises and fire station, Mill Close and Kings Mill Lane.

Stage 1: Settlement Level Analysis (Sustainability Appraisal)

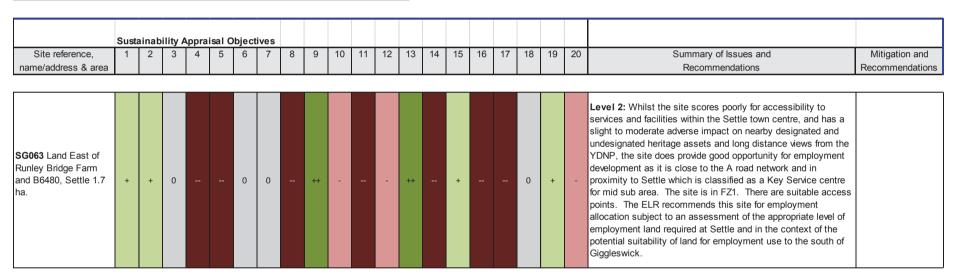


Result: Although the site performs to an adequate standard in the Sustainability Analysis, the site is not deemed suitable to enter the **Pool of Sites** because the ELR recommends that this site should be considered for employment.

Settlement Name: Settle

Site Number and Address: SG063; Land East of Runley Bridge Farm and B6480.

Stage 1: Settlement Level Analysis (Sustainability Appraisal)

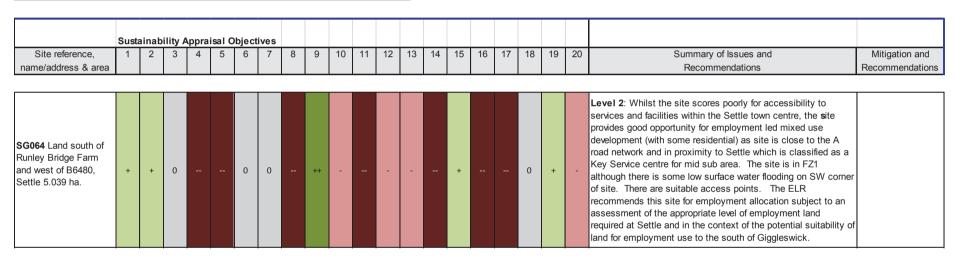


Result: Site does not perform to an adequate standard in the Sustainability Analysis, and the site is not deemed sustainable in order to enter the **Pool of Sites** as it is located a considerable distance from the town centre and ease of access to services and facilities is limited.

Settlement Name: Settle

Site Number and Address: SG064; Land south of Runley Bridge Farm and west of B6480.

Stage 1: Settlement Level Analysis (Sustainability Appraisal)

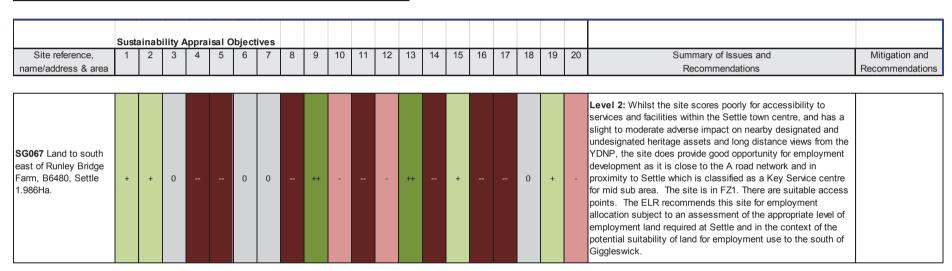


Result: Site does not perform to an adequate standard in the Sustainability Analysis, and the site is not deemed sustainable in order to enter the **Pool of Sites** as it is located a considerable distance from the town centre and ease of access to services and facilities is limited.

Settlement Name: Settle

Site Number and Address: SG067; Land to south east of Runley Bridge Farm, B6480.

Stage 1: Settlement Level Analysis (Sustainability Appraisal)



Result: Site does not perform to an adequate standard in the Sustainability Analysis, and the site is not deemed sustainable in order to enter the **Pool of Sites** as it is located a considerable distance from the town centre and ease of access to services and facilities is limited.

Settlement Name: Settle

Site Number and Address: SG074, Land to southern end of Sowarth Field Industrial Estate.

Stage 1: Settlement Level Analysis (Sustainability Appraisal)

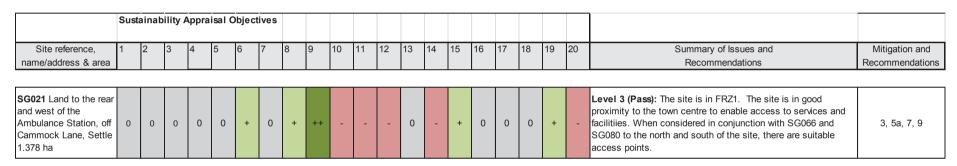
	Sust	ainab	ility /	Appra	isal C	bject	ives															
Site reference,	1	2	3	4	5	6	7	8	9	10	11	12	13	14	15	16	17	18	19	20	Summary of Issues and	Mitigation and
name/address & area																					Recommendations	Recommendations
SG074 Land to southern end of Sowarth Field Industrial Estate, Settle 0.173 ha.	-	-	+	+	+	++	0		-	+	+	+	0	+	+	+	+	0	+		Level 2 : The western half of the site falls within FZ3a. The site is landlocked as there is no available access to the site. There are existing business and employment uses on the site. The ELR recommends that the site should continue in employment use.	

Result: Site does not perform to an adequate standard in the Sustainability Analysis, and the site is not deemed sustainable in order to enter the **Pool of Sites**. The site has no direct access onto the adopted road network. The ELR recommends that the site should be retained and protected for employment use.

Settlement Name: Settle

Site Number and Address: SG021, Land to the rear and west of the Ambulance Station, off Cammock Lane.

Stage 1: Settlement Level Analysis (Sustainability Appraisal)



Result: Site performs satisfactorily in the Sustainability Analysis. The site is deemed sustainable in order to enter the **Pool of Sites** (with mitigation measures and recommendations). The site is a candidate for the Preferred Sites list for Settle, subject to Stage 2 analysis below, and also a possible comparison of the site's merits with other sustainable sites in Settle if a surplus of sites exists.

Stage 2: District Level Analysis

(I) Viability of Affordable Housing Provision

A.	The site is likely to deliver 11 or more dwellings (irrespective of being in a designated rural area or not). Affordable housing on site is	
	obtained.	
B.	The site is in a designated rural area, and is likely to deliver 6 or more dwellings. A financial contribution towards affordable housing is	Yes
	obtained.	

- C. The site is unlikely to deliver affordable housing (either less than 11 dwellings is likely and the site is not in a designated rural area, or less than six dwellings is likely in a designated rural area).
- (II) Site Proximity to Designated Landscape Features
- A. Site is likely to have potential to harm the special qualities of the designated landscapes of the YDNP or the AONB, and any harm cannot be mitigated against.

 B. The location of the site in the context of the settlement (i.e. north-west, central, south-east, etc.; this gives an indication of relative proximity to YDNP or AONB, whichever is the nearest).
 - (III) Site Proximity to Designated Natural Environment Features
- A. Site is likely to have potential to harm the special qualities of the designated landscapes of the SPA, SAC or Ramsar, and any harm cannot be mitigated against.

 B. The location of the site in the context of the settlement (i.e. north-west, central, south-east, etc.; this gives an indication of relative proximity to a SPA, SAC or Ramsar, whichever is the nearest).
 - (IV) Site Position in relation to Health & Safety Executive (HSE) Zone

A. The site lies in the outer Health & Safety Executive zone, or not in an HSE zone.	Yes
B. The site lies in the Health & Safety Executive middle zone.	
C. The site lies in the Health & Safety Executive inner zone.	

Result: The site passes all four District Level Analyses. After a comparison with other Pool of Site options in Settle, the site is considered suitable as one of the **Preferred Sites** in this settlement.

Narrative of Site Analysis

Site SG021 has numerous positive aspects which have determined the site's selection as a Preferred Site. The site is situated directly to the south-west of the town's built up area, which allows easy access to the town's services, and hence improving connectivity and reducing the need for travel. The site has an existing, safe access with good sightlines available. The site also performs satisfactorily regarding the District level analysis.

The site would be considered in conjunction with parts of SG066 and SG080. The part of SG021 which joins SG066 and SG080 would be utilised for development. The remainder (i.e. to the east of Penny Green and to the north of SG066) is not considered suitable for development due to topographical and landscape issues. Taking the above into account the middle section of the site area submitted to the SHLAA database, which connects SG066 and SG080, should be utilised.

Net Developable Area: 0.134 hectares (middle section of available SHLAA site).

Number of Dwellings Generated: 4 dwellings (0.134 hectares at 32 dwellings per hectare)

Development Principles for SG021, SG066, SG080:

- The site is a greenfield site in a prominent location on the edge of Settle. Development proposals for this site will incorporate biodiversity and landscape mitigation(s) including a green infrastructure corridor along the south-eastern border of the net developable area of the site, to mitigate impact on the Settle-Carlisle Conservation Area to the east, and wider views of the site from the National Park. Existing dry stone boundary walls to be retained on site.
- A Landscape Visual Impact Assessment (LVIA) is required to assess the likely effects of change on the landscape as a result of the development, specifically on views into and out of the Yorkshire Dales National Park. The LVIA will help locate and design the development so that negative landscape effects are avoided, appropriately reduced or offset.
- There is a requirement for a Biodiversity Appraisal to assess the existing ecological conditions on the site. This is to be accompanied by a standardised Biodiversity Mitigation Plan (BMP) which must cover matters of both habitat and protected species, with the aim that negative effects on biodiversity are avoided or suitably offset, and enhancement effects are implemented.
- A hydrological investigation and bird survey in relation to impacts on River Ribble (Long Preston Deeps SSSI) is required.
- Siting and design of development on the site to conserve the significance of heritage assets near the site and their settings.
- As the site is in a prominent location, development proposals will be carefully and sensitively designed to minimise visual impact on the character and appearance of the area, and include measures to minimise impacts on air quality, noise and light pollution.

- A Flood Risk Assessment is required. Proposals for development on this site will incorporate Sustainable Urban Drainage Systems (SUDS), unless this is not possible or feasible.
- Access to the site is to be gained from Penny Green and/or the B6480. Any new access road from the B6480 will not be included in the net developable area of the site and will be sensitively designed and extensively landscaped including tree planting to minimise and mitigate impact on the nearby conservation area and the B6480, as a main road approach into Settle.
- Development proposals for this site must accord with local plan policies H2, INF3 and INF6 (which set out requirements for contributions towards affordable housing, education provision and sport, open space and recreation facilities) and all other relevant local plan policies.

Settlement Name: Settle

Site Number and Address: SG025; Land to the south of Ingfield Lane, Settle

Stage 1: Settlement Level Analysis (Sustainability Appraisal)



Result: Site performs satisfactorily in the Sustainability Analysis. The site is deemed sustainable in order to enter the **Pool of Sites** (with mitigation measures and recommendations). The site is a candidate for the Preferred Sites list for Settle, subject to Stage 2 analysis below, and also a possible comparison of the site's merits with other sustainable sites in Settle if a surplus of sites exists.

Stage 2: District Level Analysis

(I) Viability of Affordable Housing Provision

	Α.	The site is likely to deliver 11 or more dwellings (irrespective of being in a designated rural area or not). Affordable housing on site is	Yes
		obtained.	
ſ	В.	The site is in a designated rural area, and is likely to deliver 6 or more dwellings. A financial contribution towards affordable housing is	

obtained.	
C. The site is unlikely to deliver affordable housing (either less than 11 dwellings is likely and the site is not in a designated rural area, or	
less than six dwellings is likely in a designated rural area).	

(II) Site Proximity to Designated Landscape Features

A	A. Site is likely to have potential to harm the special qualities of the designated landscapes of the YDNP or the AONB, and any harm	No
	cannot be mitigated against.	
E	3. The location of the site in the context of the settlement (i.e. north-west, central, south-east, etc.; this gives an indication of relative	South
	proximity to YDNP or AONB, whichever is the nearest).	

(III) Site Proximity to Designated Natural Environment Features

	A.	Site is likely to have potential to harm the special qualities of the designated landscapes of the SPA, SAC or Ramsar, and any harm cannot be mitigated against.	No	
-	В.	The location of the site in the context of the settlement (i.e. north-west, central, south-east, etc.; this gives an indication of relative		
		proximity to a SPA, SAC or Ramsar, whichever is the nearest).		١

(IV) Site Position in relation to Health & Safety Executive (HSE) Zone

A. The site lies in the outer Health & Safety Executive zone, or not in an HSE zone.	Yes
B. The site lies in the Health & Safety Executive middle zone.	
C. The site lies in the Health & Safety Executive inner zone.	

Result: The site passes all four District Level Analyses. After a comparison with other Pool of Site options in Settle, the site is considered suitable as one of the **Preferred Sites** in this settlement.

Narrative of Site Analysis

Site SG025 has numerous positive aspects which have determined the site's selection as a Preferred Site. The site is situated directly to the south of the town's built up area, which allows easy access to the town's services, and hence improving connectivity and reducing the need for travel. The site has an existing, safe access with good sightlines available. The site also performs satisfactorily regarding the District level analysis.

As significant surface water flooding has been identified on site a Flood Risk Assessment would be required to determine the most appropriate areas of development and mitigate local flood risk. A large portion of the SHLAA site to the south-east has already been granted planning permission for the development of a surface water management scheme (flood meadows) to help mitigate surface water flood risk issues on site. This area should be retained as green infrastructure to the south of the site to soften the impact on the nearby National Park. Landscape impact mitigations should also be introduced into site design for the remained of the SHLAA site to include fingers of green infrastructure along the south eastern boundary edge to mitigate impact on the nearby National Park. The north-west corner and a corridor of land from this point down south through the site should be left free from development to allow sightlines through from the Grade II listed building to the north (the Falcon Manor Hotel). A corridor of green infrastructure should also be left free in the south-west section of the site to allow sightlines through from the B6480 to the north to reduce impact on the grade II listed Ingfield Lodge. Regard should also be had to the nearby Settle-Carlisle Conservation Area to the west when determining building heights to ensure the site, which currently sits lower than the railway embankment, does not impede on the long term views from the railway line. There may be areas of archaeological significance beneath the site, which subject to the outcomes of site investigations, may possibly reduce the site's area or instead require other suitable mitigation measures. Taking the above into account the majority of the site area submitted to the SHLAA database can be utilised.

Net Developable Area: 3.91 hectares (majority of available SHLAA site).

Number of Dwellings Generated: 125 dwellings (3.91 hectares at 32 dwellings per hectare)

Development Principles:

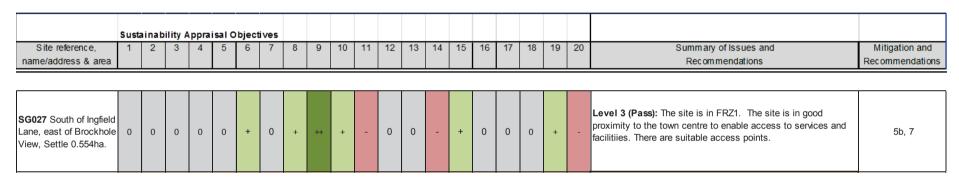
• The site is a greenfield site in a prominent location on the edge of Settle. Development proposals will be carefully and sensitively designed to minimise visual impact on the character and appearance of the area. Development proposals for this site will incorporate landscape mitigation(s) including green infrastructure corridors through the centre of the site and western edge of the site and connecting to the approved 'water meadows' surface water management scheme to the south and east of the site. Mitigation along the south-eastern boundary will include a softening of the built form with gaps and planting of tree blocks between clusters of dwellings which will be front facing towards the YDNP.

- Dwelling heights will be restricted to two storeys in height. Mitigation measures are to mitigate impact on the special qualities of the YDNP, the Settle-Carlisle Railway Conservation Area and the heritage assets of the Falcon Manor Hotel and Ingfield Lodge.
- A Landscape Visual Impact Assessment (LVIA) is required to assess the likely effects of change on the landscape as a result of the development, specifically on views into and out of the Yorkshire Dales National Park. The LVIA will help locate and design the development so that negative landscape effects are avoided, appropriately reduced or offset.
- There is a requirement for a Biodiversity Appraisal to assess the existing ecological conditions on the site. This is to be accompanied by a standardised Biodiversity Mitigation Plan (BMP) which must cover matters of both habitat and protected species, with the aim that negative effects on biodiversity are avoided or suitably offset, and enhancement effects are implemented.
- A hydrological investigation and bird survey in relation to impacts on River Ribble (Long Preston Deeps SSSI) is required.
- Development proposals will minimise impacts on air quality, noise and light pollution.
- Siting and design of development on the site to conserve the significance of heritage assets (Grade II listed building of Falcon Manor Hotel, the undesignated heritage asset of Ingfield Lodge, and the Settle-Carlisle Railway Conservation Area) surrounding the site and their settings. A comprehensive landscaping scheme is required to detail how views of the development from the west will be filtered.
- A Flood Risk Assessment is required, as a fluvial and/or surface water hazard has been identified within part of the site area. Proposals for development on this site will incorporate Sustainable Urban Drainage Systems (SUDS), unless this is not possible or feasible.
- Ground work assessment will be required as part of the on-site works to investigate areas thought to be of archaeological significance. This may include sub-division of the site to protect these specific areas within the site's overall area.
- Access to the site is to be gained from Austwick Close and Skipton Road (B6480).
- Development proposals for this site must accord with local plan policies H2, INF3 and INF6 (which set out requirements for contributions towards affordable housing, education provision and sport, open space and recreation facilities) and all other relevant local plan policies.

Settlement Name: Settle

Site Number and Address: SG027; South of Ingfield Lane, east of Brockhole View.

Stage 1: Settlement Level Analysis (Sustainability Appraisal)



Result: Site performs satisfactorily in the Sustainability Analysis. The site is deemed sustainable in order to enter the **Pool of Sites** (with mitigation measures and recommendations). The site is a candidate for the Preferred Sites list for Settle, subject to Stage 2 analysis below, and also a possible comparison of the site's merits with other sustainable sites in Settle if a surplus of sites exists.

Stage 2: District Level Analysis

(I) Viability of Affordable Housing Provision

A. The site is likely to deliver 11 or more dwellings (irrespective of being in a designated rural area or not). Affordable housing on sit	te is Yes
obtained.	
B. The site is in a designated rural area, and is likely to deliver 6 or more dwellings. A financial contribution towards affordable house	sing is

obtained.	
C. The site is unlikely to deliver affordable housing (either less than 11 dwellings is likely and the site is not in a designated rural area, or	
less than six dwellings is likely in a designated rural area).	

(II) Site Proximity to Designated Landscape Features

A. Site is likely to have potential to harm the special qualities of the designated landscapes of the YDNP or the AONB, and any his cannot be mitigated against.	arm No
B. The location of the site in the context of the settlement (i.e. north-west, central, south-east, etc.; this gives an indication of relative proximity to YDNP or AONB, whichever is the nearest).	South-east

(III) Site Proximity to Designated Natural Environment Features

	A.	Site is likely to have potential to harm the special qualities of the designated landscapes of the SPA, SAC or Ramsar, and any harm cannot be mitigated against.	No	
F	В.	The location of the site in the context of the settlement (i.e. north-west, central, south-east, etc.; this gives an indication of relative		l
		proximity to a SPA, SAC or Ramsar, whichever is the nearest).		ı

(IV) Site Position in relation to Health & Safety Executive (HSE) Zone

A. The site lies in the outer Health & Safety Executive zone, or not in an HSE zone.	Yes
B. The site lies in the Health & Safety Executive middle zone.	
C. The site lies in the Health & Safety Executive inner zone.	

Result: The site passes all four District Level Analyses. After a comparison with other Pool of Site options in Settle, the site is considered suitable as one of the **Preferred Sites** in this settlement.

Narrative of Site Analysis

Site SG027 has numerous positive aspects which have determined the site's selection as a Preferred Site. The site, considered jointly with SG068 which is under the same ownership, is situated directly to the south-east of the town's built up area, which allows easy access to the town's services, and hence improving connectivity and reducing the need for travel. The site has an existing, safe access with good sightlines available. The site also performs satisfactorily regarding the District level analysis.

There may be areas of archaeological significance beneath the site, which subject to the outcomes of site investigations, may possibly reduce the site's area or instead require other suitable mitigation measures. A green infrastructure strip will extend up from SG068 into the western section of SG027 as landscape mitigation against the nearby YDNP. Otherwise, the majority of the site area submitted to the SHLAA database can be utilised.

Net Developable Area: 0.494 hectares (majority of available SHLAA site).

Number of Dwellings Generated: 16 dwellings (0.494 hectares x 32 dwellings per hectare).

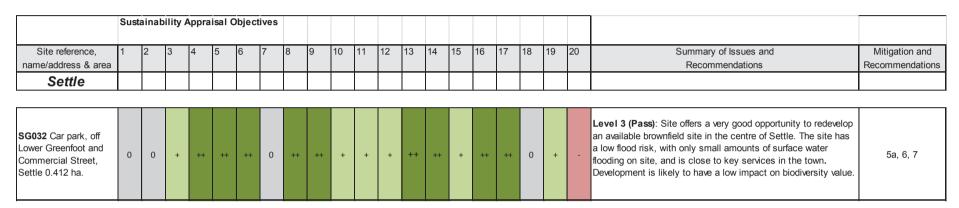
Development Principles for SG027 and SG068:

- The site is a greenfield site in a prominent location on the edge of Settle. Development proposals for this site will incorporate landscape mitigation(s) including fingers of green infrastructure in the southern part of the site and connecting to the approved 'water meadows' surface water management scheme to the west of the site. Green infrastructure will also be incorporated along the eastern boundary of the site to protect the rural nature of Brockhole Lane. Mitigation along the southern and eastern boundaries will result in a softening of the built form and will include planting of tree blocks of native species, and gaps between clusters of dwellings which will be front facing towards the YDNP. Dwelling heights will be restricted to two storeys in height. Existing dry stone boundary walls to be retained on site and new dry stone boundary walls to be created to enclose the southern and eastern boundaries of the site to respect the character of Brockhole Lane and surrounding fields. Mitigation measures are to mitigate impact on the special qualities of the YDNP.
- A Landscape Visual Impact Assessment (LVIA) is required to assess the likely effects of change on the landscape as a result of the development, specifically on views into and out of the Yorkshire Dales National Park. The LVIA will help locate and design the development so that negative landscape effects are avoided, appropriately reduced or offset.
- There is a requirement for a Biodiversity Appraisal to assess the existing ecological conditions on the site. This is to be accompanied by a standardised Biodiversity Mitigation Plan (BMP) which must cover matters of both habitat and protected species, with the aim that negative effects on biodiversity are avoided or suitably offset, and enhancement effects are implemented.

- A hydrological investigation and bird survey in relation to impacts on River Ribble (Long Preston Deeps SSSI) is required.
- As the site is in a prominent location, development proposals will be carefully and sensitively designed to minimise visual impact on the character and appearance of the area, and include measures to minimise impacts on air quality, noise and light pollution.
- Ground work assessment will be required as part of the on-site works to investigate areas thought to be of archaeological significance. This may include sub-division of the site to protect these specific areas within the site's overall area.
- A Flood Risk Assessment is required. Proposals for development on this site should incorporate Sustainable Urban Drainage Systems (SUDS), unless this is not possible or feasible.
- Development to protect the rural nature of the PROW along the western and eastern boundaries of the site.
- Access to the site is to be gained from Brockhole View and Brockhole Lane.
- Development proposals for this site must accord with local plan policies H2, INF3 and INF6 (which set out requirements for contributions towards affordable housing, education provision and sport, open space and recreation facilities) and all other relevant local plan policies.

Settlement Name: Settle. Site Number and Address: SG032; Car park off Lower Greenfoot and Commercial Street.

Stage 1: Settlement Level Analysis (Sustainability Appraisal)



Result: Site performs satisfactorily in the Sustainability Analysis. The site is deemed sustainable in order to enter the **Pool of Sites** (with mitigation measures and recommendations). The site is a candidate for the Preferred Sites list for Settle, subject to Stage 2 analysis below, and also a possible comparison of the site's merits with other sustainable sites in Settle if a surplus of sites exists.

Stage 2: District Level Analysis

(I) Viability of Affordable Housing Provision

A.	The site is likely to deliver 11 or more dwellings (irrespective of being in a designated rural area or not). Affordable housing on site is	Yes
	obtained.	
В.	The site is in a designated rural area, and is likely to deliver 6 or more dwellings. A financial contribution towards affordable housing is	
	obtained.	
C.	The site is unlikely to deliver affordable housing (either less than 11 dwellings is likely and the site is not in a designated rural area, or	

less than six dwellings is likely in a designated rural area).

- (II) Site Proximity to Designated Landscape Features
- A. Site is likely to have potential to harm the special qualities of the designated landscapes of the YDNP or the AONB, and cannot be mitigated against.

 B. The location of the site in the context of the settlement (i.e. north-west, central, south-east, etc.; this gives an indication of relative proximity to YDNP or AONB, whichever is the nearest).
 - (III) Site Proximity to Designated Natural Environment Features
- A. Site is likely to have potential to harm the special qualities of the designated landscapes of the SPA, SAC or Ramsar, and cannot be mitigated against.

 B. The location of the site in the context of the settlement (i.e. north-west, central, south-east, etc.; this gives an indication of relative proximity to a SPA, SAC or Ramsar, whichever is the nearest).
 - (IV) Site Position in relation to Health & Safety Executive (HSE) Zone

A. The site lies in the outer Health & Safety Executive zone, or not in an HSE zone.	Yes
B. The site lies in the Health & Safety Executive middle zone.	
C. The site lies in the Health & Safety Executive inner zone.	

Result: The site passes all four District Level Analyses. After a comparison with other Pool of Site options in Settle, the site is considered suitable as one of the **Preferred Sites** in this settlement.

Narrative of Site Analysis

Site SG032 has numerous positive aspects which have determined the site's selection as a Preferred Site. The site is situated in the centre of Settle's built up area, which allows easier access to the town's services, and hence improving connectivity and reducing the need for travel. The site has an existing, safe access with good sightlines available. The site is currently being used as a car park, and therefore it is a brownfield site which is suitable for development. As the site is in the central area of the existing built up settlement, it also performs favourably regarding a likely low level of potential impact on the nearby National Park boundary which lies to the north and east of the settlement. The site also performs satisfactorily regarding the District level analysis.

Considering the town centre location of the site and its close proximity to services and facilities there may be opportunities for further intensification of the use within the site in terms of housing density. In addition there may be a need to consider the impact on the Conservation Area and mitigate where required. Otherwise, the whole of the site area submitted to the SHLAA database can be utilised.

Net Developable Area: 0.412 hectares (all of available SHLAA site).

Number of Dwellings Generated: 13 dwellings (0.412 hectares x 32 dwellings per hectare).

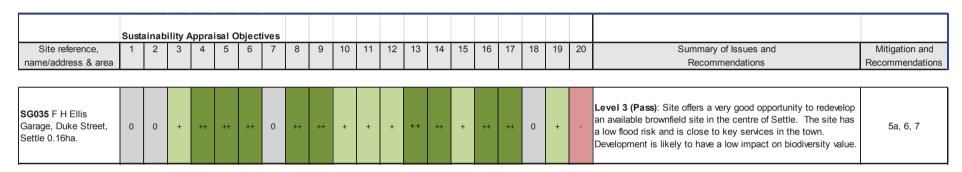
Development Principles:

- Siting and design of development on the site to conserve the significance of heritage assets (listed buildings and conservation areas) on the site and their settings.
- Opportunities for further intensification of use within this accessible, town centre site in terms of housing density should be maximised, subject to specific analysis.
- The site is a town centre site with very good accessibility to key services and public transport. Proposals for development will therefore maximise the opportunities for future occupiers to walk or cycle to most key services rather than using a private vehicle.
- Air quality, noise pollution and/or light pollution measures to be addressed as far as possible in the design and layout of the scheme on the site.
- Access to the site is to be gained from Lower Greenfoot.
- Development proposals for this site must accord with local plan policies H2 and INF3 (which set out requirements for contributions towards affordable housing and sport, open space and recreation facilities) and all other relevant local plan policies.

Settlement Name: Settle

Site Number and Address: SG035; F H Ellis Garage, Duke Street

Stage 1: Settlement Level Analysis (Sustainability Appraisal)



Result: Site performs satisfactorily in the Sustainability Analysis. The site is deemed sustainable in order to enter the **Pool of Sites** (with mitigation measures and recommendations). The site is a candidate for the Preferred Sites list for Settle, subject to Stage 2 analysis below, and also a possible comparison of the site's merits with other sustainable sites in Settle if a surplus of sites exists.

Stage 2: District Level Analysis

	A.	The site is likely to deliver 11 or more dwellings (irrespective of being in a designated rural area or not). Affordable housing on site is obtained.	
	В.	The site is in a designated rural area, and is likely to deliver 6 or more dwellings. A financial contribution towards affordable housing is obtained.	Yes
Į	C.	The site is unlikely to deliver affordable housing (either less than 11 dwellings is likely and the site is not in a designated rural area, or	

less than six dwellings is likely in a designated rural area).

(II) Site Proximity to Designated Landscape Features

A.	Site is likely to have potential to harm the special qualities of the designated landscapes of the YDNP or the AONB, and any harm cannot be mitigated against.	No	
В.		Central	ì
	proximity to YDNP or AONB, whichever is the nearest).		ı

(III) Site Proximity to Designated Natural Environment Features

A.	Site is likely to have potential to harm the special qualities of the designated landscapes of the SPA, SAC or Ramsar, and any harm	No
	cannot be mitigated against.	
В.	The location of the site in the context of the settlement (i.e. north-west, central, south-east, etc.; this gives an indication of relative	Central
	proximity to a SPA, SAC or Ramsar, whichever is the nearest).	

(IV) Site Position in relation to Health & Safety Executive (HSE) Zone

A. The site lies in the outer Health & Safety Executive zone, or not in an HSE zone.	Yes
B. The site lies in the Health & Safety Executive middle zone.	
C. The site lies in the Health & Safety Executive inner zone.	

Result: The site passes all four District Level Analyses. After a comparison with other Pool of Site options in Settle, the site is considered suitable as one of the **Preferred Sites** in this settlement.

Narrative of Site Analysis

Site SG035 has numerous positive aspects which have determined the site's selection as a Preferred Site. The site is situated in the centre of Settle's built up area, which allows easier access to the town's services, and hence improving connectivity and reducing the need for travel. The site has an existing, safe access with good sightlines available. The site has been used previously as a garage, and therefore it is a brownfield site which is suitable for development. As the site is in the central area of the existing built up settlement, it also performs favourably regarding a likely low level of potential impact on the nearby National Park boundary. The site also performs satisfactorily regarding the District level analysis.

Considering the town centre location of the site and its close proximity to services and facilities there may be opportunities for further intensification of the use within the site in terms of housing density. In addition there may be a need to consider the impact on the Conservation Area and nearby listed buildings and mitigate where required. Otherwise, the whole of the site area submitted to the SHLAA database can be utilised.

Net Developable Area: 0.162 hectares (all of available SHLAA site).

Number of Dwellings Generated: 32 dwellings (specialist accommodation for older people), (0.162 hectares x 200 dwellings per hectare).

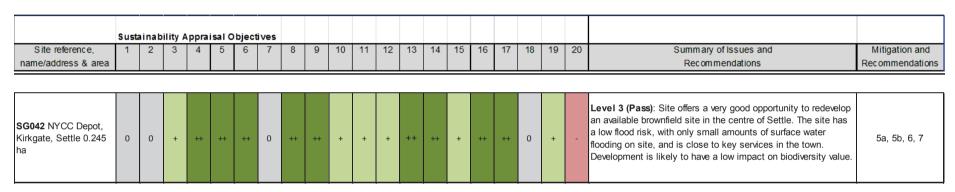
Development Principles:

- Siting and design of development on the site to conserve the significance of heritage assets (listed buildings and conservation areas) on and adjacent to the site and their settings.
- Opportunities for further intensification of use within this accessible, town centre site in terms of housing density should be maximised, subject to specific analysis.
- The site is a town centre site with very good accessibility to key services and public transport. Proposals for development will therefore maximise the opportunities for future occupiers to walk or cycle to most key services rather than using a private vehicle.
- Air quality, noise pollution and/or light pollution measures to be addressed as far as possible in the design and layout of the scheme on the site.
- Access to the site is to be gained from High Hill Grove Street to the rear.
- Development proposals for this site must accord with local plan policies H2 and INF3 (which set out requirements for contributions towards affordable housing and sport, open space and recreation facilities) and all other relevant local plan policies.

Settlement Name: Settle

Site Number and Address: SG042; NYCC Depot, Kirkgate.

Stage 1: Settlement Level Analysis (Sustainability Appraisal)



Result: Site performs satisfactorily in the Sustainability Analysis. The site is deemed sustainable in order to enter the **Pool of Sites** (with mitigation measures and recommendations). The site is a candidate for the Preferred Sites list for Settle, subject to Stage 2 analysis below, and also a possible comparison of the site's merits with other sustainable sites in Settle if a surplus of sites exists.

Stage 2: District Level Analysis

A. The site	is likely to deliver 11 or more dwellings (irrespective of being in a designated rural area or not). Affordable housing on site is		1
obtaine	d.		
B. The site	is in a designated rural area, and is likely to deliver 6 or more dwellings. A financial contribution towards affordable housing is	Yes	7

obtained.	
C. The site is unlikely to deliver affordable housing (either less than 11 dwellings is likely and the site is not in a designated rural area, or	
less than six dwellings is likely in a designated rural area).	

(II) Site Proximity to Designated Landscape Features

A.	Site is likely to have potential to harm the special qualities of the designated landscapes of the YDNP or the AONB, and any harm	No	l
	cannot be mitigated against.		l
В.	The location of the site in the context of the settlement (i.e. north-west, central, south-east, etc.; this gives an indication of relative	Central	
	proximity to YDNP or AONB, whichever is the nearest).		l

(III) Site Proximity to Designated Natural Environment Features

	A.	Site is likely to have potential to harm the special qualities of the designated landscapes of the SPA, SAC or Ramsar, and any harm	No	l
		cannot be mitigated against.		l
Ī	В.	The location of the site in the context of the settlement (i.e. north-west, central, south-east, etc.; this gives an indication of relative	Central	l
		proximity to a SPA, SAC or Ramsar, whichever is the nearest).		ı

(IV) Site Position in relation to Health & Safety Executive (HSE) Zone

A. The site lies in the outer Health & Safety Executive zone, or not in an HSE zone.	Yes
B. The site lies in the Health & Safety Executive middle zone.	
C. The site lies in the Health & Safety Executive inner zone.	

Result: The site passes all four District Level Analyses. After a comparison with other Pool of Site options in Settle, the site is considered suitable as one of the **Preferred Sites** in this settlement.

Narrative of Site Analysis

Site SG042 has numerous positive aspects which have determined the site's selection as a Preferred Site. The site is situated in the centre of Settle's built up area, which allows easier access to the town's services, and hence improving connectivity and reducing the need for travel. The site has an existing, safe access with good sightlines available. The site has been used previously as a depot, and therefore it is a brownfield site which is suitable for development. As the site is in the central area of the existing built up settlement, it also performs favourably regarding a likely low level of potential impact on the nearby National Park boundary. The site also performs satisfactorily regarding the District level analysis.

Considering the town centre location of the site and its close proximity to services and facilities there may be opportunities for further intensification of the use within the site in terms of housing density. In addition there may be a need to consider the impact on the Conservation Area and mitigate where required. There may be areas of archaeological significance beneath the site, which subject to the outcomes of site investigations, may possibly reduce the site's area or instead require other suitable mitigation measures. Otherwise, the whole of the site area submitted to the SHLAA database can be utilised.

Net Developable Area: 0.245 hectares (all of available SHLAA site).

Number of Dwellings Generated: 8 dwellings (0.245 hectares x 32 dwellings per hectare).

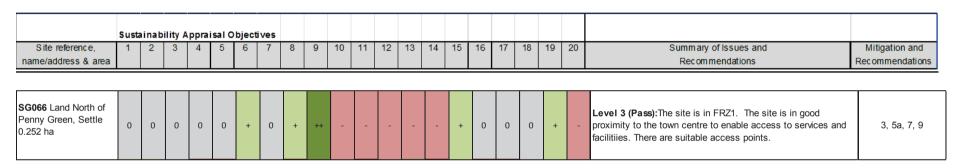
Development Principles:

- Siting and design of development on the site to conserve the significance of heritage assets (listed buildings and conservation areas) on the site and their settings.
- Opportunities for further intensification of use within this accessible, town centre site in terms of housing density should be maximised, subject to specific analysis.
- The site is a town centre site with very good accessibility to key services and public transport. Proposals for development will therefore maximise the opportunities for future occupiers to walk or cycle to most key services rather than using a private vehicle.
- Air quality, noise pollution and/or light pollution measures to be addressed as far as possible in the design and layout of the scheme on the site.
- Ground work assessment will be required as part of the on-site works to investigate areas thought to be of archaeological significance. This may include sub-division of the site to protect these specific areas within the site's overall area.
- Development to protect the PROW running through the site.
- Access to the site is to be gained from and Church Street car park and Kirkgate.

Settlement Name: Settle

Site Number and Address: SG066; Land north of Penny Green.

Stage 1: Settlement Level Analysis (Sustainability Appraisal)



Result: Site performs satisfactorily in the Sustainability Analysis. The site is deemed sustainable in order to enter the **Pool of Sites** (with mitigation measures and recommendations). The site is a candidate for the Preferred Sites list for Settle, subject to Stage 2 analysis below, and also a possible comparison of the site's merits with other sustainable sites in Settle if a surplus of sites exists.

Stage 2: District Level Analysis

A.	The site is likely to deliver 11 or more dwellings (irrespective of being in a designated rural area or not). Affordable housing on site is		l
	obtained.	1	
В.	The site is in a designated rural area, and is likely to deliver 6 or more dwellings. A financial contribution towards affordable housing is	Yes	l
	obtained.	I	l

- C. The site is unlikely to deliver affordable housing (either less than 11 dwellings is likely and the site is not in a designated rural area, or less than six dwellings is likely in a designated rural area).
- (II) Site Proximity to Designated Landscape Features
- A. Site is likely to have potential to harm the special qualities of the designated landscapes of the YDNP or the AONB, and any harm cannot be mitigated against.

 B. The location of the site in the context of the settlement (i.e. north-west, central, south-east, etc.; this gives an indication of relative proximity to YDNP or AONB, whichever is the nearest).
 - (III) Site Proximity to Designated Natural Environment Features
- A. Site is likely to have potential to harm the special qualities of the designated landscapes of the SPA, SAC or Ramsar, and any harm cannot be mitigated against.

 B. The location of the site in the context of the settlement (i.e. north-west, central, south-east, etc.; this gives an indication of relative proximity to a SPA, SAC or Ramsar, whichever is the nearest).
 - (IV) Site Position in relation to Health & Safety Executive (HSE) Zone

A. The site lies in the outer Health & Safety Executive zone, or not in an HSE zone.	Yes
B. The site lies in the Health & Safety Executive middle zone.	
C. The site lies in the Health & Safety Executive inner zone.	

Result: The site passes all four District Level Analyses. After a comparison with other Pool of Site options in Settle, the site is considered suitable as one of the **Preferred Sites** in this settlement.

Narrative of Site Analysis

Site SG066 has numerous positive aspects which have determined the site's selection as a Preferred Site. The site is situated directly to the south-west of the town's built up area, which allows easy access to the town's services, and hence improving connectivity and reducing the need for travel. The site has an existing, safe access with good sightlines available. The site also performs satisfactorily regarding the District level analysis.

The site would be considered in conjunction with parts of SG021 and SG080. Taking the above into account the whole of the site area submitted to the SHLAA database can be utilised.

Net Developable Area: 0.251 hectares (all of available SHLAA site).

Number of Dwellings Generated: 8 dwellings (0.251 hectares at 32 dwellings per hectare)

Development Principles for SG021, SG066, SG080:

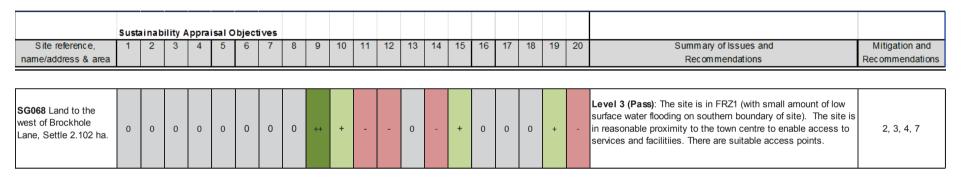
- The site is a greenfield site in a prominent location on the edge of Settle. Development proposals for this site will incorporate biodiversity and landscape mitigation(s) including a green infrastructure corridor along the south-eastern border of the net developable area of the site, to mitigate impact on the Settle-Carlisle Conservation Area to the east, and wider views of the site from the National Park. Existing dry stone boundary walls to be retained on site.
- A Landscape Visual Impact Assessment (LVIA) is required to assess the likely effects of change on the landscape as a result of the development, specifically on views into and out of the Yorkshire Dales National Park. The LVIA will help locate and design the development so that negative landscape effects are avoided, appropriately reduced or offset.
- There is a requirement for a Biodiversity Appraisal to assess the existing ecological conditions on the site. This is to be accompanied by a standardised Biodiversity Mitigation Plan (BMP) which must cover matters of both habitat and protected species, with the aim that negative effects on biodiversity are avoided or suitably offset, and enhancement effects are implemented.
- A hydrological investigation and bird survey in relation to impacts on River Ribble (Long Preston Deeps SSSI) is required.
- Siting and design of development on the site to conserve the significance of heritage assets near the site and their settings.
- As the site is in a prominent location, development proposals will be carefully and sensitively designed to minimise visual impact on the character and appearance of the area, and include measures to minimise impacts on air quality, noise and light pollution.
- A Flood Risk Assessment is required. Proposals for development on this site will incorporate Sustainable Urban Drainage Systems (SUDS), unless this is not possible or feasible.

- Access to the site is to be gained from Penny Green and/or the B6480. Any new access road from the B6480 will not be included in the net developable area of the site and will be sensitively designed and extensively landscaped including tree planting to minimise and mitigate impact on the nearby conservation area and the B6480, as a main road approach into Settle.
- Development proposals for this site must accord with local plan policies H2, INF3 and INF6 (which set out requirements for contributions towards affordable housing, education provision and sport, open space and recreation facilities) and all other relevant local plan policies.

Settlement Name: Settle

Site Number and Address: SG068; Land to the west of Brockhole Lane.

Stage 1: Settlement Level Analysis (Sustainability Appraisal)



Result: Site performs satisfactorily in the Sustainability Analysis. The site is deemed sustainable in order to enter the **Pool of Sites** (with mitigation measures and recommendations). The site is a candidate for the Preferred Sites list for Settle, subject to Stage 2 analysis below, and also a possible comparison of the site's merits with other sustainable sites in Settle if a surplus of sites exists.

Stage 2: District Level Analysis

	A.	The site is likely to deliver 11 or more dwellings (irrespective of being in a designated rural area or not). Affordable housing on site is obtained.	Yes
H	В.	The site is in a designated rural area, and is likely to deliver 6 or more dwellings. A financial contribution towards affordable housing is	

obtained.	
C. The site is unlikely to deliver affordable housing (either less than 11 dwellings is likely and the site is not in a designated rural area, or	
less than six dwellings is likely in a designated rural area).	

(II) Site Proximity to Designated Landscape Features

A. Site is likely to have potential to harm the special qualities o cannot be mitigated against.	f the designated landscapes of the YDNP or the AONB, and any harm	No
B. The location of the site in the context of the settlement (i.e. no proximity to YDNP or AONB, whichever is the nearest).	rth-west, central, south-east, etc.; this gives an indication of relative	South-east

(III) Site Proximity to Designated Natural Environment Features

А	A. Site is likely to have potential to harm the special qualities of the designated landscapes of the SPA, SAC or Ramsar, and any harm cannot be mitigated against.	No
В	3. The location of the site in the context of the settlement (i.e. north-west, central, south-east, etc.; this gives an indication of relative proximity to a SPA, SAC or Ramsar, whichever is the nearest).	

(IV) Site Position in relation to Health & Safety Executive (HSE) Zone

	A. The site lies in the outer Health & Safety Executive zone, or not in an HSE zone.	Yes
	B. The site lies in the Health & Safety Executive middle zone.	
ſ	C. The site lies in the Health & Safety Executive inner zone.	

Result: The site passes all four District Level Analyses. After a comparison with other Pool of Site options in Settle, the site is considered suitable as one of the **Preferred Sites** in this settlement.

Narrative of Site Analysis

Site SG068 has numerous positive aspects which have determined the site's selection as a Preferred Site. The site, <u>considered jointly with SG027 which is under the same ownership</u>, is situated directly to the south-east of the town's built up area, which allows easy access to the town's services, and hence improving connectivity and reducing the need for travel. The site has an existing, safe access with good sightlines available. The site also performs satisfactorily regarding the District level analysis.

The site is within close proximity to the National Park boundary to the east and has been identified in the Settle Carlisle Conservation Area appraisal as having an impact on the conservation area to the west. As such the site should be reduced in size to take account of landscape mitigation. This reduction of the site area includes the part of the site which has been identified as having surface water flood risk to the south of the site and introduces 'fingers' of green infrastructure up through the site to soften the southern and eastern edges. Site design should aim to soften the southern and eastern boundary edges to mitigate impact on the nearby National Park and respect the rural nature of the adjacent Brockhole Lane. As such the northern and middle sections of the site area submitted to the SHLAA database can be utilised.

Net Developable Area: 1.268 hectares (northern and middle sections of available SHLAA site).

Number of Dwellings Generated: 41 dwellings (1.268 hectares x 32 dwellings per hectare).

Development Principles for SG027 and SG068:

- The site is a greenfield site in a prominent location on the edge of Settle. Development proposals for this site will incorporate landscape mitigation(s) including fingers of green infrastructure in the southern part of the site and connecting to the approved 'water meadows' surface water management scheme to the west of the site. Green infrastructure will also be incorporated along the eastern boundary of the site to protect the rural nature of Brockhole Lane. Mitigation along the southern and eastern boundaries will result in a softening of the built form and will include planting of tree blocks of native species, and gaps between clusters of dwellings which will be front facing towards the YDNP. Dwelling heights will be restricted to two storeys in height. Existing dry stone boundary walls to be retained on site and new dry stone boundary walls to be created to enclose the southern and eastern boundaries of the site to respect the character of Brockhole Lane and surrounding fields. Mitigation measures are to mitigate impact on the special qualities of the YDNP.
- A Landscape Visual Impact Assessment (LVIA) is required to assess the likely effects of change on the landscape as a result of the development, specifically on views into and out of the Yorkshire Dales National Park. The LVIA will help locate and design the development so that negative landscape effects are avoided, appropriately reduced or offset.

- There is a requirement for a Biodiversity Appraisal to assess the existing ecological conditions on the site. This is to be accompanied by a standardised Biodiversity Mitigation Plan (BMP) which must cover matters of both habitat and protected species, with the aim that negative effects on biodiversity are avoided or suitably offset, and enhancement effects are implemented.
- A hydrological investigation and bird survey in relation to impacts on River Ribble (Long Preston Deeps SSSI) is required.
- As the site is in a prominent location, development proposals will be carefully and sensitively designed to minimise visual impact on the character and appearance of the area, and include measures to minimise impacts on air quality, noise and light pollution.
- Ground work assessment will be required as part of the on-site works to investigate areas thought to be of archaeological significance. This may include sub-division of the site to protect these specific areas within the site's overall area.
- A Flood Risk Assessment is required. Proposals for development on this site should incorporate Sustainable Urban Drainage Systems (SUDS), unless this is not possible or feasible.
- Development to protect the rural nature of the PROW along the western and eastern boundaries of the site.
- Access to the site is to be gained from Brockhole View and Brockhole Lane.
- Development proposals for this site must accord with local plan policies H2, INF3 and INF6 (which set out requirements for contributions towards affordable housing, education provision and sport, open space and recreation facilities) and all other relevant local plan policies.

Settlement Name: Settle

Site Number and Address: SG079; Land to the north of Town Head Way, Settle

Stage 1: Settlement Level Analysis (Sustainability Appraisal)



Result: Site performs satisfactorily in the Sustainability Analysis. The site is deemed sustainable in order to enter the **Pool of Sites** (with mitigation measures and recommendations). The site is a candidate for the Preferred Sites list for Settle, subject to Stage 2 analysis below, and also a possible comparison of the site's merits with other sustainable sites in Settle if a surplus of sites exists.

Stage 2: District Level Analysis

A.	The site is likely to deliver 11 or more dwellings (irrespective of being in a designated rural area or not). Affordable housing on site is	Yes
	obtained.	

- B. The site is in a designated rural area, and is likely to deliver 6 or more dwellings. A financial contribution towards affordable housing is obtained.
 C. The site is unlikely to deliver affordable housing (either less than 11 dwellings is likely and the site is not in a designated rural area, or less than six dwellings is likely in a designated rural area).
 - (II) Site Proximity to Designated Landscape Features
- A. Site is likely to have potential to harm the special qualities of the designated landscapes of the YDNP or the AONB, and any harm cannot be mitigated against.
 B. The location of the site in the context of the settlement (i.e. north-west, central, south-east, etc.; this gives an indication of relative proximity to YDNP or AONB, whichever is the nearest).
 - (III) Site Proximity to Designated Natural Environment Features
- A. Site is likely to have potential to harm the special qualities of the designated landscapes of the SPA, SAC or Ramsar, and any harm cannot be mitigated against.

 B. The location of the site in the context of the settlement (i.e. north-west, central, south-east, etc.; this gives an indication of relative proximity to a SPA, SAC or Ramsar, whichever is the nearest).
 - (IV) Site Position in relation to Health & Safety Executive (HSE) Zone

A.	The site lies in the outer Health & Safety Executive zone, or not in an HSE zone.	Yes
В.	The site lies in the Health & Safety Executive middle zone.	
C.	The site lies in the Health & Safety Executive inner zone.	

Result: The site passes all four District Level Analyses. After a comparison with other Pool of Site options in Settle, the site is considered suitable as one of the **Preferred Sites** in this settlement.

Narrative of Site Analysis

Site SG079 has numerous positive aspects which have determined the site's selection as a Preferred Site. The site is situated directly to the north-east of the town's built up area, which allows easy access to the town's services, and hence improving connectivity and reducing the need for travel. The site has an existing, safe access with good sightlines available. The site also performs satisfactorily regarding the District level analysis.

The site is within close proximity to the National Park boundary to the east and has been identified in the Settle Carlisle Conservation Area appraisal as having an impact on the conservation area to the west. As urban form is not wholly alien to this railway conservation area, the development of the site would not have a huge adverse impact on this heritage asset. Site development could have the added benefit of restoring and opening up the tunnel through the embankment immediately to the west of the west boundary of the site. This tunnel is an important feature of the railway but is almost hidden from view at present and is not used. Opening up and restoring the tunnel would enhance the heritage asset of the tunnel and provide much improved pedestrian permeability between each side of the railway. Considering the proximity of the National Park to the east, development on site should be set back from the National Park boundary and include a corridor of green infrastructure to protect this area from future development. Considering the proximity of the grade II listed Barrel Sykes Farmhouse to the north, development on site should be set back from the northern boundary and include a section of green infrastructure, enclosed by dry stone walls to mimic existing paddocks to the north at Barrel Sykes Farm. As such the south-western section of the site area submitted to the SHLAA database can be utilised.

Net Developable Area: 0.802 hectares (south-western section of available SHLAA site).

Number of Dwellings Generated: 26 dwellings (0.802 hectares x 32 dwellings per hectare).

Development Principles:

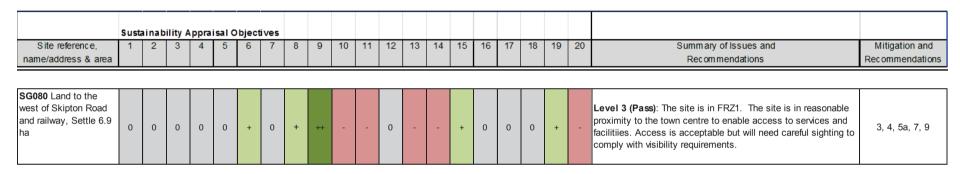
• The site is a greenfield site in a prominent location on the edge of Settle. Development proposals for this site will incorporate landscape mitigation(s) including a green infrastructure corridor along the eastern and northern boundaries of the site to mitigate impact on the National Park and the adjacent grade II listed building, Barrel Sykes Farm. The layout of the site will be designed to leave gaps through the site from east to west to retain views from the National Park to the Barrel Sykes Farm and the undesignated heritage asset of Watershed Mill chimney beyond. The layout of the site will also ensure that views from Town Head Way north towards Barrel Sykes Farm and the Watershed Mill chimney are retained.

- Siting and design of development on the site to conserve the significance of the adjacent Settle-Carlisle Railway Conservation Area to the west and the grade II listed Barrel Sykes Farm to the north.
- The existing dry stone boundary walls will be retained. A new dry stone boundary wall will be created east to west across the site to enclose the northern strip of green infrastructure in order to maintain the setting of the adjacent heritage asset of the grade II listed Barrel Sykes Farm and to provide a clear definable edge to the development.
- Development proposals on site will include an improved and enhanced pedestrian link from the site via the adjacent tunnel through the railway embankment.
- A Landscape Visual Impact Assessment (LVIA) is required to assess the likely effects of change on the landscape as a result of the development, specifically on views into and out of the Yorkshire Dales National Park. The LVIA will help locate and design the development so that negative landscape effects are avoided, appropriately reduced or offset.
- There is a requirement for a Biodiversity Appraisal to assess the existing ecological conditions on the site. This is to be accompanied by a standardised Biodiversity Mitigation Plan (BMP) which must cover matters of both habitat and protected species, with the aim that negative effects on biodiversity are avoided or suitably offset, and enhancement effects are implemented.
- As the site is in a prominent location, development proposals will be carefully and sensitively designed to minimise visual impact on the character and appearance of the area, and include measures to minimise impacts on air quality, noise and light pollution.
- A Flood Risk Assessment is required. Proposals for development on this site will incorporate Sustainable Urban Drainage Systems (SUDS), unless this is not possible or feasible.
- Access to the site is to be gained from Town Head Way.
- Development proposals for this site must accord with local plan policies H2, INF3 and INF6 (which set out requirements for contributions towards affordable housing, education provision and sport, open space and recreation facilities) and all other relevant local plan policies.

Settlement Name: Settle

Site Number and Address: SG080; Land to the west of Skipton Road and railway.

Stage 1: Settlement Level Analysis (Sustainability Appraisal)



Result: Site performs satisfactorily in the Sustainability Analysis. The site is deemed sustainable in order to enter the **Pool of Sites** (with mitigation measures and recommendations). The site is a candidate for the Preferred Sites list for Settle, subject to Stage 2 analysis below, and also a possible comparison of the site's merits with other sustainable sites in Settle if a surplus of sites exists.

Stage 2: District Level Analysis

Ī	A. The site is likely to deliver 11 or more dwellings (irrespective of being in a designated rural area or not). Affordable housing on site	is Yes
	obtained.	
ſ	B. The site is in a designated rural area, and is likely to deliver 6 or more dwellings. A financial contribution towards affordable housin	ig is

obtained.	
C. The site is unlikely to deliver affordable housing (either less than 11 dwellings is likely and the site is not in a designated rural area, or	
less than six dwellings is likely in a designated rural area).	

(II) Site Proximity to Designated Landscape Features

A. Site is likely to have potential to harm the special qualities of the designated landscapes of the YDNP cannot be mitigated against.	NB, and any harm No
B. The location of the site in the context of the settlement (i.e. north-west, central, south-east, etc.; this gives proximity to YDNP or AONB, whichever is the nearest).	ion of relative South-west

(III) Site Proximity to Designated Natural Environment Features

	A.	Site is likely to have potential to harm the special qualities of the designated landscapes of the SPA, SAC or Ramsar, and any harm	No	l
		cannot be mitigated against.		l
ŀ	В.	The location of the site in the context of the settlement (i.e. north-west, central, south-east, etc.; this gives an indication of relative	South-west	
		proximity to a SPA, SAC or Ramsar, whichever is the nearest).		ı

(IV) Site Position in relation to Health & Safety Executive (HSE) Zone

A. The site lies in the outer Health & Safety Executive zone, or not in an HSE zone.	Yes
B. The site lies in the Health & Safety Executive middle zone.	
C. The site lies in the Health & Safety Executive inner zone.	

Result: The site passes all four District Level Analyses. After a comparison with other Pool of Site options in Settle, the site is considered suitable as one of the **Preferred Sites** in this settlement.

Narrative of Site Analysis

Site SG080 has numerous positive aspects which have determined the site's selection as a Preferred Site. The site is situated directly to the south-west of the town's built up area, which allows easy access to the town's services, and hence improving connectivity and reducing the need for travel. The site has an existing, safe access onto Penny Green with good sightlines available and a new safe access can be created onto the B6480, allowing good sightlines. As the site is to the south-west of the existing built up settlement, it also performs favourably regarding a likely low level of potential impact on the nearby National Park boundary to the east. The site also performs satisfactorily regarding the District level analysis.

The site would be considered in conjunction with part of SG021 and all of SG066. Landscape impact mitigations should be introduced into site design to mitigate impact on the group of buildings to the south of the site (including a grade II listed building, Anley Hall), the Settle-Carlisle Conservation Area to the east, the main road approach to Settle, and the existing PROW along the eastern boundary of the site. This should include a buffer of green space in the south-eastern half of the site, from the B6480 up to the ridge of the incline, beyond the existing drystone wall (to maintain the long distance views from the YDNP of this distinctive hilltop wall). The potential new access road from the B6480 up to development beyond the ridge should be landscaped with tree planting to mitigate impact on the nearby conservation area and the B6480, as a main road approach into Settle. This buffer of green space would also help to maintain an open feel to the existing PROW running along the eastern boundary of the site. Taking the above into account and considering the level of housing need in Settle approximately half of the site area submitted to the SHLAA database can be utilised.

Net Developable Area: 2.12 hectares (north-west section of available SHLAA site. Net developable area excludes potential access road to the B6480).

Number of Dwellings Generated: 68 dwellings (2.12 hectares x 32 dwellings per hectare).

Development Principles for SG021, SG066, SG080:

- The site is a greenfield site in a prominent location on the edge of Settle. Development proposals for this site will incorporate biodiversity and landscape mitigation(s) including a green infrastructure corridor along the south-eastern border of the net developable area of the site, to mitigate impact on the Settle-Carlisle Conservation Area to the east, and wider views of the site from the National Park. Existing dry stone boundary walls to be retained on site.
- A Landscape Visual Impact Assessment (LVIA) is required to assess the likely effects of change on the landscape as a result of the development, specifically on views into and out of the Yorkshire Dales National Park. The LVIA will help locate and design the development so that negative landscape effects are avoided, appropriately reduced or offset.

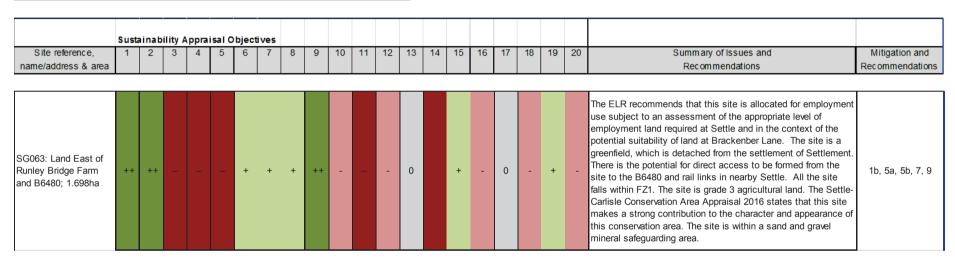
- There is a requirement for a Biodiversity Appraisal to assess the existing ecological conditions on the site. This is to be accompanied by a standardised Biodiversity Mitigation Plan (BMP) which must cover matters of both habitat and protected species, with the aim that negative effects on biodiversity are avoided or suitably offset, and enhancement effects are implemented.
- A hydrological investigation and bird survey in relation to impacts on River Ribble (Long Preston Deeps SSSI) is required.
- Siting and design of development on the site to conserve the significance of heritage assets near the site and their settings.
- As the site is in a prominent location, development proposals will be carefully and sensitively designed to minimise visual impact on the character and appearance of the area, and include measures to minimise impacts on air quality, noise and light pollution.
- A Flood Risk Assessment is required. Proposals for development on this site will incorporate Sustainable Urban Drainage Systems (SUDS), unless this is not possible or feasible.
- Access to the site is to be gained from Penny Green and/or the B6480. Any new access road from the B6480 will not be included in the net developable area of the site and will be sensitively designed and extensively landscaped including tree planting to minimise and mitigate impact on the nearby conservation area and the B6480, as a main road approach into Settle.
- Development proposals for this site must accord with local plan policies H2, INF3 and INF6 (which set out requirements for contributions towards affordable housing, education provision and sport, open space and recreation facilities) and all other relevant local plan policies.

Craven Local Plan: Employment Site Selection Process

Settlement Name: Settle

Site Number and Address: Land East of Runley Bridge Farm and B6480

Stage 1: Settlement Level Analysis (Sustainability Appraisal)



Result: Site performs satisfactorily in the Sustainability Analysis. The site is deemed sustainable in order to enter the **Pool of Sites** (with mitigation measures and recommendations). The site is a candidate for the Preferred Sites list for Settle, subject to Stage 2 analysis below, and also a possible comparison of the site's merits with other sustainable sites in Settle if a surplus of sites exists.

Stage 2: District Level Analysis

(I) Site Proximity to Designated Landscape Features

A. Site is likely to have potential to harm the special qualities of the designated landscapes of the YDNP or the AONB, and an cannot be mitigated against.	y harm No
B. The location of the site in the context of the settlement (i.e. north-west, central, south-east, etc.; this gives an indication of relat proximity to YDNP or AONB, whichever is the nearest).	cive South

(II) Site Proximity to Designated Natural Environment Features

A.	Site is likely to have potential to harm the special qualities of the designated landscapes of the SPA, SAC or Ramsar, and any harm cannot be mitigated against.	No
В.	The location of the site in the context of the settlement (i.e. north-west, central, south-east, etc.; this gives an indication of relative proximity to a SPA, SAC or Ramsar, whichever is the nearest).	South

(III) Site Position in relation to Health & Safety Executive (HSE) Zone

A. The site lies in the outer Health & Safety Executive zone, or not in an HSE zone.	Yes
B. The site lies in the Health & Safety Executive middle zone.	
C. The site lies in the Health & Safety Executive inner zone.	

Result: The site passes all three District Level Analyses. After a comparison with other Pool of Site options in Settle, the site is not considered suitable as a **Preferred Site** in this settlement. The ELR recommends that this site, together with another site in Giggleswick (SG083) and three sites in Settle (SG063, SG064 & SG067) are allocated for employment use subject to an assessment of the appropriate level of employment land required at Settle. Each of these sites perform poorly when appraised against objectives 3,4,5, 11 & 14 in terms of their location due to the fact that each of these sites are detached from the built up areas of Settle and Giggleswick. Given the fact that there are no sites in Settle or Giggleswick which perform positively when subject to the

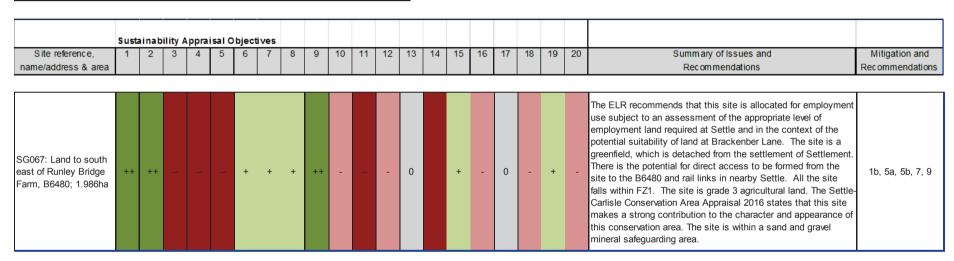
sustainability appraisal process and that not all sites recommended for allocation in the ELR are required, the council has to identify preferred employment site/s based on how the sites perform in respect of other SA objectives. The Settle-Carlisle Conservation Area Appraisal 2016 states that this site makes a strong contribution to the character and appearance of this conservation area, therefore it is considered that employment development on this site would have a minor negative effect. When compared to the outcome of the SA for the other potential employment allocations in Settle and Giggleswick this site has not been identified as a preferred employment site.

Craven Local Plan: Employment Site Selection Process

Settlement Name: Settle

Site Number and Address: Land to south east of Runley Bridge Farm, B6480

Stage 1: Settlement Level Analysis (Sustainability Appraisal)



Result: Site performs satisfactorily in the Sustainability Analysis. The site is deemed sustainable in order to enter the **Pool of Sites** (with mitigation measures and recommendations). The site is a candidate for the Preferred Sites list for Settle, subject to Stage 2 analysis below, and also a possible comparison of the site's merits with other sustainable sites in Settle if a surplus of sites exists.

Stage 2: District Level Analysis

(I) Site Proximity to Designated Landscape Features

A. Site is likely to have potential to harm the special qualities of the designated landscapes of the YDNP or the AONB, and any hard cannot be mitigated against.	n No
B. The location of the site in the context of the settlement (i.e. north-west, central, south-east, etc.; this gives an indication of relative proximity to YDNP or AONB, whichever is the nearest).	South

(II) Site Proximity to Designated Natural Environment Features

A.	Site is likely to have potential to harm the special qualities of the designated landscapes of the SPA, SAC or Ramsar, and any harm cannot be mitigated against.	No
В.	The location of the site in the context of the settlement (i.e. north-west, central, south-east, etc.; this gives an indication of relative proximity to a SPA, SAC or Ramsar, whichever is the nearest).	South

(III) Site Position in relation to Health & Safety Executive (HSE) Zone

A. The site lies in the outer Health & Safety Executive zone, or not in an HSE zone.	Yes
B. The site lies in the Health & Safety Executive middle zone.	
C. The site lies in the Health & Safety Executive inner zone.	

Result: The site passes all three District Level Analyses. After a comparison with other Pool of Site options in Settle, the site is not considered suitable as a **Preferred Site** in this settlement. The ELR recommends that this site, together with another site in Giggleswick (SG083) and three sites in Settle (SG063, SG064 & SG067) are allocated for employment use subject to an assessment of the appropriate level of employment land required at Settle. Each of these sites perform poorly when appraised against objectives 3,4,5, 11 & 14 in terms of their location due to the fact that each of these sites are detached from the built up areas of Settle and Giggleswick. Given the fact that there are no sites in Settle or Giggleswick which perform positively when subject to the

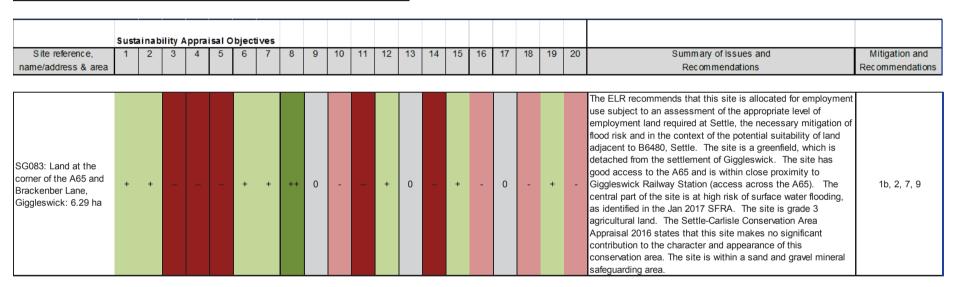
sustainability appraisal process and that not all sites recommended for allocation in the ELR are required, the council has to identify preferred employment site/s based on how the sites perform in respect of other SA objectives. The Settle-Carlisle Conservation Area Appraisal 2016 states that this site makes a strong contribution to the character and appearance of this conservation area, therefore it is considered that employment development on this site would have a minor negative effect. When compared to the outcome of the SA for the other potential employment allocations in Settle and Giggleswick this site has not been identified as a preferred employment site.

Craven Local Plan: Employment Site Selection Process

Settlement Name: Settle

Site Number and Address: Land at the corner of the A65 and Brackenber Lane, Giggleswick

Stage 1: Settlement Level Analysis (Sustainability Appraisal)



Result: Site performs satisfactorily in the Sustainability Analysis. The site is deemed sustainable in order to enter the **Pool of Sites** (with mitigation measures and recommendations). The site is a candidate for the Preferred Employment Sites list for Settle, subject to Stage 2 analysis below, and also a possible comparison of the site's merits with other sustainable sites in Settle if a surplus of sites exists.

Stage 2: District Level Analysis

(I) Site Proximity to Designated Landscape Features

A.	Site is likely to have potential to harm the special qualities of the designated landscapes of the YDNP or the AONB, and any harm	No
	cannot be mitigated against.	
В.	The location of the site in the context of the settlement (i.e. north-west, central, south-east, etc.; this gives an indication of relative	South
	proximity to YDNP or AONB, whichever is the nearest).	

(II) Site Proximity to Designated Natural Environment Features

A. Site is likely to hav cannot be mitigated	e potential to harm the special qualities of the designated landscapes of the SPA, SAC or Ramsar, and any harm lagainst.	No
	site in the context of the settlement (i.e. north-west, central, south-east, etc.; this gives an indication of relative SAC or Ramsar, whichever is the nearest).	South

(III) Site Position in relation to Health & Safety Executive (HSE) Zone

A. The site lies in the outer Health & Safety Executive zone, or not in an HSE zone.	Yes
B. The site lies in the Health & Safety Executive middle zone.	
C. The site lies in the Health & Safety Executive inner zone.	

Result: The site passes all three District Level Analyses. After a comparison with other Pool of Site options in Settle, the site is not considered suitable as a **Preferred Site** in this settlement. The ELR recommends that this site, together with another site in Giggleswick (SG084) and three sites in Settle (SG063, SG064 & SG067) are allocated for employment use subject to an assessment of the appropriate level of employment land required at Settle. Each of these sites perform poorly when appraised against objectives 3,4,5, 11 & 14 in terms of their location due to the fact that each of these sites are detached from the built up areas of Settle and Giggleswick. Given the fact that there are no sites in Settle or Giggleswick which perform positively when subject to the

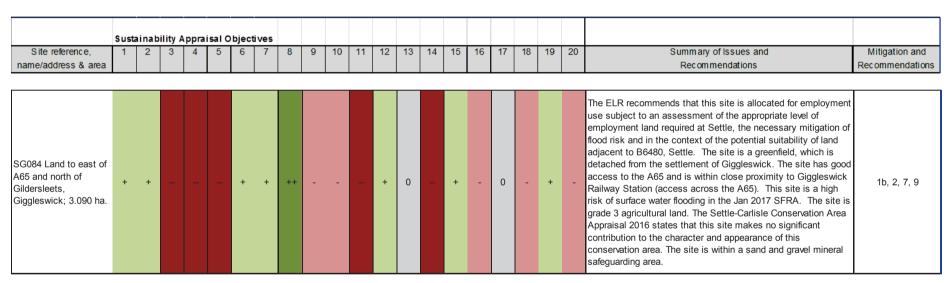
3

Craven Local Plan: Employment Site Selection Process

Settlement Name: Settle

Site Number and Address: Land to east of A65 and north of Gildersleets, Giggleswick

Stage 1: Settlement Level Analysis (Sustainability Appraisal)



Result: Site performs satisfactorily in the Sustainability Analysis. The site is deemed sustainable in order to enter the **Pool of Sites** (with mitigation measures and recommendations). The site is a candidate for the Preferred Employment Sites list for Settle, subject to Stage 2 analysis below, and also a possible comparison of the site's merits with other sustainable sites in Settle if a surplus of sites exists.

Stage 2: District Level Analysis

(I) Site Proximity to Designated Landscape Features

A.	Site is likely to have potential to harm the special qualities of the designated landscapes of the YDNP or the AONB, and any harm	No
	cannot be mitigated against.	
В.	The location of the site in the context of the settlement (i.e. north-west, central, south-east, etc.; this gives an indication of relative	South
	proximity to YDNP or AONB, whichever is the nearest).	

(II) Site Proximity to Designated Natural Environment Features

A. Site is likely to have potential to harm the special qualities of the designated landscapes of the SPA, SAC or Ramsar, and any har cannot be mitigated against.	m No
B. The location of the site in the context of the settlement (i.e. north-west, central, south-east, etc.; this gives an indication of relative proximity to a SPA, SAC or Ramsar, whichever is the nearest).	South

(III) Site Position in relation to Health & Safety Executive (HSE) Zone

A. The site lies in the outer Health & Safety Executive zone, or not in an HSE zone.	Yes
B. The site lies in the Health & Safety Executive middle zone.	
C. The site lies in the Health & Safety Executive inner zone.	

Result: The site passes all three District Level Analyses. After a comparison with other Pool of Site options in Settle, the site is not considered suitable as a **Preferred Site** in this settlement. The ELR recommends that this site, together with another site in Giggleswick (SG083) and three sites in Settle (SG063, SG064 & SG067) are allocated for employment use subject to an assessment of the appropriate level of employment land required at Settle. Each of these sites perform poorly when appraised against objectives 3,4,5, 11 & 14 in terms of their location due to the fact that each of these sites are detached from the built up areas of Settle and Giggleswick. Given the fact that there are no sites in Settle or Giggleswick which perform positively when subject to the

sustainability appraisal process and that not all sites recommended for allocation in the ELR are required, the council has to identify preferred employment site/s based on how the sites perform in respect of other SA objectives. All of Site SG083 is at high risk for surface water flooding, as identified in the Council's Jan 2017 SFRA, therefore it is considered that employment development on this site would have minor negative effects. When compared to the outcome of the SA for the other potential employment allocations in Settle and Giggleswick this site has not been identified as a preferred employment site.

Craven Local Plan: Employment Site Selection Process

Settlement Name: Settle

Site Number and Address: SG060, Premises and fire station, Mill Close and Kings Mill lane

Stage 1: Settlement Level Analysis (Sustainability Appraisal)



Result: Site performs satisfactorily in the Sustainability Analysis. The site is deemed sustainable in order to enter the **Pool of Sites** (with mitigation measures and recommendations). The site is a candidate for the Preferred Sites list for Settle, subject to Stage 2 analysis below, and also a possible comparison of the site's merits with other sustainable sites in Settle if a surplus of sites exists.

Stage 2: District Level Analysis

(I) Site Proximity to Designated Landscape Features

A. Site is likely to have potential to harm the special qualities of the designated landscapes of the YDNP or the AONB, and a cannot be mitigated against.	any harm No
B. The location of the site in the context of the settlement (i.e. north-west, central, south-east, etc.; this gives an indication of rel proximity to YDNP or AONB, whichever is the nearest).	lative Central

(II) Site Proximity to Designated Natural Environment Features

A.	Site is likely to have potential to harm the special qualities of the designated landscapes of the SPA, SAC or Ramsar, and any harm	No	
	cannot be mitigated against.		
В.	The location of the site in the context of the settlement (i.e. north-west, central, south-east, etc.; this gives an indication of relative	Central	
	proximity to a SPA, SAC or Ramsar, whichever is the nearest).	33.16.41	

(III) Site Position in relation to Health & Safety Executive (HSE) Zone

A. The site lies in the outer Health & Safety Executive zone, or not in an HSE zone.	Yes
B. The site lies in the Health & Safety Executive middle zone.	
C. The site lies in the Health & Safety Executive inner zone.	

Result: The site passes all four District Level Analyses. After a comparison with other Pool of Site options in Settle, the site is considered suitable as a **Preferred Site** in this settlement.

Narrative of Site Analysis

When subject to SA this site returns a majority of positive results, with some negative and neutral results in the analysis. The ELR recommends that this site should be promoted as a commercially led mixed use regeneration opportunity, offering potential to enhance this part of town. Regeneration of the site provides opportunities for improvements to environmental quality and enhanced connections in this part of the town. The site is entirely located within FZ1 and is centrally located, allowing good access to services and facilities on site. As such this site is identified as a preferred commercially led mixed use regeneration opportunity site.

Net Developable Area: 1.654 hectares.

Development Principles:

Use

- Proposals will enhance the role of Sowarth Industrial Estate as a multi-use town centre business park, including a mix of employment, retail and
 leisure uses that complement and underpin the regeneration of this town centre business park;
- Opportunity for a limited amount of residential use, in keeping with the residential areas to the north of the site, and incorporating pedestrian links to the town centre where possible;
- Existing business, commercial and retail uses and activities are to be retained where possible and enhanced.

Access

• Principal vehicular accesses to be gained from Kirkgate and Kings Mill Lane.

Flood risk mitigation

• A Flood Risk Assessment is required and proposals will need to address and mitigate flood risk including making use of Sustainable Urban Drainage Systems (SUDS) to mitigate run off and localised flood risk.

Heritage significance

- A ground work assessment will be required as part of the on-site works to investigate areas of potential archaeological significance;
- Regeneration proposals will take account of the setting and significance of designated heritage assets (Conservation Area and listed buildings) in the immediate surroundings of the regeneration opportunity.

Ground Conditions/Contamination

• Given the current industrial use on site a ground conditions assessment is required to consider the potential presence of ground contaminants arising from historical uses/activities.

Masterplan

• A Masterplan for the regeneration opportunity area, including the incorporation of the development and design principles detailed above, shall be produced in collaboration with, and to the satisfaction of, the local planning authority and other key stakeholders. Development proposals will be expected to accord with the principles of the Masterplan. Regeneration should not occur on a piecemeal basis and a comprehensive approach to redevelopment is expected.

Site Assembly

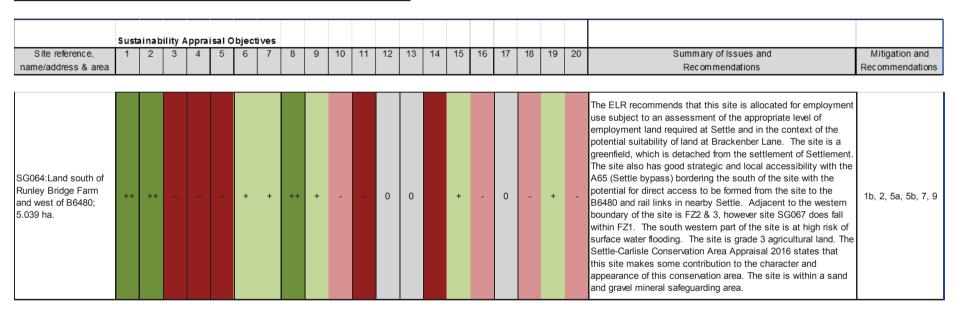
- The opportunity area is in a range of ownerships and assembling the site will influence delivery timescales. Site assembly powers will be considered for use where it is expedient, appropriate and necessary for regeneration to succeed.
- Development proposals on this site must accord with all relevant policies of the local plan

Craven Local Plan: Employment Site Selection Process

Settlement Name: Settle

Site Number and Address: Land south of Runley Bridge Farm and west of B6480

Stage 1: Settlement Level Analysis (Sustainability Appraisal)



Result: Site performs satisfactorily in the Sustainability Analysis. The site is deemed sustainable in order to enter the **Pool of Sites** (with mitigation measures and recommendations). The site is a candidate for the Preferred Sites list for Settle, subject to Stage 2 analysis below, and also a possible comparison of the site's merits with other sustainable sites in Settle if a surplus of sites exists.

Stage 2: District Level Analysis

(I) Site Proximity to Designated Landscape Features

А	A. Site is likely to have potential to harm the special qualities of the designated landscapes of the YDNP or the AONB, and any harm cannot be mitigated against.	No
В	3. The location of the site in the context of the settlement (i.e. north-west, central, south-east, etc.; this gives an indication of relative	South
	proximity to YDNP or AONB, whichever is the nearest).	

(II) Site Proximity to Designated Natural Environment Features

A.	Site is likely to have potential to harm the special qualities of the designated landscapes of the SPA, SAC or Ramsar, and any harm cannot be mitigated against.	No
В.	The location of the site in the context of the settlement (i.e. north-west, central, south-east, etc.; this gives an indication of relative proximity to a SPA, SAC or Ramsar, whichever is the nearest).	South

(III) Site Position in relation to Health & Safety Executive (HSE) Zone

A. The site lies in the outer Health & Safety Executive zone, or not in an HSE zone.	Yes
B. The site lies in the Health & Safety Executive middle zone.	
C. The site lies in the Health & Safety Executive inner zone.	

Result: The site passes all four District Level Analyses. After a comparison with other Pool of Site options in Settle, the site is considered suitable as a **Preferred Site** in this settlement.

Narrative of Site Analysis

When subject to SA this site returns a mixture of positive, negative and neutral results in the analysis. The ELR recommends that this site, together with another site in Giggleswick (SG083) and three sites in Settle (SG063, SG064 & SG067) are allocated for employment use subject to an assessment of the appropriate level of employment land required at Settle. Each of these sites perform poorly when appraised against objectives 3,4,5, 11 & 14 in terms of their location due to the fact that each of these sites are detached from the built up areas of Settle and Giggleswick. Given the fact that there are no sites in Settle or Giggleswick which perform positively when subject to the sustainability appraisal process and that not all sites recommended for allocation in the ELR are required, the council has to identify preferred employment site/s based on how the sites perform in respect of other SA objectives. The Settle-Carlisle Conservation Area Appraisal 2016 states that this site makes some contribution to the character and appearance of this conservation area, therefore it is considered that employment development on this site would have a neutral effect. The site is entirely located within FZ1, with the south western part at high risk of surface water flooding. When compared to the outcome of the SA for the other potential employment allocations in Settle and Giggleswick it is considered that given the fact that the site has good access to the A65 with the potential for direct access to be formed to the B6480, is located at the entrance to the town of Settle; a 2 tier settlement, is at low risk of flooding and that the site makes some contribution (rather than strong) to the Settle-Carlisle Conservation Area Appraisal this site is identified as a preferred employment site.

Net Developable Area: 5.039 hectares.

Development Principles:

- The site is allocated as employment led mixed use site with an element of residential. A minimum of 2.6 ha shall be for B1, B2 and B8 uses.
- The site is a greenfield site in a prominent location on the edge of Settle. Development proposals for this site will incorporate biodiversity and landscape mitigation(s).
- There is a requirement for a Biodiversity Appraisal to assess the existing ecological conditions on the site. This is to be accompanied by a
 standardised Biodiversity Mitigation Plan (BMP) which must cover matters of both habitat and protected species, with the aim that negative effects
 on biodiversity are avoided or suitably offset, and enhancement effects are implemented.
- A hydrological investigation and bird survey in relation to impacts on River Ribble (Long Preston Deeps SSSI) is required.
- Siting and design of high quality development on the site to conserve the significance of heritage assets (listed buildings and scheduled ancient monuments) on the site and their settings. A suitable density of development will be incorporated on more visually sensitive parts of the site.
- A ground work assessment is required as part of the on-site works to investigate areas thought to be of archaeological significance.

- As the site is in a prominent location, development proposals will be carefully and sensitively designed to minimise visual impact on the character and appearance of the area, and include measures to minimise impacts on air quality, noise and light pollution. New proposals will include a comprehensive landscaping scheme to filter views of the development from east and west. Semi mature trees will be planted for immediate effect.
- The existing stone boundary walls will be retained.
- A Landscape Visual Impact Assessment (LVIA) is required to assess the likely effects of change on the landscape as a result of the development, specifically on views into and out of the Yorkshire Dales National Park. The LVIA will help locate and design the development so that negative landscape effects are avoided, appropriately reduced or offset.
- Access to the site is to be gained from the B6480.
- Development proposals on this site must accord with all relevant policies of the local plan.

Settlement Name: Bentham

Site Number and Address: HB006 East of Duke Street and to rear of Main Street, Higher Bentham 0.206ha

Stage 1: Settlement Level Analysis (Sustainability Appraisal)

	Sust	ainab	ility /	Appra	isal C	bject	ives															
Site reference,	1	2	3	4	5	6	7	8	9	10	11	12	13	14	15	16	17	18	19	20	Summary of Issues and	Mitigation and
name/address & area																					Recommendations	Recommendations
HB006 East of Duke Street and to rear of Main Street, Higher Bentham 0.206ha	0	0	+	+	+	+	0	0	++	+	0	0	++	0	+	+	+	0	+	+	The site once benefitted from planning permission for the construction of three dwellings, but the constrained nature of the site leaves doubt about its capacity to accommodate more. On current evidence, the site may not be capable of accommodating at least five dwellings, despite being 0.206ha in area, and is therefore not suitable for allocation due to its small size.	Unsuitable for allocation

Settlement Name: Bentham

Site Number and Address: HB008 Land south west of police yard, Main St, High Bentham 0.158ha

Stage 1: Settlement Level Analysis (Sustainability Appraisal)

	Sust	ainab	ility /	Appra	isal C	Object	ives															
Site reference, name/address & area	1	2	3	4	5	6	7	8	9	10	11	12	13	14	15	16	17	18	19	20	Summary of Issues and Recommendations	Mitigation and Recommendations
HB008 Land south west of police yard, Main St, High Bentham 0.158ha	0	0	++	++	++	++	0		+	+	0	+	++	+	+	++	++	0	+	+	The developable area of the site is restricted by a wayleave for a public sewer. Therefore, on current evidence, the site may not be capable of accommodatiing at least five dwellings, despite being 0.158ha in area. In addition, the local highway authority advises that site has no direct connection/frontage to a public highway and an acceptable access cannot be formed. The site is in a location where there is some surface water flood risk. The site is not suitable for allocation due to its small size and	Unsuitable for

Settlement Name: Bentham

Site Number and Address: HB013 Land adjacent to Lairgill House, Mount Pleasant, Higher Bentham 0.11ha.

Stage 1: Settlement Level Analysis (Sustainability Appraisal)

	Susta	ainab	ility A	Appra	isal C	Object	tives															
Site reference,	1	2	3	4	5	6	7	8	9	10	11	12	13	14	15	16	17	18	19	20	Summary of Issues and	Mitigation and
name/address & area																					Recommendations	Recommendations
HB013 Land adjacent to Lairgill House, Mount Pleasant, Higher Bentham 0.11ha.																					The site has planning permission for one dwelling (decision no. 08/2009/9390).	Allocation not necessary

Settlement Name: Bentham

Site Number and Address: HB020 Storage Yard and premises, west of Mayfield Road, High Bentham 0.266ha.

Stage 1: Settlement Level Analysis (Sustainability Appraisal)

	Sust	ainab	ility /	Appra	isal C	bject	ives															
Site reference,	1	2	3	4	5	6	7	8	9	10	11	12	13	14	15	16	17	18	19	20	Summary of Issues and	Mitigation and
name/address & area																					Recommendations	Recommendations
HB022 North of Bigber Farm Higher Bentham 1.812ha	0	0	-	-	-	+	0		++	-	0		++	-	+	-	-	0	+	+	The local highway authority advises that the site has no existing access and an acceptable access onto the B6480 is not achievable due to restricted visibility. The LHA is unclear as to whether the Barghs Meadow access road adjoins the site or whether there is a ransom strip. The site makes a strong contribution to the recommended conservation area for High Bentham. The site is unsuitable for a housing allocation due to inadequacey or uncertainty of access and heritage impact.	Unsuitable for allocation

Result: Site does not perform to an adequate standard in the Sustainability Analysis, and the site is not deemed sustainable in order to enter the **Pool of Sites**. The site has the majority of its area under Flood Zone Risk 2 and 3, which is a determining impediment to selection.

Settlement Name: Bentham

Site Number and Address: HB029 East of Rose Cottage, Wenning Avenue, High Bentham 0.271 ha

Stage 1: Settlement Level Analysis (Sustainability Appraisal)

	Sust	ainab	ility /	Appra	isal O	bject	ives															
Site reference, name/address & area	1	2	3	4	5	6	7	8	9	10	11	12	13	14	15	16	17	18	19	20	Summary of Issues and Recommendations	Mitigation and Recommendations
HB029 East of Rose Cottage, Wenning Avenue, High Bentham 0.271 ha	0	0	-	-	-	+	0	-		-	0	+	++	-	+	-	-	0	+		The site is in FZ2, FZ3a and FZ3b, is partly at risk from surface water flooding (30, 100 and 1000 year extent) and the risk of groundwater emergence is 50-75%. The site is unsuitable for a housing allocation due to flood risk.	

Result: Site does not perform to an adequate standard in the Sustainability Analysis, and the site is not deemed sustainable in order to enter the **Pool of Sites**. The site has the majority of its area under Flood Zone Risk 2 and 3, which is a determining impediment to selection.

Settlement Name: Bentham

Site Number and Address: HB034 High Bentham Water Treatment Works 0.518 ha

Stage 1: Settlement Level Analysis (Sustainability Appraisal)

	Sust	ainab	ility A	Appra	isal O	bject	ives															
Site reference,	1	2	3	4	5	6	7	8	9	10	11	12	13	14	15	16	17	18	19	20	0 Summary of Issues and	Mitigation and
name/address & area																					Recommendations	Recommendations
HB034 High Bentham Water Treatment Works 0.518 ha.	0	0				0	0		++	+	+	+	++	-	+			0	+	+	The site is not within, adjoining or adjacent to a settlement (it is located in open countryside). Access is via an unadopted road (track). The site is not suitable for allocation due to its isolated location and inadequate access.	Unsuitable for allocation

Settlement Name: Bentham

Site Number and Address: HB035 Cample Hatcheries, Low Bentham Road, High Bentham 0.501 ha

Stage 1: Settlement Level Analysis (Sustainability Appraisal)

	Susta	ainab	ility A	Appra	isal C	Object	ives															
Site reference,	1	2	3	4	5	6	7	8	9	10	11	12	13	14	15	16	17	18	19	20	Summary of Issues and	Mitigation and
name/address & area																					Recommendations	Recommendations
HB035 Cample Hatcheries, Low Bentham Road, High Bentham 0.501 ha																					The site has planning permission for residential development (decision no. 08/2014/15067).	Allocation not necessary

Settlement Name: Bentham

Site Number and Address: HB040 Land to north of B6480, east of Tatterthorn Road, High Bentham 1.376 ha

Stage 1: Settlement Level Analysis (Sustainability Appraisal)

	Sust	ainab	ility A	Appra	isal C	Object	ives															
Site reference,	1	2	3	4	5	6	7	8	9	10	11	12	13	14	15	16	17	18	19	20	Summary of Issues and	Mitigation and
name/address & area																					Recommendations	Recommendations
HB040 Land to north of B6480, east of Tatterthom Road, High Bentham 1.376 ha	0	0				0	0		+	0	0	+	++		+			0	+		The site is not within, adjoining or adjacent to the settlement (it is located in open countryside). The local highway authority advises that the site does not include sufficient road frontage to enable an acceptable access to be formed. The site is in FZ1, but partly at risk from surface water flooding (Fowgill Beck) and groundwater emergence (25-50%). The site is not suitable for allocation due to its isolated location and inadequate access.	

Settlement Name: Bentham

Site Number and Address: HB041 Land to south of B6480, east of Belle Bank, High Bentham 0.988ha

Stage 1: Settlement Level Analysis (Sustainability Appraisal)

	Sust	ainab	ility /	Appra	isal C	Object	ives															
Site reference,	1	2	3	4	5	6	7	8	9	10	11	12	13	14	15	16	17	18	19	20	Summary of Issues and	Mitigation and
name/address & area																					Recommendations	Recommendations
HB041 Land to south of B6480, east of Belle Bank, High Bentham 0.988ha	0	0				0	0		+	0	0	+	++		+			0	+	+	The site is not within, adjoining or adjacent to the settlement (it is located in open countryside). The local highway authority advises that the site does not include sufficient road frontage to enable an acceptable access to be formed. The site is in FZ1, but partly at risk from surface water flooding (Fowgill Beck) and groundwater emergence (25-50%). The site is not suitable for allocation due to its isolated location and inadequate access.	Unsuitable for

Settlement Name: Bentham

Site Number and Address: HB045 Land north of Windy Hill, adjacent to Bull Copy, High Bentham 0.597ha

Stage 1: Settlement Level Analysis (Sustainability Appraisal)

	Sust	ainab	ility A	Appra	isal O	bject	ives															
Site reference,	1	2	3	4	5	6	7	8	9	10	11	12	13	14	15	16	17	18	19	20	Summary of Issues and	Mitigation and
name/address & area																					Recommendations	Recommendations
HB045 Land north of Windy Hill, adjacent to Bull Copy, High Bentham 0.597ha	0	0				0	0	-	++	0	0	+	++		+			0	+	+	The site is not within, adjoining or adjacent to the settlement (it is located in open countryside) and is therefore not suitable for allocation due to its isolated location.	Unsuitable for allocation

Settlement Name: Bentham

Site Number and Address: HB046 Land to north of former Legion Hut, Grasmere Drive, High Bentham 0.011 ha

Stage 1: Settlement Level Analysis (Sustainability Appraisal)

	Sust	ainab	ility A	Appra	isal C	Object	ives															
Site reference,	1	2	3	4	5	6	7	8	9	10	11	12	13	14	15	16	17	18	19	20	Summary of Issues and	Mitigation and
name/address & area																					Recommendations	Recommendations
HB046 Land to north of former Legion Hut, Grasmere Drive, High Bentham 0.011 ha.	0	0	++	++	++	++	0		+	+	+	0	++	+	+	++	++	0	+		The site is less than 0.1 hectares in size and is not capable of accommodating at least 5 dwellings. There are no comments from the local highway authority. The site is in FZ1, but in an area at risk from surface water. The conservation area appraisal highlights a Tree Preservation Order on the site. The site is in a central location, but is not suitable for allocation due to its small size.	Unsuitable for allocation

Settlement Name: Bentham

Site Number and Address: HB047 Land to the east of Duke Street, High Bentham 0.068ha

Stage 1: Settlement Level Analysis (Sustainability Appraisal)

	Susta	ainab	ility A	Appra	isal C	bject	ives															
Site reference,	1	2	3	4	5	6	7	8	9	10	11	12	13	14	15	16	17	18	19	20		Mitigation and
name/address & area																					Recommendations	Recommendations
HB047 Land to the east of Duke Street, High Bentham 0.068ha	0	0	0	0	0	+	0	0	+	+	+	0	++	0	+	+	+	0	+	+	The site is less than 0.1 hectares in size and is not capable of accommodating at least 5 dwellings. The site is in FZ1, but in an area at risk from surface water. The site is within the recommended conservation area and makes some contribution. Flood risk and heritage impact may be a concern, but the site is not suitable for allocation due to its small size.	Unsuitable for allocation

Settlement Name: Bentham

Site Number and Address: HB050 Land Adjacent To Springfield Crescent, High Bentham 0.216ha

Stage 1: Settlement Level Analysis (Sustainability Appraisal)

	Susta	ainab	ility A	Appra	isal C	Object	tives															
Site reference,	1	2	3	4	5	6	7	8	9	10	11	12	13	14	15	16	17	18	19	20	Summary of Issues and	Mitigation and
name/address & area																					Recommendations	Recommendations
HB050 Land Adjacent																						
To Springfield																					The site has planning permission for two dwellings (decision no.	Allocation not
Crescent, High																					08/2013/13808).	necessary
Bentham 0.216ha																						

Settlement Name: Bentham

Site Number and Address: HB051 Land adjacent to 4 Goodenber Road, High Bentham 0.024ha

Stage 1: Settlement Level Analysis (Sustainability Appraisal)

	Sust	ainab	ility /	Appra	isal (Object	ives															
Site reference,	1	2	3	4	5	6	7	8	9	10	11	12	13	14	15	16	17	18	19	20		Mitigation and
name/address & area																					Recommendations	Recommendations
HB051 Land adjacent to 4 Goodenber Road, High Bentham 0.024ha	0	0	++	++	++	++	0	+	++	+	+	0	++	+	+	++	++	0	+	+	The site is less than 0.1 hectares in size and is not capable of accommodating at least 5 dwellings. The local highway authority advises that safe access is possible. The site is in FZ1 and, whilst surrounded by areas at risk from surface water flooding, is not at risk itself. The site is within the recommended conservation area and adjoins a grade II listed building (Bentham Youth Centre). Flood risk and heritage impact may be a concern, but the site is not suitable for allocation due to its small size.	allocation

Settlement Name: Bentham

Site Number and Address: HB054 Land adjacent to Ford House, Low Bentham Road, High Bentham 0.15ha

Stage 1: Settlement Level Analysis (Sustainability Appraisal)

	Sust	ainal	oility	Appra	isal (Object	tives															
Site reference, name/address & area	1	2	3	4	5	6	7	8	9	10	11	12	13	14	15	16	17	18	19	20	Summary of Issues and Recommendations	Mitigation and Recommendations
HB054 Land adjacent to Ford House, Low Bentham Road, High Bentham 0.15ha	0	0	-	-	-	+	0	?	++	-	0	+	++	-	+	-	-	0	+	+	The site adjoins Low Bentham Road, but currently there are no comments from the local highway authority. The site makes no contribution to the recommended conservation area, but currently there are no comments from the county archaeologica service. At 32 dwellings per hectare, the site is not quite big enough to accommodate at least five dwellings. The site is not suitable for allocation due to current uncertainty over access and archaeology and due to its small size. It is also likely that	
																					and archaeology and due to its small size. It is also likely that the site will form part of a Green Wedge designation to be included in the emerging local plan.	

Settlement Name: Bentham

Site Number and Address: LB010 West of Greenfoot Lane, Lower Bentham 0.367 ha

Stage 1: Settlement Level Analysis (Sustainability Appraisal)

	Susta	ainab	ility /	Appra	isal C	bjec	tives															
Site reference,	1	2	3	4	5	6	7	8	9	10	11	12	13	14	15	16	17	18	19	20	Summary of Issues and	Mitigation and
name/address & area																					Recommendations	Recommendations
LB010 West of Greenfoot Lane, Lower Bentham 0.367 ha.																					The site has planning permission for four dwellings (decision no. 08/2015/16248).	Allocation not necessary

Settlement Name: Bentham

Site Number and Address: LB011 Land at Greenhead, Cross Lane, Lower Bentham 0.1994ha

Stage 1: Settlement Level Analysis (Sustainability Appraisal)

	Sust	ainab	ility A	Appra	isal C	bject	tives															
Site reference,	1	2	3	4	5	6	7	8	9	10	11	12	13	14	15	16	17	18	19	20	Summary of Issues and	Mitigation and
name/address & area																					Recommendations	Recommendations
LB011 Land at Greenhead, Cross Lane, Lower Bentham 0.1994ha.																					The site has planning permission for one dwelling (decision no. 08/2015/15552).	Allocation not necessary

Settlement Name: Bentham

Site Number and Address: LB016 Harley Bank, Off Main Street, Low Bentham 0.107ha

Stage 1: Settlement Level Analysis (Sustainability Appraisal)

	Sust	ainab	oility /	Appra	isal C	bject	ives															
Site reference,	1	2	3	4	5	6	7	8	9	10	11	12	13	14	15	16	17	18	19	20	Summary of Issues and	Mitigation and
name/address & area																					Recommendations	Recommendations
LB016 Harley Bank, Off Main Street, Low Bentham 0.107ha	f																				The site has planning permission for one dwelling (decision no. 08/2013/13284; discharge of conditions 08/2014/14823).	Allocation not necessary

Settlement Name: Bentham

Site Number and Address: LB017 Land to the west of Greenfoot Lane, Low Bentham 0.085 ha

Stage 1: Settlement Level Analysis (Sustainability Appraisal)

	Sust	ainab	ility /	Appra	isal C	Object	ives															
Site reference,	1	2	3	4	5	6	7	8	9	10	11	12	13	14	15	16	17	18	19	20		Mitigation and
name/address & area																					Recommendations	Recommendations
LB017 Land to the west of Greenfoot Lane. Low Bentham 0.085 ha		0	0	0	0	+	0		+	-	0	-	++	-	+	0	0	0	+	+	The site is less than 0.1 hectares in size and is not capable of accommodating at least 5 dwellings. The local highway authority advises that the site has no direct connection/frontage to a public highway. The site is in FZ1, but is also in an area at risk from surface water flooding and with a 25-50% risk of groundwater emergence. The site is within the recommended conservation area and makes a strong contribution. The site is not suitable for allocation due to its small size, inadequate access and heritage impact.	Unsuitable for allocation

Settlement Name: Bentham

Site Number and Address: LB019 Land to south west of Crow Trees, Low Bentham, 0.028 ha

Stage 1: Settlement Level Analysis (Sustainability Appraisal)

	Sust	ainab	ility A	Appra	isal C	bject	ives															
Site reference,	1	2	3	4	5	6	7	8	9	10	11	12	13	14	15	16	17	18	19	20	Summary of Issues and	Mitigation and
name/address & area																					Recommendations	Recommendations
LB019 Land to south west of Crow Trees, Low Bentham, 0.028 ha	0	0	++	++	++	+	0		++	+	+	+	++	0	+	++	++	0	+	+	The site is less than 0.1 hectares in size and is not capable of accommodating at least 5 dwellings. The local highway authority advises that site does not include a sufficient frontage to enable an acceptable access to be formed onto the public highway. The site is in FZ1, with no risk from surface water and 25-50% risk from groundwater. The site is within the recommended conservation area. The site is not suitable for allocation due to its small size and inadequate access.	Unsuitable for

Settlement Name: Bentham

Site Number and Address: LB020 Former Sedbergh Junior School, Low Bentham 4.93ha.

Stage 1: Settlement Level Analysis (Sustainability Appraisal)

Site reference,	1	ainab 2	ility /	Appra 4	isal C	Object	ives	8	9	10	11	12	13	14	15	16	17	18	19	20	Summary of Issues and	Mitigation and
name/address & area																					Recommendations	Recommendations
LB020 Former Sedbergh Junior School, Low Bentham 4.93ha.	0	0				0	0	-		+	+	?	++		+			0	+	+	The site is not within, adjoining or adjacent to the settlement (it is part of a distinct enclave located to the southwest). It includes playing fields and land within FZ1, 2, 3a and 3b. The local highway authority advises that an acceptable access can be formed on the B6480. The site is within and adjoining the recommended conservation, makes a strong contribution and contains key listed buildings, but disruptive C20 buildings may offer an opportunity for improvement. Whilst there are potential heritage benefits, the site is not suitable for allocation due to its isolated location, loss of playing fields and flood risk.	Unsuitable for allocation

Settlement Name: Bentham

Site Number and Address: LB022 Town Head Farm, Burton Road, Low Bentham 0.142ha

Stage 1: Settlement Level Analysis (Sustainability Appraisal)

	Susta	ainab	ility A	Appra	isal C	bject	tives															
Site reference,	1	2	3	4	5	6	7	8	9	10	11	12	13	14	15	16	17	18	19	20	Summary of Issues and	Mitigation and
name/address & area																					Recommendations	Recommendations
LB022 Town Head Farm, Burton Road, Low Bentham 0.142ha																					The site has planning permission for four dwellings (decision no. 08/2014/14386; discharge of conditions 08/2015/16291, 08/2016/16576).	Allocation not necessary

Settlement Name: Bentham

Site Number and Address: LB024 Recreation ground adjacent to Burton Road, Low Bentham 0.195ha

Stage 1: Settlement Level Analysis (Sustainability Appraisal)

	Susta	ainab	ility A	Appra	isal C	bject	tives															
Site reference,	1	2	3	4	5	6	7	8	9	10	11	12	13	14	15	16	17	18	19	20	Summary of Issues and	Mitigation and
name/address & area																					Recommendations	Recommendations
LB024 Recreation ground adjacent to Burton Road, Low Bentham 0.195ha.																					The site has planning permission for two dwellings (decision no 08/2016/16604).	. Allocation not necessary

Settlement Name: Bentham

Site Number and Address: HB001 Golf Club car park and clubhouse, Robin Lane, Higher Bentham 0.674ha.

Stage 1: Settlement Level Analysis (Sustainability Appraisal)

	Sust	ainab	ility /	Appra	isal C	Object	tives			40	44	40	10	44	45	40	47	40	40	1 00		Les e
Site reference, name/address & area	1	2	3	4	5	0	'	8	9	10	11	12	13	14	15	16	17	18	19	20	, , , , , , , , , , , , , , , , , , , ,	Mitigation and Recommendations
Hame/address & area																				-	Recommendations	Recommendations
HB001 Golf Club car park and clubhouse, Robin Lane, Higher Bentham 0.674ha.	0	0	-	-	-	+	0	-	++	+	+	+	++	0	+	-	-	0	+	+	Development would result in the loss of facilities ancillary to a sports pitch, i.e. the loss of a golf course car park and clubhouse. Therefore, a housing allocation is unlikely to be appropriate, unless the means to deliver equivalent replacement facilities can be secured.	Unsuitable for allocation

Result: Site does not perform to an adequate standard in the Sustainability Analysis, and the site is not deemed sustainable in order to enter the **Pool of Sites**. Development would result in the loss of facilities ancillary to a sports pitch, i.e. the loss of a golf course car park and clubhouse. Therefore, a housing allocation is unlikely to be appropriate, unless the means to deliver equivalent replacement facilities can be secured.

Settlement Name: Bentham

Site Number and Address: HB003 Bank Head, west of Robin Lane, south of Lakeber Drive, Higher Bentham 0.902ha

Stage 1: Settlement Level Analysis (Sustainability Appraisal)

Site reference, name/address & area	Sust	ainab 2	ility A	Appra 4	isal O	bject 6	ives 7	8	9	10	11	12	13	14	15	16	17	18	19	20	Summary of Issues and Recommendations	Mitigation and Recommendations
HB003 Bank Head, west of Robin Lane, south of Lakeber Drive, Higher Bentham 0.902ha	0	0	+	+	+	++	0		++	+	0	+	++	-	+	+	+	0	+	+	The local highway authority advises that an access with acceptable visibility cannot be provided due to the road alignment along the site frontage. Therefore, the site is unsuitable for a housing allocation.	Unsuitable for allocation

Result: Site does not perform to an adequate standard in the Sustainability Analysis, and the site is not deemed sustainable in order to enter the **Pool of Sites**. The site presents an inadequate road access, which is a determining impediment to selection.

Settlement Name: Bentham

Site Number and Address: HB017 West of Station Road, south of railway station, High Bentham 1.153 ha

Stage 1: Settlement Level Analysis (Sustainability Appraisal)

	Sust	ainab	ility A	Appra	isal C	bject	ives															
Site reference, name/address & area	1	2	3	4	5	6	7	8	9	10	11	12	13	14	15	16	17	18	19	20	Summary of Issues and Recommendations	Mitigation and Recommendations
HB017 West of Station Road, south of railway station, High Bentham 1.153 ha	-	-	+	+	+	+	0	+	++	+	+	+	++	+	+	+	+	0	+	+	The site is used for business/employment purposes. The site is in FZ1, with no risk from surface water and a risk of groundwater emergence of 50-75%. Development of the site would be likely to have a low impact on biodiversity value. The ELR recommends retention for employment use.	

Result: Although the site performs to an adequate standard in the Sustainability Analysis, the site is not deemed suitable to enter the **Pool of Sites** because the ELR recommends that this site should be considered for employment.

Settlement Name: Bentham

Site Number and Address: HB022 North of Bigber Farm Higher Bentham 1.812ha

Stage 1: Settlement Level Analysis (Sustainability Appraisal)

	Sust	ainab	ility /	Appra	isal C	bject	ives															
Site reference, name/address & area	1	2	3	4	5	6	7	8	9	10	11	12	13	14	15	16	17	18	19	20	Summary of Issues and Recommendations	Mitigation and Recommendations
HB022 North of Bigber Farm Higher Bentham 1.812ha	0	0	-	-	-	+	0		++	-	0	-	++	-	+	-	-	0	+	+	The local highway authority advises that the site has no existing access and an acceptable access onto the B6480 is not achievable due to restricted visibility. The LHA is unclear as to whether the Barghs Meadow access road adjoins the site or whether there is a ransom strip. The site makes a strong contribution to the recommended conservation area for High Bentham. The site is unsuitable for a housing allocation due to inadequacey or uncertainty of access and heritage impact.	Unsuitable for allocation

Result: Site does not perform to an adequate standard in the Sustainability Analysis, and the site is not deemed sustainable in order to enter the **Pool of Sites**. The site presents an inadequate or uncertain road access and negative heritage impact, which are determining impediments to selection.

Settlement Name: Bentham

Site Number and Address: HB023 North of Low Bentham Road, rear of Furness Drive, High Bentham 3.143ha

Stage 1: Settlement Level Analysis (Sustainability Appraisal)

	Sust	ainab	ility /	Appra	isal O	bject	ives															
Site reference,	1	2	3	4	5	6	7	8	9	10	11	12	13	14	15	16	17	18	19	20		Mitigation and
name/address & area																					Recommendations	Recommendations
HB023 North of Low Bentham Road, rear of Furness Drive, High Bentham 3.143ha	0	0	-	-	•	+	0	0	0	-	0		0	-	+	-	-	0	+	+	The site is in FZ1, but is at risk from surface water flooding (30, 100 and 1000 year extent). The site makes a strong contribution to the recommended conservation area for High Bentham. The site is unsuitable for a housing allocation due to surface water flood risk and heritage impact.	Unsuitable for allocation

Result: Site does not perform to an adequate standard in the Sustainability Analysis, and the site is not deemed sustainable in order to enter the **Pool of Sites**. The site presents surface water flood risk and negative heritage impact, which are determining impediments to selection.

Settlement Name: Bentham

Site Number and Address: HB027 Mount Pleasant, High Bentham 1.098ha

Stage 1: Settlement Level Analysis (Sustainability Appraisal)

	Sust	ainab	ility A	Appra	isal C	Object	ives															
Site reference, name/address & area	1	2	3	4	5	6	7	8	9	10	11	12	13	14	15	16	17	18	19	20	Summary of Issues and Recommendations	Mitigation and Recommendations
HB027 Mount Pleasant, High Bentham 1.098ha.	0	0	+	+	+	+	0	+	+	-	0	-	++	-	+	+	+	0	+	+	The draft ELR recommends that the site should not be allocated for employment. The site is in FZ1, but part is at risk from surface water flooding (mostly 1000 year extent) and the risk of groundwater emergence is 25-50%. In the conservation area appraisal, the site adjoins the recommended conservation area and is identified as making a strong contribution, forming part of a highly significant fixed view and incorporating a key building (Old Quarry earthworks). The site is unsuitable for a housing allocation due to heritage impact.	Unsuitable for

Result: Site does not perform to an adequate standard in the Sustainability Analysis, and the site is not deemed sustainable in order to enter the **Pool of Sites**. The site presents a negative heritage impact, which is a determining impediment to selection.

Settlement Name: Bentham

Site Number and Address: HB028 (part) South-west of Pye Busk, High Bentham 3.897ha

Stage 1: Settlement Level Analysis (Sustainability Appraisal)

Site reference,	Sust	ainab	ility /	Appra	isal C	Object	tives	8	0	10	11	12	13	14	15	16	17	18	19	20	Summary of Issues and	Mitigation and
name/address & area	Ė	_	Ŭ	<u> </u>	Ŭ	Ŭ	ĺ	Ŭ	Ů				.0		10			10	10		Recommendations	Recommendations
HB028 (part) Southwest of Pye Busk, High Bentham 3.897ha.	0	0	-	-	-	+	0	0	+	-	0	-	0	-	+	-	-	0	+	+	The site is in FZ1, but partly at risk from surface water flooding (30, 100 and 1000 year extent) with a risk of groundwater emergence of 25-50%. The site satisfies the local highway authority. The site makes a strong contribution to the recommended conservation area and forms part of an important general view from a key building (St Margaret's church, grade II listed). The site is grade 3 agricultural land. The site is of low biodiversity value, which could be enhanced, but is located in close proximity to a SSSI. Flood risk and potential impact on the SSSI may be a concern, but the site is unsuitable for allocation due to heritage impact.	Unsuitable for allocation

Result: Site does not perform to an adequate standard in the Sustainability Analysis, and the site is not deemed sustainable in order to enter the **Pool of Sites**. The site presents a negative heritage impact, which is a determining impediment to selection.

Settlement Name: Bentham

Site Number and Address: HB028 East of Station Road and south-west of Pye Busk, High Bentham 10.9ha

Stage 1: Settlement Level Analysis (Sustainability Appraisal)

Site reference, name/address & area	Sust	ainab	ility A	Appra 4	isal C	Object 6	ives	8	9	10	11	12	13	14	15	16	17	18	19	20	Summary of Issues and Recommendations	Mitigation and Recommendations
HB028 East of Station Road and south-west of Pye Busk, High Bentham 10.9ha.	0	0	-	-	+	+	0	-	+	-	-	-	++	-	+	-	-	0	+	+	The draft ELR recommends that the site should not be allocated for employment, but mixed use of unconstrained areas might be appropriate if aspirations can be realised. Potential for green infrastructure. The site is in FZ1, but areas are at risk from surface water flooding (30, 100 and 1000 year extent) and the risk of groundwater emergence ranges from >25% up to 50-75%. The site is grade 3 agricultural land. The conservation area appraisal shows the site adjoining the recommended conservation area, making a strong contribution and forming an important general view from a key building (St Margaret's church, grade II listed). The site does not appear suitable for allocation at this stage due to heritage impact and negatives for location, access, agriculture, landscape.	

Result: Site does not perform to an adequate standard in the Sustainability Analysis, and the site is not deemed sustainable in order to enter the **Pool of Sites**. The site presents a negative heritage impact and negatives for location, access, agriculture and landscape, which are determining impediments to selection.

Settlement Name: Bentham

Site Number and Address: HB030 Land off Duke Street, High Bentham 6.287ha

Stage 1: Settlement Level Analysis (Sustainability Appraisal)

	Sust	ainab	ility A	Appra	isal C	Object	ives																
Site reference, name/address & area	1	2	3	4	5	6	7	8	9	10	11	12	13	14	15	16	17	18	19	9 2	20	Summary of Issues and Recommendations	Mitigation and Recommendations
HB030 Land off Duke Street, High Bentham 6.287ha.	0	0	-	-	-	+	0		+	-	0	-	++	-	+	-	-	0	+	-	+	The local highway authority advises that an acceptable access cannot be achieved. Visibility is restricted (northerly). The site is in FZ1, but areas are at risk from surface water flooding (30, 100 and 1000 year extent). The site is grade 3 agricultural land. The conservation area appraisal shows the site adjoining and partly within the recommended conservation area, partly making a strong contribution and within highly and moderately significant fixed views. Access proposals would involve demolition of buildings within the recommended conservation area and within the highly significant fixed view. The site is not suitable for allocation due to inadequate access and heritage impact.	Unsuitable for allocation

Result: Site does not perform to an adequate standard in the Sustainability Analysis, and the site is not deemed sustainable in order to enter the **Pool of Sites**. The site presents an inadequate road access and a negative heritage impact, which are determining impediments to selection.

Settlement Name: Bentham

Site Number and Address: HB031 Auction Mart and land south of Mount Pleasant, High Bentham 1.18ha

Stage 1: Settlement Level Analysis (Sustainability Appraisal)

	Sust	ainab	ility	Appra	isal (Object	ives															
Site reference,	1	2	3	4	5	6	7	8	9	10	11	12	13	14	15	16	17	18	19	20	Summary of Issues and	Mitigation and
name/address & area																					Recommendations	Recommendations
HB031 Auction Mart and land south of Mount Pleasant, High Bentham 1.18ha	0	0	++	++	++	++	0		+	+	+	+	++	+	+	++	++	0	+	+	The ELR grades the site as poor and recommends allocation for mixed uses. The local highway authority advises that the site does not include sufficient frontage to enable an acceptable access to be formed. The site is in FZ1, but is partly at risk from surface water flooding (30, 100 and 1000 year extent), particularly near the B6480. The conservation area appraisal identifies a moderately significant view across part of the site, but no other contribution. The site is not suitable for allocation due to inadequate access.	Unsuitable for allocation. Landowner could discuss a trade-off for existing traffic with the highway authority. Other mitigations: 1b,2,5a,5b.

Result: Site does not perform to an adequate standard in the Sustainability Analysis, and the site is not deemed sustainable in order to enter the **Pool of Sites**. The site presents an inadequate road access, which is a determining impediment to selection.

Settlement Name: Bentham

Site Number and Address: HB032 Land adjoining Riverside Caravan Park, High Bentham 2.159ha

Stage 1: Settlement Level Analysis (Sustainability Appraisal)

	Sust	ainal	oility A	Appra	isal C	bject	ives															
Site reference,	1	2	3	4	5	6	7	8	9	10	11	12	13	14	15	16	17	18	19	20	Summary of Issues and	Mitigation and
name/address & area																					Recommendations	Recommendations
HB032 Land adjoining Riverside Caravan Park, High Bentham 2.159ha		0	-	-	-	+	0		++	-	0	+	++	-	+	-	-	0	+	+	The local highway authority advises that the site has no connection/frontage to a public highway (i.e. access cannot be provided). Therefore, the site is not suitable for allocation due to inadequate access.	Unsuitable for allocation

Result: Site does not perform to an adequate standard in the Sustainability Analysis, and the site is not deemed sustainable in order to enter the **Pool of Sites**. The site presents an inadequate road access, which is a determining impediment to selection.

Settlement Name: Bentham

Site Number and Address: HB033 Land east of Butts Lane and north of 1-9 Springfield, High Bentham 1.839 ha

Stage 1: Settlement Level Analysis (Sustainability Appraisal)

	Susta	ainab	ility A	Appra	isal C	Object	tives															
Site reference,	1	2	3	4	5	6	7	8	9	10	11	12	13	14	15	16	17	18	19	20	Summary of Issues and	Mitigation and
HB033 Land east of Butts Lane and north of 1-9 Springfield, High Bentham 1.839 ha	0	0	-	-	-	+	0		+	-	0	-	++	-	+		-	0	+	١.	Recommendations The local highway authority advises that visibility is restricted by the horizontal alignment of the road, the existing access is narrow and an acceptable access is not achievable. Access via HB025 may be a possibility. The site is in FZ1, but areas are at risk from surface water flooding (30, 100 and 1000 year extents and the risk of groundwater emergence is 25-50%. In the conservation area appraisal, the site adjoins the recommended conservation area and is identified as making a strong contribution. The site is not suitable for allocation due to	:) Unsuitable for allocation

Result: Site does not perform to an adequate standard in the Sustainability Analysis, and the site is not deemed sustainable in order to enter the **Pool of Sites**. The site presents an inadequate road access and a negative heritage impact, which are determining impediments to selection.

Settlement Name: Bentham

Site Number and Address: HB043 Land to east [west] of Fushetts Lane, High Bentham 0.497 ha

Stage 1: Settlement Level Analysis (Sustainability Appraisal)

	Sust	ainab	oility A	Appra	isal C	Object	ives															
Site reference, name/address & area	1	2	3	4	5	6	7	8	9	10	11	12	13	14	15	16	17	18	19	20	Summary of Issues and Recommendations	Mitigation and Recommendations
HB043 Land to east [west] of Fushetts Lane, High Bentham 0.497 ha	0	0	-	-	-	+	0		++	-	0	+	++	-	+	-	-	0	+	+	The local highway authority advises that the site has no direct connection/frontage to a public highway. Access is via an unadopted lane. The site is grade 3 agricultural land, on the edge of the settlement and is next to a builders' yard. The site is not suitable for allocation due to inadequate access.	Unsuitable for allocation

Result: Site does not perform to an adequate standard in the Sustainability Analysis, and the site is not deemed sustainable in order to enter the **Pool of Sites**. The site presents an inadequate road access, which is a determining impediment to selection.

Settlement Name: Bentham

Site Number and Address: HB048 Land to south of Mount Pleasant, High Bentham (HB027 part)

Stage 1: Settlement Level Analysis (Sustainability Appraisal)

	Sust	ainab	ility A	Appra	isal C	Object	ives															
Site reference, name/address & area	1	2	3	4	5	6	7	8	9	10	11	12	13	14	15	16	17	18	19	20	Summary of Issues and Recommendations	Mitigation and Recommendations
HB048 Land to south o Mount Pleasant, High Bentham (HB027 part)		0	+	+	+	+	0	+	+	-	0	-	++	-	+	+	+	0	+	+	The draft ELR recommends that the site should not be allocated for employment. The site is in FZ1, but part is at risk from surface water flooding (mostly 1000 year extent) and the risk of groundwater emergence is 25-50%. In the conservation area appraisal, the site adjoins the recommended conservation area and is identified as making a strong contribution, forming part of a highly significant fixed view and incorporating a key building (Old Quarry earthworks). The site is unsuitable for a housing allocation due to heritage impact.	Unsuitable for

Result: Site does not perform to an adequate standard in the Sustainability Analysis, and the site is not deemed sustainable in order to enter the **Pool of Sites**. The site presents a negative heritage impact, which is a determining impediment to selection.

Settlement Name: Bentham

Site Number and Address: HB053 Land to south of Golf Course and east of Robin Lane, High Bentham 5.089ha

Stage 1: Settlement Level Analysis (Sustainability Appraisal)

	Sust	ainab	ility A	Appra	isal C	Object	ives															
Site reference,	1	2	3	4	5	6	7	8	9	10	11	12	13	14	15	16	17	18	19	20	Summary of Issues and	Mitigation and
name/address & area																					Recommendations	Recommendations
HB053 Land to south or Golf Course and east or Robin Lane, High Bentham 5.089ha		0	-	-	-	+	0		++	0	0	+	++	-	+	-	-	0	+	+	The site could be regarded as being located adjacent to the settlement, but the local highway authority advises that safe access is not possible, because the site is landlocked and does not adjoin a public highway. The site is in FZ1 with no risk of surface water flooding and a risk of groundwater emergence of 25-50%. The site is mostly grade 4 agricultural land and makes no contribution to the recommended conservation area. The detached nature of the site may be a concern, but the site is unsuitable for allocation due to inadequate access.	Unsuitable for allocation

Result: Site does not perform to an adequate standard in the Sustainability Analysis, and the site is not deemed sustainable in order to enter the **Pool of Sites**. The site presents an inadequate road access, which is a determining impediment to selection.

Settlement Name: Bentham

Site Number and Address: LB007 Corner of Cross Lane and Burton Road, Low Bentham 0.56ha

Stage 1: Settlement Level Analysis (Sustainability Appraisal)

	Susta	ainab	ility /	Appra	isal C	bject	ives															
Site reference,	1	2	3	4	5	6	7	8	9	10	11	12	13	14	15	16	17	18	19	20	Summary of Issues and	Mitigation and
name/address & area																					Recommendations	Recommendations
LB007 Corner of Cross Lane and Burton Road, Low Bentham 0.56ha	0	0	-	-	-	+	0	-	++	-	0	-	++	-	+	-	-	0	+		The local highway authority advises that an acceptable access can be provided and the site is in FZ1 with no risk from surface water and 25-50% risk from groundwater. However, the site is within and makes a strong contribution to the recommended conservation area for Low Bentham and is therefore unsuitable for allocation due to heritage impact.	Unsuitable for allocation

Result: Site does not perform to an adequate standard in the Sustainability Analysis, and the site is not deemed sustainable in order to enter the **Pool of Sites**. The site presents a negative heritage impact, which is a determining impediment to selection.

Settlement Name: Bentham

Site Number and Address: LB008 East of Greenhead Farm, Cross Lane, Lower Bentham 0.185ha

Stage 1: Settlement Level Analysis (Sustainability Appraisal)

	Sust	ainab	ility /	Appra	isal C	bject	ives															
Site reference, name/address & area	1	2	3	4	5	6	7	8	9	10	11	12	13	14	15	16	17	18	19	20	Summary of Issues and Recommendations	Mitigation and Recommendations
LB008 East of Greenhead Farm, Cross Lane, Lower Bentham 0.185ha	0	0	-	-	-	+	0		++	-	0	-	++	-	+	-	-	0	+		The site is in FZ1 with no risk from surface water and 25-50% risk from groundwater. However, the local highway authority advises that the site is accessed via an unadopted route with no direct connection/frontage to a public highway and that visibility is poor. The site also adjoins and makes a strong contribution to the recommended conservation area for Low Bentham. Therefore, the site is not suitable for allocation due to inadequate access and heritage impact.	Unsuitable for allocation

Result: Site does not perform to an adequate standard in the Sustainability Analysis, and the site is not deemed sustainable in order to enter the **Pool of Sites**. The site presents an inadequate road access and a negative heritage impact, which are determining impediments to selection.

Settlement Name: Bentham

Site Number and Address: LB009 South of Greenhead Farm, Cross Lane, Low Bentham 0.236ha

Stage 1: Settlement Level Analysis (Sustainability Appraisal)

	Sust	ainab	ility /	Appra	isal O	bject	ives															
Site reference, name/address & area	1	2	3	4	5	6	7	8	9	10	11	12	13	14	15	16	17	18	19	20	Summary of Issues and Recommendations	Mitigation and Recommendations
LB009 South of Greenhead Farm, Cross Lane, Low Bentham 0.236ha	0	0	-	-	-	+	0		++	-	0	+	++	-	+	-	-	0	+	+	The site is in FZ1, with no risk from surface water and 25-50% risk from groundwater and is within the recommended conservation area. Whilst the site contains a pond, ecological data suggests that development would be likely to have a low impact on biodiversity value. The local highway authority advises that safe access is not possible, because the site is landlocked at present and highways are unadopted. Therefore, the site is not suitable for allocation due to inadequate access.	Unsuitable for allocation

Result: Site does not perform to an adequate standard in the Sustainability Analysis, and the site is not deemed sustainable in order to enter the **Pool of Sites**. The site presents an inadequate road access, which is a determining impediment to selection.

Settlement Name: Bentham

Site Number and Address: LB013 Low Bentham Primary School and associated land, Low Bentham 0.759ha

Stage 1: Settlement Level Analysis (Sustainability Appraisal)

	Sust	ainab	ility /	Appra	isal C	Object	ives															
Site reference, name/address & area	1	2	3	4	5	6	/	8	9	10	11	12	13	14	15	16	17	18	19	20	Summary of Issues and Recommendations	Mitigation and Recommendations
LB013 Low Bentham Primary School and associated land, Low Bentham 0.759ha	0	0	++	++	++	+	0		++	+	+	0	++	0	+	++	++	0	+	+	The school has been replaced and is now redundant. The site includes former school playing fields. The local highway authority advises that the site has no direct connection/frontage to a public highway. The site is in FZ1 with no risk from surface water. The risk from groundwater is less than 25% (east) and 25 50% (west). The site is within the recommended conservation area and makes a limited contribution. Whilst loss of playing fields and heritage impact may be a concern, the site is unsuitable for allocation due to inadequate access.	Unsuitable for

Result: Site does not perform to an adequate standard in the Sustainability Analysis, and the site is not deemed sustainable in order to enter the **Pool of Sites**. The site presents an inadequate road access, which is a determining impediment to selection.

Settlement Name: Bentham

Site Number and Address: LB014 East of Hillside Road, Low Bentham 1.1ha

Stage 1: Settlement Level Analysis (Sustainability Appraisal)

	Sust	ainab	ility A	Appra	isal O	bject	ives															
Site reference,	1	2	3	4	5	6	7	8	9	10	11	12	13	14	15	16	17	18	19	20	Summary of Issues and	Mitigation and
LB014 East of Hillside Road, Low Bentham 1.1ha	0	0	-	-	-	+	0	-	++	-	0	-	++	-	+	-	-	0	+	+	Recommendations The site is in FZ1, with no risk from surface water and less than 25% risk from groundwater. The local highway authority advises that the site has no direct connection/frontage to a public highway and that access from Yew Tree Drive is unacceptable. The site adjoins the recommended conservation area with the western part making a limited contribution and the eastern part making a strong contribution. The site is not suitable for	

Result: Site does not perform to an adequate standard in the Sustainability Analysis, and the site is not deemed sustainable in order to enter the **Pool of Sites**. The site presents an inadequate road access and a negative heritage impact, which are determining impediments to selection.

Settlement Name: Bentham

Site Number and Address: LB015 North of Harley Close, Low Bentham 0.547 ha

Stage 1: Settlement Level Analysis (Sustainability Appraisal)

	Sust	ainab	ility A	Appra	isal O	bject	ives															
Site reference,	1	2	3	4	5	6	7	8	9	10	11	12	13	14	15	16	17	18	19	20	Summary of Issues and	Mitigation and
name/address & area																					Recommendations	Recommendations
LB015 North of Harley Close, Low Bentham 0.547 ha	0	0	++	++	++	+	0	+	++	-	0	-	++	-	+	++	++	0	+	+	The site is in FZ1, with no risk from surface water and less than 25% risk from groundwater. The local highway authority advises that access from Harley Close is acceptable. The site adjoins the recommended conservation area, makes a strong contribution and forms a moderately significant view. The site has positive aspects, but heritage impact makes it unsuitable for allocation.	

Result: Site does not perform to an adequate standard in the Sustainability Analysis, and the site is not deemed sustainable in order to enter the **Pool of Sites**. The site presents a negative heritage impact, which is a determining impediment to selection.

Settlement Name: Bentham

Site Number and Address: LB021 Land between Hillside Road and Ellergill, Low Bentham 0.494ha

Stage 1: Settlement Level Analysis (Sustainability Appraisal)

	Sust	ainab	ility A	Appra	isal C	Object	ives															
Site reference, name/address & area	1	2	3	4	5	6	7	8	9	10	11	12	13	14	15	16	17	18	19	20	Summary of Issues and Recommendations	Mitigation and Recommendations
LB021 Land between Hillside Road and Ellergill, Low Bentham 0.494ha.	0	0	+	+	+	+	0		++	-	0	-	++	-	+	+	+	0	+	+	The local highway authority advises that the site has no direct connection/frontage to a public highway (owner proposes connection to Hillside Rd). The site is in FZ1 with no risk from surface water and less than 25% risk from groundwater. The site is within the recommended conservation area, makes a strong contribution and adjoins the grounds of a grade II listed building. The site is unsuitable for allocation due to inadequacey or uncertainty of access and heritage impact.	Unsuitable for allocation

Result: Site does not perform to an adequate standard in the Sustainability Analysis, and the site is not deemed sustainable in order to enter the **Pool of Sites**. The site presents an inadequate or uncertain road access and a negative heritage impact, which are determining impediments to selection.

Settlement Name: Bentham

Site Number and Address: LB025 Low Bentham Primary School and land to the north, Low Bentham 0.208ha

Stage 1: Settlement Level Analysis (Sustainability Appraisal)

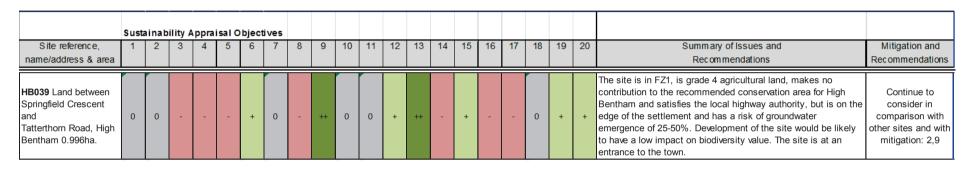
	Sust	ainab	ility A	Appra	isal C	bject	ives															
Site reference,	1	2	3	4	5	6	7	8	9	10	11	12	13	14	15	16	17	18	19	20	Summary of Issues and	Mitigation and
name/address & area																					Recommendations	Recommendations
LB025 Low Bentham Primary School and land to the north, Low Bentham 0.208ha	0	0	++	++	++	+	0		++	+	+	0	++	0	+	++	++	0	+	+	The local highway authority advises that the site has no direct connection/frontage to a public highway. The site is in FZ1, with no risk from surface water and 25-50% risk from groundwater. The site is within the recommended conservation area with oper space to the north making a limited contribution. Any demolition may have negative impact on heritage. Whilst uncertainty about heritage impact may be a concern, the site is unsuitable for allocation due to inadequate access.	n Unsuitable for n allocation

Result: Site does not perform to an adequate standard in the Sustainability Analysis, and the site is not deemed sustainable in order to enter the **Pool of Sites**. The site presents an inadequate road access, which is a determining impediment to selection.

Settlement Name: Bentham

Site Number and Address: HB039 Land between Springfield Crescent and Tatterthorn Road, High Bentham 0.996ha

Stage 1: Settlement Level Analysis (Sustainability Appraisal)



Result: Site performs satisfactorily in the Sustainability Analysis. The site is deemed sustainable in order to enter the **Pool of Sites** (with mitigation measures and recommendations). The site is a candidate for the Preferred Sites list for High Bentham, subject to Stage 2 analysis below, and also a possible comparison of the site's merits with other sustainable sites in High Bentham if a surplus of sites exists.

Stage 2: District Level Analysis

(I) Viability of Affordable Housing Provision

A.	The site is likely to deliver 11 or more dwellings (irrespective of being in a designated rural area or not). Affordable housing on site is obtained.	Yes
B.	The site is in a designated rural area, and is likely to deliver 6 or more dwellings. A financial contribution towards affordable housing is obtained.	
	The site is unlikely to deliver affordable housing (either less than 11 dwellings is likely and the site is not in a designated rural area, or less than six dwellings is likely in a designated rural area).	

(II) Site Proximity to Designated Landscape Features

	A.	Site is likely to have potential to harm the special qualities of the designated landscapes of the YDNP or the AONB, and any harm cannot be mitigated against.	Yes
ľ	В.	The location of the site in the context of the settlement (i.e. north-west, central, south-east, etc.; this gives an indication of relative	East
		proximity to YDNP or AONB, whichever is the nearest).	

(III) Site Proximity to Designated Natural Environment Features

A.	. Site is likely to have potential to harm the special qualities of the designated landscapes of the SPA, SAC or Ramsar, and any harm cannot be mitigated against.	No
В.	The location of the site in the context of the settlement (i.e. north-west, central, south-east, etc.; this gives an indication of relative proximity to a SPA, SAC or Ramsar, whichever is the nearest).	East

(IV) Site Position in relation to Health & Safety Executive (HSE) Zone

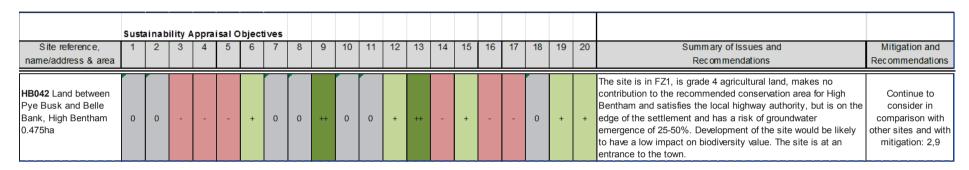
A. The site lies in the outer Health & Safety Executive zone, or not in an HSE zone.	Yes
B. The site lies in the Health & Safety Executive middle zone.	
C. The site lies in the Health & Safety Executive inner zone.	

Result: The site does not pass all four District Level Analyses, failing on part (II) A. The visual impact of development is likely to harm the special qualities (setting) of the AONB, as evidenced by the Landscape and Visual Impact Assessment for the Craven District Council Local Plan 2012-2032 (October 2017 draft).

Settlement Name: Bentham

Site Number and Address: HB042 Land between Pye Busk and Belle Bank, High Bentham 0.475ha

Stage 1: Settlement Level Analysis (Sustainability Appraisal)



Result: Site performs satisfactorily in the Sustainability Analysis. The site is deemed sustainable in order to enter the **Pool of Sites** (with mitigation measures and recommendations). The site is a candidate for the Preferred Sites list for High Bentham, subject to Stage 2 analysis below, and also a possible comparison of the site's merits with other sustainable sites in High Bentham if a surplus of sites exists.

Stage 2: District Level Analysis

(I) Viability of Affordable Housing Provision

A	. The site is likely to deliver 11 or more dwellings (irrespective of being in a designated rural area or not). Affordable housing on site is	Yes
	obtained.	
В	. The site is in a designated rural area, and is likely to deliver 6 or more dwellings. A financial contribution towards affordable housing is obtained.	
С	The site is unlikely to deliver affordable housing (either less than 11 dwellings is likely and the site is not in a designated rural area, or less than six dwellings is likely in a designated rural area).	

(II) Site Proximity to Designated Landscape Features

	Site is likely to have potential to harm the special qualities of the designated landscapes of the YDNP or the AONB, and any harm cannot be mitigated against.	Yes
	The location of the site in the context of the settlement (i.e. north-west, central, south-east, etc.; this gives an indication of relative proximity to YDNP or AONB, whichever is the nearest).	East

(III) Site Proximity to Designated Natural Environment Features

А	. Site is likely to have potential to harm the special qualities of the designated landscapes of the SPA, SAC or Ramsar, and any harm cannot be mitigated against.	No
В	. The location of the site in the context of the settlement (i.e. north-west, central, south-east, etc.; this gives an indication of relative	East
	proximity to a SPA, SAC or Ramsar, whichever is the nearest).	

(IV) Site Position in relation to Health & Safety Executive (HSE) Zone

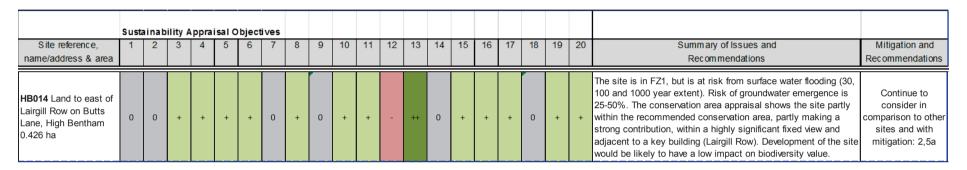
A. The site lies in the outer Health & Safety Executive zone, or not in an HSE zone.	Yes
B. The site lies in the Health & Safety Executive middle zone.	
C. The site lies in the Health & Safety Executive inner zone.	

Result: The site does not pass all four District Level Analyses, failing on part (II) A. The visual impact of development is likely to harm the special qualities (setting) of the AONB, as evidenced by the Landscape and Visual Impact Assessment for the Craven District Council Local Plan 2012-2032 (October 2017 draft).

Settlement Name: Bentham

Site Number and Address: HB014 Land to east of Lairgill Row on Butts Lane, High Bentham 0.426 ha

Stage 1: Settlement Level Analysis (Sustainability Appraisal)



Result: Site performs satisfactorily in the Sustainability Analysis. The site is deemed sustainable in order to enter the **Pool of Sites** (with mitigation measures and recommendations). The site is a candidate for the Preferred Sites list for High Bentham, subject to Stage 2 analysis below, and also a possible comparison of the site's merits with other sustainable sites in High Bentham if a surplus of sites exists.

Stage 2: District Level Analysis

(I) Viability of Affordable Housing Provision

,	. The site is likely to deliver 11 or more dwellings (irrespective of being in a designated rural area or not). Affordable housing on site is obtained.	
	. The site is in a designated rural area, and is likely to deliver 6 or more dwellings. A financial contribution towards affordable housing is obtained.	Yes
	. The site is unlikely to deliver affordable housing (either less than 11 dwellings is likely and the site is not in a designated rural area, or less than six dwellings is likely in a designated rural area).	

(II) Site Proximity to Designated Landscape Features

A.	Site is likely to have potential to harm the special qualities of the designated landscapes of the YDNP or the AONB, and any harm cannot be mitigated against.	No
В.	The location of the site in the context of the settlement (i.e. north-west, central, south-east, etc.; this gives an indication of relative	Central
	proximity to YDNP or AONB, whichever is the nearest).	

(III) Site Proximity to Designated Natural Environment Features

A.	. Site is likely to have potential to harm the special qualities of the designated landscapes of the SPA, SAC or Ramsar, and any harm cannot be mitigated against.	No
В.	The location of the site in the context of the settlement (i.e. north-west, central, south-east, etc.; this gives an indication of relative proximity to a SPA, SAC or Ramsar, whichever is the nearest).	Central

(IV) Site Position in relation to Health & Safety Executive (HSE) Zone

A. The site lies in the outer Health & Safety Executive zone, or not in an HSE zone.	Yes
B. The site lies in the Health & Safety Executive middle zone.	
C. The site lies in the Health & Safety Executive inner zone.	

Result: The site passes all four District Level Analyses. After a comparison with other Pool of Site options in High Bentham, the site is not considered suitable as one of the **Preferred Sites** in this settlement. [If a Preferred Site after comparison, explain in the narrative below, and if not a Preferred Site after comparison, explain comparative reasons here in the context of the settlement's chosen Preferred Sites]

Narrative of Site Analysis

HB014 returns mostly positive and neutral results in the analysis, but the result for conservation of the historic environment is a negative, due to the site's various contributions to the recommended conservation area for High Bentham. In addition, there are concerns regarding surface water flood risk, much of the site is in use as a public car park and the site is bisected by Butts Lane. These constraints on development not only restrict the likely yield of dwellings from the site, but, more importantly, bring into question the site's basic suitability, availability and, therefore, deliverability as a local plan housing site. On current evidence and for those reasons, HB014 is currently not a preferable site for allocation in High Bentham.

Net Developable Area: 0 hectares (none of the available SHLAA site).

Number of Dwellings Generated: 0 dwellings (0 hectares x 32 dwellings per hectare).

Development Principles:

Not applicable

Settlement Name: Bentham

Site Number and Address: LB018 Land between Low Bentham Road and railway line, Low Bentham 2.311 ha

Stage 1: Settlement Level Analysis (Sustainability Appraisal)

	Sust	ainab	oility	Appra	isal (Object	ives															
Site reference, name/address & area	1	2	3	4	5	6	7	8	9	10	11	12	13	14	15	16	17	18	19	20	Summary of Issues and Recommendations	Mitigation and Recommendations
LB018 Land between Low Bentham Road and railway line, Low Bentham 2.311 ha	0	0	-	-	-	+	0	-	+	-	0	+	++		+	-	-	0	+	+	The local highway authority advises that an acceptable access can be formed on the B6480. The site is in FZ1, but parts are at risk from surface water flooding. The risk from groundwater emergence is less than 25%. The site makes no contribution to the recommended conservation area, but there is some archaeological interest. It is a sizeable area of grade 3 agricultural land, at the edge of/entrance to the settlement, within views from the road and railway. Development of the site would be likely to have a low impact on biodiversity value.	Continue to

Result: Site performs satisfactorily in the Sustainability Analysis. The site is deemed sustainable in order to enter the **Pool of Sites** (with mitigation measures and recommendations). The site is a candidate for the Preferred Sites list for Low Bentham, subject to Stage 2 analysis below, and also a possible comparison of the site's merits with other sustainable sites in Low Bentham if a surplus of sites exists.

Stage 2: District Level Analysis

(I) Viability of Affordable Housing Provision

A.	The site is likely to deliver 11 or more dwellings (irrespective of being in a designated rural area or not). Affordable housing on site is obtained.	Yes
В.	The site is in a designated rural area, and is likely to deliver 6 or more dwellings. A financial contribution towards affordable housing is obtained.	
C.	The site is unlikely to deliver affordable housing (either less than 11 dwellings is likely and the site is not in a designated rural area, or	

	less than six dwellings is likely in a designated rural area).	
(1) Site Proximity to Designated Landscape Features	_
A.	Site is likely to have potential to harm the special qualities of the designated landscapes of the YDNP or the AONB, and any harm cannot be mitigated against.	No
В.	The location of the site in the context of the settlement (i.e. north-west, central, south-east, etc.; this gives an indication of relative proximity to YDNP or AONB, whichever is the nearest).	South-east

(III) Site Proximity to Designated Natural Environment Features

A.	Site is likely to have potential to harm the special qualities of the designated landscapes of the SPA, SAC or Ramsar, and any harm cannot be mitigated against.	No
В.	The location of the site in the context of the settlement (i.e. north-west, central, south-east, etc.; this gives an indication of relative	South-east
	proximity to a SPA, SAC or Ramsar, whichever is the nearest).	

(IV) Site Position in relation to Health & Safety Executive (HSE) Zone

A. The site lies in the outer Health & Safety Executive zone, or not in an HSE zone.	Yes
B. The site lies in the Health & Safety Executive middle zone.	
C. The site lies in the Health & Safety Executive inner zone.	

Result: The site passes all four District Level Analyses. After a comparison with other Pool of Site options in Low Bentham, the site is not considered suitable as a **Preferred Site** in this settlement. [If a Preferred Site after comparison, explain in the narrative below, and if not a Preferred Site after comparison, explain comparative reasons here in the context of the settlement's chosen Preferred Sites]

Narrative of Site Analysis

LB018 returns a mixture of positive, negative and neutral results in the analysis. Advantages of the site include safe road access and nil impact on the recommended conservation area for Low Bentham. However, the site is relatively large and is in a fairly prominent location on the edge of the settlement, where development may have a greater impact on the wider landscape and where services and facilities are more distant. Land within the site is also of greater agricultural value (grade 3), of some archaeological interest and partly subject to surface water flood risk. These drawbacks would necessitate mitigation measures, specifically against the risks of surface water flooding, landscape impact and heritage impact. Compared to LB012, the site returns poorer results in the analysis and requires more mitigation. Furthermore, LB012 is capable of generating an appropriate number of dwellings for the village (18), which renders LB018 surplus to current requirements. As a result, LB018 is not a preferred site.

Net Developable Area: 2.311 hectares (all of available SHLAA site).

Number of Dwellings Generated: 73 dwellings (2.311 hectares x 32 dwellings per hectare).

Development Principles: Not applicable

Settlement Name: Bentham

Site Number and Address: HB011 Primary school, east of Robin Lane, west of Lowcroft, Higher Bentham 0.962ha

Stage 1: Settlement Level Analysis (Sustainability Appraisal)



Result: Site performs satisfactorily in the Sustainability Analysis. The site is deemed sustainable in order to enter the **Pool of Sites** (with mitigation measures and recommendations). The site is a candidate for the Preferred Sites list for High Bentham, subject to Stage 2 analysis below, and also a possible comparison of the site's merits with other sustainable sites in High Bentham if a surplus of sites exists.

Stage 2: District Level Analysis

(I) Viability of Affordable Housing Provision

A.	The site is likely to deliver 11 or more dwellings (irrespective of being in a designated rural area or not). Affordable housing on site is obtained.	Yes
B.	The site is in a designated rural area, and is likely to deliver 6 or more dwellings. A financial contribution towards affordable housing is obtained.	
	The site is unlikely to deliver affordable housing (either less than 11 dwellings is likely and the site is not in a designated rural area, or less than six dwellings is likely in a designated rural area).	

(II) Site Proximity to Designated Landscape Features

A.	Site is likely to have potential to harm the special qualities of the designated landscapes of the YDNP or the AONB, and any harm cannot be mitigated against.	No
В.	The location of the site in the context of the settlement (i.e. north-west, central, south-east, etc.; this gives an indication of relative	Central
	proximity to YDNP or AONB, whichever is the nearest).	

(III) Site Proximity to Designated Natural Environment Features

A.	. Site is likely to have potential to harm the special qualities of the designated landscapes of the SPA, SAC or Ramsar, and any harm cannot be mitigated against.	No
В.	. The location of the site in the context of the settlement (i.e. north-west, central, south-east, etc.; this gives an indication of relative proximity to a SPA, SAC or Ramsar, whichever is the nearest).	Central

(IV) Site Position in relation to Health & Safety Executive (HSE) Zone

A. The site lies in the outer Health & Safety Executive zone, or not in an HSE zone.	Yes
B. The site lies in the Health & Safety Executive middle zone.	
C. The site lies in the Health & Safety Executive inner zone.	

Result: The site passes all four District Level Analyses. After a comparison with other Pool of Site options in High Bentham, the site is considered suitable as one of the **Preferred Sites** in this settlement. [If a Preferred Site after comparison, explain in the narrative below, and if not a Preferred Site after comparison, explain comparative reasons here in the context of the settlement's chosen Preferred Sites]

Narrative of Site Analysis

HB011 is the top-ranking site in High Bentham, which returns mostly positive, some neutral and no negative results in the analysis. Its central location offers easier access to town centre services and facilities, reduced need to travel and minimal impact on the wider landscape. Safe road access can be provided and flood risk is low. The site presents an opportunity for regeneration of a redundant site, re-use of brownfield land and avoidance of grade 3 agricultural land. Positive conservation and good design will need to be employed in the formulation of detailed proposals to ensure that the effect on undesignated heritage assets (primarily the recommended conservation area) is at least neutral. North Yorkshire County Council owns the site and is pursuing a development of 70 extra care homes for older people in partnership with an extra care provider.

Net Developable Area: 0.962 hectares (all of available SHLAA site).

Number of Dwellings Generated: 70 dwellings approximately.

Development Principles:

- The site will provide approximately 70 units of extra care or other specialist housing for older people or people with disabilities to meet identified local needs;
- Development will conserve heritage assets, including those revealed in the Assessment of High Bentham for Conservation Area designation (August 2016);
- The design of proposals will take account of impacts on the Forest of Bowland AONB;
- Access to the site may be gained from Robin Lane and Low Croft;
- Development proposals for this site must accord with local plan policies H2 and INF6 (which set out requirements for contributions towards affordable housing and sport, open space and recreation facilities) and all other relevant local plan policies.

Settlement Name: Bentham

Site Number and Address: HB023 (part) North of Low Bentham Road, High Bentham 1.659ha

Stage 1: Settlement Level Analysis (Sustainability Appraisal)

	Sust	ainab	ility A	Appra	isal C	bject	ives															
Site reference, name/address & area	1	2	3	4	5	6	7	8	9	10	11	12	13	14	15	16	17	18	19	20	Summary of Issues and Recommendations	Mitigation and Recommendations
HB023 (part) North of Low Bentham Road, High Bentham 1.659ha	0	0	-	-	-	+	0	0	+	-	0	+	++	1	+	-	-	0	+	+	The site is in FZ1, but the southwest comer is at risk from surface water flooding (30, 100 and 1000 year extent). The site satisfies the local highway authority and makes no contribution to the recommended conservation area for High Bentham, but is on the edge of the settlement and is grade 3 agricultural land. Development of the site would be likely to have a low impact on biodiversity value.	Continue to consider in

Result: Site performs satisfactorily in the Sustainability Analysis. The site is deemed sustainable in order to enter the **Pool of Sites** (with mitigation measures and recommendations). The site is a candidate for the Preferred Sites list for High Bentham, subject to Stage 2 analysis below, and also a possible comparison of the site's merits with other sustainable sites in High Bentham if a surplus of sites exists.

Stage 2: District Level Analysis

(I) Viability of Affordable Housing Provision

	A.	The site is likely to deliver 11 or more dwellings (irrespective of being in a designated rural area or not). Affordable housing on site is	Yes
		obtained.	
Ī	В.	The site is in a designated rural area, and is likely to deliver 6 or more dwellings. A financial contribution towards affordable housing is	
		obtained.	

- C. The site is unlikely to deliver affordable housing (either less than 11 dwellings is likely and the site is not in a designated rural area, or less than six dwellings is likely in a designated rural area).
- (II) Site Proximity to Designated Landscape Features

A. Site is likely to have potential to harm the special qualities of the designated landscap cannot be mitigated against.	of the YDNP or the AONB, and any harm N	No
B. The location of the site in the context of the settlement (i.e. north-west, central, south-ear proximity to YDNP or AONB, whichever is the nearest).	, etc.; this gives an indication of relative W	est/

(III) Site Proximity to Designated Natural Environment Features

A.	Site is likely to have potential to harm the special qualities of the designated landscapes of the SPA, SAC or Ramsar, and any harm cannot be mitigated against.	No
В.	The location of the site in the context of the settlement (i.e. north-west, central, south-east, etc.; this gives an indication of relative	West
	proximity to a SPA, SAC or Ramsar, whichever is the nearest).	

(IV) Site Position in relation to Health & Safety Executive (HSE) Zone

A. The site lies in the out	er Health & Safety Executive zone, or not in an HSE zone.	Yes
B. The site lies in the Hea	lth & Safety Executive middle zone.	
C. The site lies in the Hea	ılth & Safety Executive inner zone.	

Result: The site passes all four District Level Analyses. After a comparison with other Pool of Site options in High Bentham, the site is considered suitable as one of the **Preferred Sites** in this settlement. [If a Preferred Site after comparison, explain in the narrative below, and if not a Preferred Site after comparison, explain comparative reasons here in the context of the settlement's chosen Preferred Sites]

Narrative of Site Analysis

Based on a revised boundary and developable area of 1.659ha, site HB023 returns a mixture of positive, negative and neutral results in the analysis. Advantages of the site include safe road access, nil impact on heritage assets and low impact on biodiversity. Flood risk is low with surface water risk limited to the southwest corner of the site. However, the site is located on the edge of the settlement, where development may have a greater impact on the wider landscape and where town centre services and facilities are more distant (although it should be noted that the site is close to the town's new primary school). Land within the site is also of greater agricultural value (grade 3). Omission of the eastern part of the original site has avoided all areas of heritage value and some areas of surface water flood risk – remaining risk can be mitigated through design, layout, landscaping and SuDS.

Net Developable Area: 1.659 hectares (53% of available SHLAA site).

Number of Dwellings Generated: 53 dwellings (1.659 hectares x 32 dwellings per hectare).

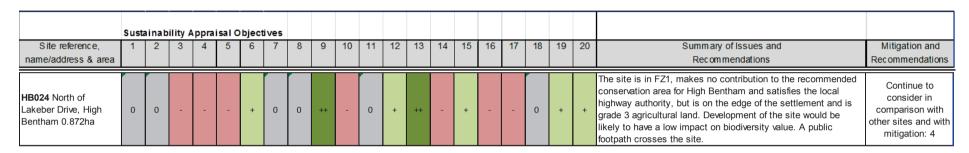
Development Principles:

- A Flood Risk Assessment is required, as a surface water hazard has been identified within part of the site area. Surface water flood risk will be addressed in the design, layout and landscaping of the development and the development will incorporate Sustainable Urban Drainage Systems (SUDS), unless this is not possible or feasible;
- The site's prominent location will be addressed in the design, layout and landscaping of the development to ensure that the character and appearance of the local area is not adversely affected and will include measures to minimise impacts on air quality, noise and light pollution;
- The design of proposals will take account of impacts on the Forest of Bowland AONB;
- Access to the site will be gained from Low Bentham Road (B6480);
- Development proposals for this site must accord with local plan policies H2, INF3 and INF6 (which set out requirements for contributions towards affordable housing, education provision and sport, open space and recreation facilities) and all other relevant local plan policies.

Settlement Name: Bentham

Site Number and Address: HB024 North of Lakeber Drive, High Bentham 0.872ha

Stage 1: Settlement Level Analysis (Sustainability Appraisal)



Result: Site performs satisfactorily in the Sustainability Analysis. The site is deemed sustainable in order to enter the **Pool of Sites** (with mitigation measures and recommendations). The site is a candidate for the Preferred Sites list for High Bentham, subject to Stage 2 analysis below, and also a possible comparison of the site's merits with other sustainable sites in High Bentham if a surplus of sites exists.

Stage 2: District Level Analysis

(I) Viability of Affordable Housing Provision

А	. The site is likely to deliver 11 or more dwellings (irrespective of being in a designated rural area or not). Affordable housing on site is obtained.	Yes
В	. The site is in a designated rural area, and is likely to deliver 6 or more dwellings. A financial contribution towards affordable housing is obtained.	
С	. The site is unlikely to deliver affordable housing (either less than 11 dwellings is likely and the site is not in a designated rural area, or less than six dwellings is likely in a designated rural area).	

(II) Site Proximity to Designated Landscape Features

	A. Site is likely to have potential to harm the special qualities of the designated landscapes of the YDNP or the AONB, and any cannot be mitigated against.	harm No
-		
	B. The location of the site in the context of the settlement (i.e. north-west, central, south-east, etc.; this gives an indication of relative	e North
	proximity to YDNP or AONB, whichever is the nearest).	

(III) Site Proximity to Designated Natural Environment Features

A.	Site is likely to have potential to harm the special qualities of the designated landscapes of the SPA, SAC or Ramsar, and any harm cannot be mitigated against.	No
В.	The location of the site in the context of the settlement (i.e. north-west, central, south-east, etc.; this gives an indication of relative	North
	proximity to a SPA, SAC or Ramsar, whichever is the nearest).	

(IV) Site Position in relation to Health & Safety Executive (HSE) Zone

A. The site lies in the outer Health & Safety Executive zone, or not in an HSE zone.	Yes
B. The site lies in the Health & Safety Executive middle zone.	
C. The site lies in the Health & Safety Executive inner zone.	

Result: The site passes all four District Level Analyses. After a comparison with other Pool of Site options in High Bentham, the site is considered suitable as one of the **Preferred Sites** in this settlement. [If a Preferred Site after comparison, explain in the narrative below, and if not a Preferred Site after comparison, explain comparative reasons here in the context of the settlement's chosen Preferred Sites]

Narrative of Site Analysis

HB024 returns a mixture of positive, negative and neutral results in the analysis. Advantages of the site include low flood risk, safe road access and nil impact on heritage assets. However, the site is located on the edge of the settlement, where development may have a greater impact on the wider landscape and where town centre services and facilities are more distant. Land within the site is also of greater agricultural value (grade 3). A public footpath crosses the site. This could form a framework for the design of on-site public open space, which would provide enhanced green infrastructure, a connection to open countryside to the north and associated well-being benefits. This site and adjoining preferred sites HB052 and HB044 provide an opportunity to secure additional benefits by linking on-site green infrastructure.

Net Developable Area: 0.872 hectares (all of available SHLAA site).

Number of Dwellings Generated: 27 dwellings (0.872 hectares x 32 dwellings per hectare).

- Development of the site will provide a means for emergency vehicles to access the adjoining allocated site, HB052, from Lakeber Drive;
- The public right of way (PROW) through the site will be protected and will not form part of the vehicular access. Measures will be taken to provide a separate route for pedestrians. The PROW will form a framework for the design of on-site public open space to provide enhanced green infrastructure, a connection to open countryside to the north and associated well-being benefits. Development of this site and adjoining allocated sites HB052 and HB044 will take the opportunity to secure additional benefits by creating green infrastructure linkages across all three sites;
- The site is in a prominent location. Development proposals will be carefully and sensitively designed to minimise visual impact on the character and appearance of the area, and include measures to minimise impacts on air quality, noise and light pollution;
- The design of proposals will take account of impacts on the Forest of Bowland AONB;
- Development proposals for this site must accord with local plan policies H2, INF3 and INF6 (which set out requirements for contributions towards affordable housing, education provision and sport, open space and recreation facilities) and all other relevant local plan policies.

Settlement Name: Bentham

Site Number and Address: HB025 Rear of 38-54 Robin Lane and east of Butts Lane, High Bentham 2.807ha

Stage 1: Settlement Level Analysis (Sustainability Appraisal)



Result: Site performs satisfactorily in the Sustainability Analysis. The site is deemed sustainable in order to enter the **Pool of Sites** (with mitigation measures and recommendations). The site is a candidate for the Preferred Sites list for High Bentham, subject to Stage 2 analysis below, and also a possible comparison of the site's merits with other sustainable sites in High Bentham if a surplus of sites exists.

Stage 2: District Level Analysis

A.	The site is likely to deliver 11 or more dwellings (irrespective of being in a designated rural area or not). Affordable housing on site is	Yes
	obtained.	
B.	The site is in a designated rural area, and is likely to deliver 6 or more dwellings. A financial contribution towards affordable housing is obtained.	
C.	The site is unlikely to deliver affordable housing (either less than 11 dwellings is likely and the site is not in a designated rural area, or less than six dwellings is likely in a designated rural area).	

(II) Site Proximity to Designated Landscape Features

A.	Site is likely to have potential to harm the special qualities of the designated landscapes of the YDNP or the AONB, and any harm cannot be mitigated against.	No
В.	The location of the site in the context of the settlement (i.e. north-west, central, south-east, etc.; this gives an indication of relative proximity to YDNP or AONB, whichever is the nearest).	North-east

(III) Site Proximity to Designated Natural Environment Features

A.	Site is likely to have potential to harm the special qualities of the designated landscapes of the SPA, SAC or Ramsar, and any harm cannot be mitigated against.	No
В.	The location of the site in the context of the settlement (i.e. north-west, central, south-east, etc.; this gives an indication of relative	North-east
	proximity to a SPA, SAC or Ramsar, whichever is the nearest).	

(IV) Site Position in relation to Health & Safety Executive (HSE) Zone

A. The site lies in the outer Health & Safety Executive zone, or not in an HSE zone.	Yes
B. The site lies in the Health & Safety Executive middle zone.	
C. The site lies in the Health & Safety Executive inner zone.	

Result: The site passes all four District Level Analyses. After a comparison with other Pool of Site options in High Bentham, the site is considered suitable as one of the **Preferred Sites** in this settlement. [If a Preferred Site after comparison, explain in the narrative below, and if not a Preferred Site after comparison, explain comparative reasons here in the context of the settlement's chosen Preferred Sites]

Narrative of Site Analysis

HB025 returns a mixture of positive, negative and neutral results in the analysis. Advantages of the site include nil impact on heritage assets. Flood risk is low on the southern part of the site, with limited surface water risk along the eastern site boundary. The northern part is subject to more extensive surface water flood risk. The risk of groundwater emergence is medium throughout. Safe road access cannot be provided from Robin Lane, but can be provided from Butts Lane into the southern part of the site. The site is located on the edge of the settlement, in a fairly prominent position, where development may have a greater impact on the wider landscape and where town centre services and facilities are more distant. Land within the site is also of greater agricultural value (grade 3). Omission of the northern part of the site from any allocation would provide significant mitigation against these drawbacks and further mitigation should be possible on the southern part of the site through good design, layout, landscaping and SuDS.

Net Developable Area: 1.015 hectares (36% of available SHLAA site).

Number of Dwellings Generated: 32 dwellings (1.015 hectares x 32 dwellings per hectare).

- A Flood Risk Assessment is required, as a surface water hazard has been identified within part of the site area. Proposals for development on this site will incorporate Sustainable Urban Drainage Systems (SUDS), unless this is not possible or feasible;
- The site's prominent location will be addressed in the design, layout and landscaping of the development to ensure that the character and appearance of the local area is not adversely affected and will include measures to minimise impacts on air quality, noise and light pollution;
- The design of proposals will take account of impacts on the Forest of Bowland AONB;
- Access to the site will be gained from Butts Lane;
- Development proposals for this site must accord with local plan policies H2, INF3 and INF6 (which set out requirements for contributions towards affordable housing, education provision and sport, open space and recreation facilities) and all other relevant local plan policies.

Settlement Name: Bentham

Site Number and Address: HB026 North of Springfield Crescent and east of Butts Lane, High Bentham 2.577ha

Stage 1: Settlement Level Analysis (Sustainability Appraisal)



Result: Site performs satisfactorily in the Sustainability Analysis. The site is deemed sustainable in order to enter the **Pool of Sites** (with mitigation measures and recommendations). The site is a candidate for the Preferred Sites list for High Bentham, subject to Stage 2 analysis below, and also a possible comparison of the site's merits with other sustainable sites in High Bentham if a surplus of sites exists.

Stage 2: District Level Analysis

1	A. The site is likely to deliver 11 or more dwellings (irrespective of being in a designated rural area or not). Affordable housing on site is	Yes
	obtained.	
E	3. The site is in a designated rural area, and is likely to deliver 6 or more dwellings. A financial contribution towards affordable housing is	
	obtained.	
(The site is unlikely to deliver affordable housing (either less than 11 dwellings is likely and the site is not in a designated rural area, or	
	less than six dwellings is likely in a designated rural area).	

(II) Site Proximity to Designated Landscape Features

A.	Site is likely to have potential to harm the special qualities of the designated landscapes of the YDNP or the AONB, and any harm cannot be mitigated against.	No
В.	The location of the site in the context of the settlement (i.e. north-west, central, south-east, etc.; this gives an indication of relative proximity to YDNP or AONB, whichever is the nearest).	North-east

(III) Site Proximity to Designated Natural Environment Features

A.	. Site is likely to have potential to harm the special qualities of the designated landscapes of the SPA, SAC or Ramsar, and any harm cannot be mitigated against.	No
В.	The location of the site in the context of the settlement (i.e. north-west, central, south-east, etc.; this gives an indication of relative proximity to a SPA, SAC or Ramsar, whichever is the nearest).	North-east

(IV) Site Position in relation to Health & Safety Executive (HSE) Zone

A. The site lies in the outer Health & Safety Executive zone, or not in an HSE zone.	Yes
B. The site lies in the Health & Safety Executive middle zone.	
C. The site lies in the Health & Safety Executive inner zone.	

Result: The site passes all four District Level Analyses. After a comparison with other Pool of Site options in High Bentham, the site is considered suitable as one of the **Preferred Sites** in this settlement. [If a Preferred Site after comparison, explain in the narrative below, and if not a Preferred Site after comparison, explain comparative reasons here in the context of the settlement's chosen Preferred Sites]

Narrative of Site Analysis

HB026 returns a mixture of positive, negative and neutral results in the analysis. Advantages of the site include low flood risk, safe road access, nil impact on heritage assets and lower agricultural value (about half the site is grade 4). However, the site is located on the edge of the settlement, in a fairly prominent location, where development may have a greater impact on the wider landscape and where town centre services and facilities are more distant. The site is also subject to a medium risk of groundwater emergence and is close to an area of surface water flood risk. Some mitigation of these drawbacks should be possible through good design, layout, landscaping and SuDS.

Net Developable Area: 2.577 hectares (all of available SHLAA site).

Number of Dwellings Generated: 82 dwellings (2.577 hectares x 32 dwellings per hectare).

- A Flood Risk Assessment may be required as a surface water hazard adjoins part of the site. Proposals for development on this site will incorporate Sustainable Urban Drainage Systems (SUDS), unless this is not possible or feasible;
- The site's prominent location will be addressed in the design, layout and landscaping of the development to ensure that the character and appearance of the local area is not adversely affected and will include measures to minimise impacts on air quality, noise and light pollution;
- The design of proposals will take account of impacts on the Forest of Bowland AONB;
- Access to the site will be gained from Springfield Crescent;
- Development proposals for this site must accord with local plan policies H2, INF3 and INF6 (which set out requirements for contributions towards affordable housing, education provision and sport, open space and recreation facilities) and all other relevant local plan policies.

Settlement Name: Bentham

Site Number and Address: HB036 Land to the East of Robin Lane, High Bentham 0.502 ha

Stage 1: Settlement Level Analysis (Sustainability Appraisal)



Result: Site performs satisfactorily in the Sustainability Analysis. The site is deemed sustainable in order to enter the **Pool of Sites** (with mitigation measures and recommendations). The site is a candidate for the Preferred Sites list for High Bentham, subject to Stage 2 analysis below, and also a possible comparison of the site's merits with other sustainable sites in High Bentham if a surplus of sites exists.

Stage 2: District Level Analysis

A	The site is likely to deliver 11 or more dwellings (irrespective of being in a designated rural area or not). Affordable housing on site is obtained.	Yes
В.	The site is in a designated rural area, and is likely to deliver 6 or more dwellings. A financial contribution towards affordable housing is	
	obtained.	
C.	The site is unlikely to deliver affordable housing (either less than 11 dwellings is likely and the site is not in a designated rural area, or	
	less than six dwellings is likely in a designated rural area).	

(II) Site Proximity to Designated Landscape Features

		te is likely to have potential to harm the special qualities of the designated landscapes of the YDNP or the AONB, and any harm nnot be mitigated against.	No
-		ne location of the site in the context of the settlement (i.e. north-west, central, south-east, etc.; this gives an indication of relative	North
	pr	oximity to YDNP or AONB, whichever is the nearest).	

(III) Site Proximity to Designated Natural Environment Features

	A.	Site is likely to have potential to harm the special qualities of the designated landscapes of the SPA, SAC or Ramsar, and any harm cannot be mitigated against.	No
ſ	В.	The location of the site in the context of the settlement (i.e. north-west, central, south-east, etc.; this gives an indication of relative	North
		proximity to a SPA, SAC or Ramsar, whichever is the nearest).	

(IV) Site Position in relation to Health & Safety Executive (HSE) Zone

A. The site lies in the outer Health & Safety Executive zone, or not in an HSE zone.	Yes
B. The site lies in the Health & Safety Executive middle zone.	
C. The site lies in the Health & Safety Executive inner zone.	

Result: The site passes all four District Level Analyses. After a comparison with other Pool of Site options in High Bentham, the site is considered suitable as one of the **Preferred Sites** in this settlement. [If a Preferred Site after comparison, explain in the narrative below, and if not a Preferred Site after comparison, explain comparative reasons here in the context of the settlement's chosen Preferred Sites]

Narrative of Site Analysis

HB036 returns a mixture of positive, negative and neutral results in the analysis. Advantages of the site include low flood risk, safe road access and nil impact on heritage assets. However, the site is located on the edge of the settlement, where development may have a greater impact on the town's northern entrance and wider landscape and where town centre services and facilities are more distant. Land within the site is also of greater agricultural value (grade 3) and is subject to a medium risk of groundwater emergence. Some mitigation of these drawbacks should be possible through good design, layout, landscaping and SuDS.

Net Developable Area: 0.502 hectares (all of available SHLAA site).

Number of Dwellings Generated: 16 dwellings (0.502 hectares x 32 dwellings per hectare).

- A Flood Risk Assessment may be required as there is some risk of groundwater emergence within the site. Proposals for development on this site will incorporate Sustainable Urban Drainage Systems (SUDS), unless this is not possible or feasible;
- The site's prominent location at the town's northern entrance will be addressed in the design, layout and landscaping of the development to ensure that the character and appearance of the local area is not adversely affected and will include measures to minimise impacts on air quality, noise and light pollution;
- The design of proposals will take account of impacts on the Forest of Bowland AONB;
- Access to the site will be gained from Robin Lane, at the south end of the site;
- Development proposals for this site must accord with local plan policies H2, INF3 and INF6 (which set out requirements for contributions towards affordable housing, education provision and sport, open space and recreation facilities) and all other relevant local plan policies.

Settlement Name: Bentham

Site Number and Address: HB038 Land south of Low Bentham Road, High Bentham. 0.891 ha

Stage 1: Settlement Level Analysis (Sustainability Appraisal)

	Sust	ainab	oility .	Appra	isal C	bject	ives															
Site reference, name/address & area	1	2	3	4	5	6	7	8	9	10	11	12	13	14	15	16	17	18	19	20	Summary of Issues and Recommendations	Mitigation and Recommendations
HB038 Land south of Low Bentham Road, High Bentham. 0.891 ha.	0	0	-	-	-	+	+	-	++	-	0	+	++	-	+	-	-	0	+	+	The site is in FZ1, makes no contribution to the recommended conservation area for High Bentham and satisfies the local highway authority, but is on the edge of the settlement and is grade 3 agricultural land. Development of the site would be likely to have a low impact on biodiversity value. The education authority, North Yorkshire County Council, has identified part of the site (0.3ha) for development of a primary school extension.	Continue to consider in comparison with other sites

Result: Site performs satisfactorily in the Sustainability Analysis. The site is deemed sustainable in order to enter the **Pool of Sites** (with mitigation measures and recommendations). The site is a candidate for the Preferred Sites list for High Bentham, subject to Stage 2 analysis below, and also a possible comparison of the site's merits with other sustainable sites in High Bentham if a surplus of sites exists.

Stage 2: District Level Analysis

A. The site is likely to deliver 11 or more dwellings (irrespective of being in a designated rural area or not). Affordable housing on site is	Yes
obtained.	
B. The site is in a designated rural area, and is likely to deliver 6 or more dwellings. A financial contribution towards affordable housing is	

	obtained.	
C.	The site is unlikely to deliver affordable housing (either less than 11 dwellings is likely and the site is not in a designated rural area, or less than six dwellings is likely in a designated rural area).	
(11)	Site Proximity to Designated Landscape Features	
Α.	Site is likely to have potential to harm the special qualities of the designated landscapes of the YDNP or the AONB, and any harm cannot be mitigated against.	No
В.	The location of the site in the context of the settlement (i.e. north-west, central, south-east, etc.; this gives an indication of relative	Wes
(111)	proximity to YDNP or AONB, whichever is the nearest). Site Proximity to Designated Natural Environment Features	
	proximity to YDNP or AONB, whichever is the nearest).	No
Α.	proximity to YDNP or AONB, whichever is the nearest). Site Proximity to Designated Natural Environment Features Site is likely to have potential to harm the special qualities of the designated landscapes of the SPA, SAC or Ramsar, and any harm	
A. B.	Site Proximity to Designated Natural Environment Features Site is likely to have potential to harm the special qualities of the designated landscapes of the SPA, SAC or Ramsar, and any harm cannot be mitigated against. The location of the site in the context of the settlement (i.e. north-west, central, south-east, etc.; this gives an indication of relative	
A. B. (IV)	Site Proximity to Designated Natural Environment Features Site is likely to have potential to harm the special qualities of the designated landscapes of the SPA, SAC or Ramsar, and any harm cannot be mitigated against. The location of the site in the context of the settlement (i.e. north-west, central, south-east, etc.; this gives an indication of relative proximity to a SPA, SAC or Ramsar, whichever is the nearest).	No Wes Yes

Result: The site passes all four District Level Analyses. After a comparison with other Pool of Site options in High Bentham, the site is considered suitable as one of the **Preferred Sites** in this settlement. [If a Preferred Site after comparison, explain in the narrative below, and if not a Preferred Site after comparison, explain comparative reasons here in the context of the settlement's chosen Preferred Sites]

Narrative of Site Analysis

HB038 returns a mixture of positive, negative and neutral results in the analysis. Advantages of the site include low flood risk, safe road access, nil impact on heritage assets and the provision of land for an extension to Bentham Primary School. However, the site is located on the edge of the settlement, where development may have a greater impact on the wider landscape and where town centre services and facilities are more distant (although the site is next door to the primary school). Land within the site is also of greater agricultural value (grade 3). The detail of any proposal would need to take account of the site's visible location alongside the B6480.

Net Developable Area: 0.891 hectares (all of available SHLAA site, including 0.591 ha for housing and 0.3 ha for a primary school extension).

Number of Dwellings Generated: 19 dwellings (0.591 ha hectares x 32 dwellings per hectare).

- The eastern part of the site (0.3 ha of land) is allocated for the provision of an extension to Bentham Primary School;
- The site's prominent location will be addressed in the design, layout and landscaping of the development to ensure that the character and appearance of the local area is not adversely affected and will include measures to minimise impacts on air quality, noise and light pollution;
- The design of proposals will take account of impacts on the Forest of Bowland AONB;
- Access to the site will be gained from the B6480;
- Development proposals for this site must accord with local plan policies H2, INF3 and INF6 (which set out requirements for contributions towards affordable housing, education provision and sport, open space and recreation facilities) and all other relevant local plan policies.

Settlement Name: Bentham

Site Number and Address: HB044 Land to west of Goodenber Road, High Bentham 1.870 ha

Stage 1: Settlement Level Analysis (Sustainability Appraisal)



Result: Site performs satisfactorily in the Sustainability Analysis. The site is deemed sustainable in order to enter the **Pool of Sites** (with mitigation measures and recommendations). The site is a candidate for the Preferred Sites list for High Bentham, subject to Stage 2 analysis below, and also a possible comparison of the site's merits with other sustainable sites in High Bentham if a surplus of sites exists.

Stage 2: District Level Analysis

A. The site is likely to deliver 11 or more dwellings (irrespective of being in a designated rural area or not). Afford	dable housing on site is Yes
obtained.	
B. The site is in a designated rural area, and is likely to deliver 6 or more dwellings. A financial contribution toward	ards affordable housing is
obtained.	

C. The site is unlikely to deliver affordable housing (either less than 11 dwellings is likely and the site is not in a designated rural area, or less than six dwellings is likely in a designated rural area).	
(II) Site Proximity to Designated Landscape Features	
A. Site is likely to have potential to harm the special qualities of the designated landscapes of the YDNP or the AONB, and any harm cannot be mitigated against.	No
B. The location of the site in the context of the settlement (i.e. north-west, central, south-east, etc.; this gives an indication of relative proximity to YDNP or AONB, whichever is the nearest).	North-west

(III) Site Proximity to Designated Natural Environment Features

A.	Site is likely to have potential to harm the special qualities of the designated landscapes of the SPA, SAC or Ramsar, and any harm cannot be mitigated against.	No
В.	The location of the site in the context of the settlement (i.e. north-west, central, south-east, etc.; this gives an indication of relative	North-west
	proximity to a SPA, SAC or Ramsar, whichever is the nearest).	

(IV) Site Position in relation to Health & Safety Executive (HSE) Zone

A. The site lies in the outer Health & Safety Executive zone, or not in an HSE zone.	Yes
B. The site lies in the Health & Safety Executive middle zone.	
C. The site lies in the Health & Safety Executive inner zone.	

Result: The site passes all four District Level Analyses. After a comparison with other Pool of Site options in High Bentham, the site is considered suitable as one of the **Preferred Sites** in this settlement. [If a Preferred Site after comparison, explain in the narrative below, and if not a Preferred Site after

comparison, explain comparative reasons here in the context of the settlement's chosen Preferred Sites]

Narrative of Site Analysis

HB044 returns a mixture of positive, negative and neutral results in the analysis. Advantages of the site include low flood risk and nil impact on heritage assets. However, the site is located on the edge of the settlement, where development may have a greater impact on the wider landscape and where town centre services and facilities are more distant. Land within the site is also of greater agricultural value (grade 3). Access to the site is likely to depend on securing a road connection from the adjoining preferred site HB052. Provision of a new public footpath across the site would create a useful link in the local network, would improve the site's accessibility to local services (including the town centre and primary school) and would enhance local green infrastructure – particularly if combined with on-site public open space. This site and adjoining preferred sites HB052 and HB024 provide an opportunity to secure additional benefits by linking on-site green infrastructure.

Net Developable Area: 1.870 hectares (all of available SHLAA site).

Number of Dwellings Generated: 59 dwellings (1.870 hectares x 32 dwellings per hectare).

- Development will provide a means of access between the site and the adjoining allocated site, HB052;
- The adjacent public right of way will be protected;
- A new public footpath link will be created across the site and will be combined with on-site public open space, in order to enhance the public rights of
 way network, the site's accessibility to local services (including the town centre and primary school) and local green infrastructure provision.
 Development of this site and adjoining allocated sites HB052 and HB024 will take the opportunity to secure additional benefits by creating green
 infrastructure linkages across all three sites;
- The design of proposals will take account of impacts on the Forest of Bowland AONB;
- Development proposals for this site must accord with local plan policies H2, INF3 and INF6 (which set out requirements for contributions towards affordable housing, education provision and sport, open space and recreation facilities) and all other relevant local plan policies.

Settlement Name: Bentham

Site Number and Address: HB052 Land to north west of Bank Head Farm and south of Ghyllhead Farm, High Bentham 13.129ha

Stage 1: Settlement Level Analysis (Sustainability Appraisal)

	Sust	ainab	ility /	Appra	isal C	bject	ives															
Site reference, name/address & area	1	2	3	4	5	6	7	8	9	10	11	12	13	14	15	16	17	18	19	20	Summary of Issues and Recommendations	Mitigation and Recommendations
HB052 Land to north west of Bank Head Farm and south of Ghyllhead Farm, High Bentham 13.129ha	0	0	-	-	-	+	0	0	+	-	0	+	++	-	+	-	-	0	+	+	The local highway authority advises that an acceptable access can be provided on Robin Lane. The site is in FZ1, but parts are at risk from surface water flooding (30, 100 and 1000 year extents). The site is relatively large, on the edge of the settlement and is grade 3 agricultural land. It makes no contribution to the recommended conservation area. Development of the site would be likely to have a low impact on biodiversity value. Two public footpaths cross the site.	continue to consider in comparison with other sites and with mitigation: 2.4.9

Result: Site performs satisfactorily in the Sustainability Analysis. The site is deemed sustainable in order to enter the **Pool of Sites** (with mitigation measures and recommendations). The site is a candidate for the Preferred Sites list for High Bentham, subject to Stage 2 analysis below, and also a possible comparison of the site's merits with other sustainable sites in High Bentham if a surplus of sites exists.

Stage 2: District Level Analysis

A.	The site is likely to deliver 11 or more dwellings (irrespective of being in a designated rural area or not). Affordable housing on site is	Yes
	obtained.	
В.	The site is in a designated rural area, and is likely to deliver 6 or more dwellings. A financial contribution towards affordable housing is	
	obtained.	
C.	The site is unlikely to deliver affordable housing (either less than 11 dwellings is likely and the site is not in a designated rural area, or	

less than six dwellings is likely in a designated rural area).	
(II) Site Proximity to Designated Landscape Features	
A. Site is likely to have potential to harm the special qualities of the designated landscapes of the YDNP or the AONB, and any harm cannot be mitigated against.	No
B. The location of the site in the context of the settlement (i.e. north-west, central, south-east, etc.; this gives an indication of relative proximity to YDNP or AONB, whichever is the nearest).	North

(III) Site Proximity to Designated Natural Environment Features

	A.	Site is likely to have potential to harm the special qualities of the designated landscapes of the SPA, SAC or Ramsar, and any harm	No
		cannot be mitigated against.	
-			
	В.	The location of the site in the context of the settlement (i.e. north-west, central, south-east, etc.; this gives an indication of relative	North
		proximity to a SPA, SAC or Ramsar, whichever is the nearest).	

(IV) Site Position in relation to Health & Safety Executive (HSE) Zone

A. The site lies in the outer Health & Safety Executive zone, or not in an HSE zone.	Yes
B. The site lies in the Health & Safety Executive middle zone.	
C. The site lies in the Health & Safety Executive inner zone.	

Result: The site passes all four District Level Analyses. After a comparison with other Pool of Site options in High Bentham, the site is considered suitable as

one of the **Preferred Sites** in this settlement. [If a Preferred Site after comparison, explain in the narrative below, and if not a Preferred Site after comparison, explain comparative reasons here in the context of the settlement's chosen Preferred Sites]

Narrative of Site Analysis

HB052 returns a mixture of positive, negative and neutral results in the analysis. Advantages of the site include safe road access and nil impact on heritage assets. Overall flood risk is low, but parts of the site are at risk from surface water. The site is large and located on the edge of the settlement, where development may have a greater impact on the wider landscape and where town centre services and facilities are more distant. Land within the site is also of greater agricultural value (grade 3). It is not necessary for development to spread northwards and westwards, across the site's full extent, in order to meet local housing requirements and omission of those areas from any allocation would provide significant mitigation against the site's drawbacks. Further mitigation should be possible on the remaining area through good design, layout, landscaping and SuDS. Two public footpaths cross the site. These could form a framework for the design of substantial on-site public open space, which would mitigate landscape impact, provide enhanced green infrastructure and biodiversity, a connection to the open countryside and well-being benefits. This site and adjoining preferred sites HB044 and HB024 provide an opportunity to secure additional benefits by linking on-site green infrastructure.

Net Developable Area: 5.742 hectares (44% of available SHLAA site), including 2.054 hectares of additional green infrastructure.

Number of Dwellings Generated: 118 dwellings (3.688 hectares x 32 dwellings per hectare).

- Development will provide a means of access between the site and each of the adjoining allocated sites, HB024 and HB044;
- Public rights of way through the site will be protected;
- Development of the site will contribute to the improvement and growth of green infrastructure and to achieving net gains in biodiversity. Existing public rights of way that cross the site will form a framework for the design of substantial on-site public green space, which will mitigate landscape impact, enhance local green infrastructure, achieve a net gain in biodiversity, provide a connection to the open countryside and secure well-being benefits. Development of this site and adjoining preferred sites HB044 and HB024 will take the opportunity to secure additional benefits by creating green infrastructure linkages across all three sites;

- A Flood Risk Assessment is required, as a surface water hazard has been identified within parts of the site. Proposals for development on this site will incorporate Sustainable Urban Drainage Systems (SUDS), unless this is not possible or feasible;
- The site's size and prominent location on the town's northern periphery will be addressed in the design, layout and landscaping of the development to ensure that the character and appearance of the local area is not adversely affected and will include measures to minimise impacts on air quality, noise and light pollution;
- The design of proposals will take account of impacts on the Forest of Bowland AONB;
- Access to the site will be gained from Robin Lane;
- Development proposals for this site must accord with local plan policies H2, INF3 and INF6 (which set out requirements for contributions towards affordable housing, education provision and sport, open space and recreation facilities) and all other relevant local plan policies.

Settlement Name: Bentham

Site Number and Address: LB012 Wenning View, Low Bentham Road, Low Bentham 0.566ha

Stage 1: Settlement Level Analysis (Sustainability Appraisal)

	Sust	ainab	ility A	Appra	isal C	bject	ives															
Site reference,	1	2	3	4	5	6	7	8	9	10	11	12	13	14	15	16	17	18	19	20	Summary of Issues and	Mitigation and
name/address & area																					Recommendations	Recommendations
LB012 Wenning View, Low Bentham Road, Low Bentham 0.566ha	0	0	0	0	0	+	0	0	++	-	+	+	++	0	+	0	0	0	+	+	The site is in FZ1 with no risk from surface water and less than 25% risk from groundwater. The local highway authority advises that access onto the B6480 is acceptable. The site is partly developed, partly classified as grade 3 for agriculture and located between existing ribbon development. The site makes no contribution to the recommended conservation area, but there is some archaeological interest. Development of the site would be likely to have a low impact on biodiversity value.	Continue to consider in comparison with other sites and with mitigation: 5b.

Result: Site performs satisfactorily in the Sustainability Analysis. The site is deemed sustainable in order to enter the **Pool of Sites** (with mitigation measures and recommendations). The site is a candidate for the Preferred Sites list for Low Bentham, subject to Stage 2 analysis below, and also a possible comparison of the site's merits with other sustainable sites in Low Bentham if a surplus of sites exists.

Stage 2: District Level Analysis

A.	The site is likely to deliver 11 or more dwellings (irrespective of being in a designated rural area or not). Affordable housing on site is obtained.	Yes
В.	The site is in a designated rural area, and is likely to deliver 6 or more dwellings. A financial contribution towards affordable housing is obtained.	
C.	The site is unlikely to deliver affordable housing (either less than 11 dwellings is likely and the site is not in a designated rural area, or less than six dwellings is likely in a designated rural area).	

(II) Site Proximity to Designated Landscape Features

	A.	Site is likely to have potential to harm the special qualities of the designated landscapes of the YDNP or the AONB, and any harm	No
		cannot be mitigated against.	
L			
	B.	The location of the site in the context of the settlement (i.e. north-west, central, south-east, etc.; this gives an indication of relative	South-east
		proximity to YDNP or AONB, whichever is the nearest).	

(III) Site Proximity to Designated Natural Environment Features

A.	Site is likely to have potential to harm the special qualities of the designated landscapes of the SPA, SAC or Ramsar, and any harm cannot be mitigated against.	No
В.	The location of the site in the context of the settlement (i.e. north-west, central, south-east, etc.; this gives an indication of relative	South-east
	proximity to a SPA, SAC or Ramsar, whichever is the nearest).	

(IV) Site Position in relation to Health & Safety Executive (HSE) Zone

A. The site lies in the outer Health & Safety Executive zone, or not in an HSE zone.	Yes
B. The site lies in the Health & Safety Executive middle zone.	
C. The site lies in the Health & Safety Executive inner zone.	

Result: The site passes all four District Level Analyses. After a comparison with other Pool of Site options in Low Bentham, the site is considered suitable as the **Preferred Site** in this settlement. [If a Preferred Site after comparison, explain in the narrative below, and if not a Preferred Site after comparison, explain comparative reasons here in the context of the settlement's chosen Preferred Sites]

Narrative of Site Analysis

LB012 returns a mixture of positive and neutral results in the analysis with only one negative. Advantages of the site include low flood risk, safe road access and nil impact on the recommended conservation area for Low Bentham. Furthermore, whilst the site is located close to the edge of the settlement, where development may have a greater impact on the wider landscape, it is also fairly close to the village centre, partly brownfield and between existing ribbon development. The site contains some land of greater agricultural value (grade 3) and is of some archaeological interest. The latter is likely to require further and more detailed consideration or investigation.

Net Developable Area: 0.566 hectares (all of available SHLAA site).

Number of Dwellings Generated: 18 dwellings (0.566 hectares x 32 dwellings per hectare).

- The developer is required to arrange an investigation and assessment of the site's archaeological interest, which may necessitate the carrying out of ground works before and/or during development. The findings of the investigation and assessment will be taken into account in the proposals and any necessary mitigation measures will be incorporated into the development, in the interests of archaeological conservation;
- Access to the site will be gained from the B6480.
- The design of proposals will take account of impacts on the Forest of Bowland AONB;
- Development proposals for this site must accord with local plan policies H2, INF3 and INF6 (which set out requirements for contributions towards affordable housing, education provision and sport, open space and recreation facilities) and all other relevant local plan policies.

Settlement Name: Crosshills and Glusburn

Site Number and Address: SC014; South and east of Hayfield Mills, Colne Road, Glusburn.

Stage 1: Settlement Level Analysis (Sustainability Appraisal)

Site reference, name/address & area	1	2	3	4	5	6	7	8	9	10	11	12	13	14	15	16	17	18	19	20	Summary of Issues and Recommendations	Mitigation and Recommendations
Crosshills and Glusburn																						
SC014: South and east of Hayfield Mills, Colne Road, Glusburn 1.882 ha																					Level 1: Do not include in pool of sites. The site does not contain at least 0.1 hectares of land that is at the lowest risk of flooding (flood zone 1).	

Result: Site does not move past a Level 1 acknowledgement, and the site is not suitable to undergo a Sustainability Analysis as the site does not contain at least 0.1 hectares of land that is at the lowest risk of flooding (Flood Zone 1).

Settlement Name: Crosshills and Glusburn

Site Number and Address: SC018; West of primary school, east of Hayfield Mills, Colne Road, Glusburn.

Stage 1: Settlement Level Analysis (Sustainability Appraisal)

Site reference, name/address & area	1	2	3	4	5	6	7	8	9	10	11	12	13	14	15	16	17	18	19	20	Summary of Issues and Recommendations	Mitigation and Recommendations
Crosshills and Glusburn																						
SC018: West of primary school, east of Hayfield Mills, Colne Road, Glusburn 0.78 ha.																					Level 1: This site was withdrawn due to the site not being available for development. The land owner does not wish to develop this allotment land.	

Result: Site does not move past a Level 1 acknowledgement, and the site is not suitable to undergo a Sustainability Analysis as the site was withdrawn due to the site not being available for development. The land owner does not wish to develop this allotment land.

Settlement Name: Crosshills and Glusburn

Site Number and Address: SC035; East of Green Lane and west of Black Abbey Lane, Glusburn.

Stage 1: Settlement Level Analysis (Sustainability Appraisal)

Site reference, name/address & area	1	2	3	4	5	6	7	8	9	10	11	12	13	14	15	16	17	18	19	20	Summary of Issues and Recommendations	Mitigation and Recommendations
Crosshills and Glusburn																						
SC035: East of Green Lane and west of Black Abbey Lane, Glusburn 3.028 ha																					Outline planning permission (32/2011/11429) was granted on appeal on 29th May 2012 for 49 dwellings. Reserved matters application granted on 23rd December 2015 under reference 32/2015/15768.	

Result: Site does not move past a Level 1 acknowledgement, and the site is not suitable to undergo a Sustainability Analysis as the site already has planning permission for the construction of 49 dwellings.

Settlement Name: Crosshills and Glusburn

Site Number and Address: SC056; East of Riparian Way, Crosshills.

Stage 1: Settlement Level Analysis (Sustainability Appraisal)

Site reference, name/address & area	1	2	3	4	5	6	7	8	9	10	11	12	13	14	15	16	17	18	19	20	Summary of Issues and Recommendations	Mitigation and Recommendations
Crosshills and Glusburn																						
SC056: East of Riparian Way, Crosshills 2.541 ha.																					Level 1: Do not include in the pool of sites. The site contains at less than 0.1 hectares of land that is at the lowest risk of flooding (flood zone 1).	

Result: Site does not move past a Level 1 acknowledgement, and the site is not suitable to undergo a Sustainability Analysis as the site does not contain at least 0.1 hectares of land that is at the lowest risk of flooding (Flood Zone 1).

Settlement Name: Crosshills and Glusburn

Site Number and Address: SC058; Land adjacent to The Old Cornmill, Malsis School, Glusburn.

Stage 1: Settlement Level Analysis (Sustainability Appraisal)

Site reference, name/address & area	1	2	3	4	5	6	7	8	9	10	11	12	13	14	15	16	17	18	19	20	Summary of Issues and Recommendations	Mitigation and Recommendations
Crosshills and Glusburn																						
SC058: Land adjacent to The Old Cornmill, Malsis School, Glusburn 1.723 ha.																					Level 1: Combined with SC059, SC060 and SC065 to create SC085.	

Settlement Name: Crosshills and Glusburn

Site Number and Address: SC059; Former Farmyard and Workshops, Malsis School, Glusburn.

Stage 1: Settlement Level Analysis (Sustainability Appraisal)

Site reference, name/address & area	1	2	3	4	5	6	7	8	9	10	11	12	13	14	15	16	17	18	19	20	Summary of Issues and Recommendations	Mitigation and Recommendations
Crosshills and Glusburn																						
SC059: Former Farmyard and Workshops, Malsis School. Glusburn 0.796 ha.																					Level 1: Combined with SC059, SC060 and SC065 to create SC085.	

Settlement Name: Crosshills and Glusburn

Site Number and Address: SC060; Land north of the A6068, Colne Road, Malsis School, Glusburn.

Stage 1: Settlement Level Analysis (Sustainability Appraisal)

Site reference, name/address & area	1	2	3	4	5	6	7	8	9	10	11	12	13	14	15	16	17	18	19	20	Summary of Issues and Recommendations	Mitigation and Recommendations
Crosshills and Glusburn																						
SC060: Land north of the A6068, Colne Road, Malsis School, Glasburn 0.703ha.																					Level 1: Combined with SC059, SC060 and SC065 to create SC085.	

Settlement Name: Crosshills and Glusburn

Site Number and Address: SC065; Land east of 1 High Malsis, Glusburn.

Stage 1: Settlement Level Analysis (Sustainability Appraisal)

Site reference, name/address & area	1	2	3	4	5	6	7	8	9	10	11	12	13	14	15	16	17	18	19	20	Summary of Issues and Recommendations	Mitigation and Recommendations
Crosshills and Glusburn																						
SC065: Land to east of 1 High Malsis, Glusburn 0.313 ha																					Level 1: Combined with SC059, SC060 and SC065 to create SC085.	

Settlement Name: Crosshills and Glusburn

Site Number and Address: SC067; Land adjacent to Lingah Farm, off Baxter Wood, Glusburn.

Stage 1: Settlement Level Analysis (Sustainability Appraisal)

Site reference, name/address & area	1	2	3	4	5	6	7	8	9	10	11	12	13	14	15	16	17	18	19	20	Summary of Issues and Recommendations	Mitigation and Recommendations
Crosshills and Glusburn																						
SC067: Land adjacent to Lingah Farm, off Baxter Wood, Glusburn 0.126 ha.																					Erection of two dwellings on site. Approved May 2015 (32/2015/15507).	

Result: Site does not move past a Level 1 acknowledgement, and the site is not suitable to undergo a Sustainability Analysis as the site already has planning permission for the construction of 2 dwellings.

Settlement Name: Crosshills and Glusburn

Site Number and Address: SC072; Garage site off Colne Road, Glusburn.

Stage 1: Settlement Level Analysis (Sustainability Appraisal)

Site reference, name/address & area	1	2	3	4	5	6	7	8	9	10	11	12	13	14	15	16	17	18	19	20	Summary of Issues and Recommendations	Mitigation and Recommendations
Crosshills and Glusburn																						
SC072: Garage site off Colne Road, Glusburn 0.125 ha.																					Level 1: Do not include in the pool of sites. The site does not contain at least 0.1 hectares of land that is at the lowest risk of flooding (flood zone 1).	

Result: Site does not move past a Level 1 acknowledgement, and the site is not suitable to undergo a Sustainability Analysis as the site does not contain at least 0.1 hectares of land that is at the lowest risk of flooding (flood zone 1).

Settlement Name: Crosshills and Glusburn

Site Number and Address: SC078; 19-25 Main Street, Crosshills.

Stage 1: Settlement Level Analysis (Sustainability Appraisal)

Site reference, name/address & area	1	2	3	4	5	6	7	8	9	10	11	12	13	14	15	16	17	18	19	20	Summary of Issues and Recommendations	Mitigation and Recommendations
Crosshills and Glusburn																						
SC078: 19-25 Main Street, Cross Hills 0.116 ha.																					Five 2 storey townhouses permitted 25th September 2013 (32/2013/13758).	

Result: Site does not move past a Level 1 acknowledgement, and the site is not suitable to undergo a Sustainability Analysis as the site already has planning permission for the construction of 5 dwellings.

Settlement Name: Crosshills and Glusburn

Site Number and Address: SC082; Hayfield Mills, Colne Road, Glusburn.

Stage 1: Settlement Level Analysis (Sustainability Appraisal)

Site reference, name/address & area	1	2	3	4	5	6	7	8	9	10	11	12	13	14	15	16	17	18	19	20	Summary of Issues and Recommendations	Mitigation and Recommendations
Crosshills and Glusburn																						
SC082: Hayfield Mills, Colne Road, Glusburn 2.542 ha.																					Stage 1: Do not include in the pool of sites. The site does not contain at least 0.1 hectares of land that is at the lowest risk of flooding (flood zone 1).	

Result: Site does not move past a Level 1 acknowledgement, and the site is not suitable to undergo a Sustainability Analysis as the site does not contain at least 0.1 hectares of land that is at the lowest risk of flooding (Flood Zone 1).

Settlement Name: Crosshills and Glusburn.

Site Number and Address: SC003; Depot west of Station House, off Skipton Road, Cross Hills.

Stage 1: Settlement Level Analysis (Sustainability Appraisal)

Site reference, name/address & area	1	2	3	4	5	6	7	8	9	10	11	12	13	14	15	16	17	18	19	20	Summary of Issues and Recommendations	Mitigation and Recommendations
Crosshills and Glusburn																						
SC003: Depot west of Station House, off Skipton Road, Cross Hills 0.159ha	-	-	+	+	+	+	+		++	0	++	0	0	0	+	+	+	0	+	-	Level 2: This site is wholly within Flood Zone 1, but does have slight surface water problems to the north and south. The site is landlocked as it has no access to an adopted highway.	

Result: Site does not perform to an adequate standard in the Sustainability Analysis, and the site is not deemed sustainable in order to enter the **Pool of Sites** as the site is landlocked and has no access to an adopted highway.

Settlement Name: Crosshills and Glusburn.

Site Number and Address: SC007; Land adjacent to Millstones, Baxter Wood, Cross Hills.

Stage 1: Settlement Level Analysis (Sustainability Appraisal)

Site reference, name/address & area	1	2	3	4	5	6	7	8	9	10	11	12	13	14	15	16	17	18	19	20	Summary of Issues and Recommendations Mitigation and Recommendations
Crosshills and Glusburn																					
SC007: Land adjacent to Millstones, Baxter Wood, Cross Hills 0.606 ha.	0	0	+	+	+	+	+		++	-	0	0	0	0	+	0	+	0	+	-	Level 2: Do not include in the pool of sites due to site not having a sufficient frontage to enable an access to NYCC standards to be formed on to the public highway (Highway Comments).

Result: Site does not perform to an adequate standard in the Sustainability Analysis, and the site is not deemed sustainable in order to enter the **Pool of**Sites as the site does not have a sufficient frontage to enable an access to NYCC standards to be formed on to the public highway.

Settlement Name: Crosshills and Glusburn

Site Number and Address: SC016; West of Beanlands Drive and east of Sunny Bank Road, Glusburn.

Stage 1: Settlement Level Analysis (Sustainability Appraisal)

Site reference, name/address & area	1	2	3	4	5	6	7	8	9	10	11	12	13	14	15	16	17	18	19	20	Summary of Issues and Recommendations	Mitigation and Recommendations
Crosshills and Glusburn																						
SC016: West of Beanlands Drive and east of Sunny Bank Road, Glusburn 0.85ha.	0	0	+	+	++	+	+	0	+	0	0	0	0	0	+	+	+	0	+	-	Level 2: Part of the site to the south is subject to Flood Zone 2 and surface water flooding. This site is subject to the ransom strip (grass verge) off Beanlands Drive and therefore the site is landlocked and access cannot be gained.	

Result: Site does not perform to an adequate standard in the Sustainability Analysis, and the site is not deemed sustainable in order to enter the **Pool of Sites** as the site is landlocked by a ransom strip and therefore access cannot be gained.

Settlement Name: Crosshills and Glusburn.

Site Number and Address: SC039; Between Clayton Hall Road and Old Lane/Holme Beck, Cross Hills

Stage 1: Settlement Level Analysis (Sustainability Appraisal)

Site reference, name/address & area	1	2	3	4	5	6	7	8	9	10	11	12	13	14	15	16	17	18	19	20	Summary of Issues and Recommendations Mitigation and Recommendation	IS
Crosshills and Glusburn																						
SC039: Between Clayton Hall Road and Old Lane/ Holme Beck, Cross Hills 11.30 ha.	0	0	-	+	0	+	0	+		-	-	0	0	-	+	1	+	0	+	-	Level 2: Do not include in the pool of sites. The majority of the site is within the flood zones 2, 3a and 3b. This site will need to be determined by a traffic assessment. Minor trip generating site. It would have an impact upon A629 if combined with other proposed minor developments in Sutton. The site is accessible from Clayton Hall Road and an access to NYCC standards could be formed.	

Result: Site does not perform to an adequate standard in the Sustainability Analysis, and the site is not deemed sustainable in order to enter the **Pool of Sites** as the site does is within flood zones 2, 3a and 3b. The site would also have an impact upon the A629 if combined with other proposed minor developments in Sutton.

Settlement Name: Crosshills and Glusburn

Site Number and Address: SC052; Bounded by railway, Baxter Wood/Park Rd and Station Rd, Crosshills.

Stage 1: Settlement Level Analysis (Sustainability Appraisal)

Site reference, name/address & area	1	2	3	4	5	6	7	8	9	10	11	12	13	14	15	16	17	18	19	20	Summary of Issues and Recommendations	Mitigation and Recommendations
Crosshills and Glusburn																						
SC052: Bounded by railway, Baxter Wood/Park Rd and Station Rd, Crosshills 7.332 ha.	0	0	+	+	+	+	0	+	0	-	-	0	0	-	+	-	+	0	+	-	Level 2: A small portion to the north of the site is located within Flood Zone 2.	

Result: Site does not perform to an adequate standard in the Sustainability Analysis, and the site is not deemed sustainable in order to enter the Pool of Sites. SC052 is outweighed by negatives and neutrals compared to positives.

Settlement Name: Crosshills and Glusburn.

Site Number and Address: SC062; Land to west of Bungalow Road, Glusburn.

Stage 1: Settlement Level Analysis (Sustainability Appraisal)

Site reference, name/address & area	1	2	3	4	5	6	7	8	9	10	11	12	13	14	15	16	17	18	19	20	Summary of Issues and Recommendations	Mitigation and Recommendations
Crosshills and Glusburn																						
SC062: Land to west of Bungalow Road, Glusburn 0.195ha.	0	0	-	0	0	+	0		++	1	-	0	0	+	+	++	+	0	+	-	Level 2: The site is wholly located within Flood Zone 1 and has no concerns in relation to surface water flooding. Do not include in the pool of sites due to the site having no direct connection/frontage to a highway maintainable at the public expense - local network is not adopted.	

Result: Site does not perform to an adequate standard in the Sustainability Analysis, and the site is not deemed sustainable in order to enter the **Pool of**Sites as the site does not have a direct connection/frontage to a highway maintainable at the public expense.

Settlement Name: Crosshills and Glusburn.

Site Number and Address: SC083; Land at Bridge End House, Glusburn.

Stage 1: Settlement Level Analysis (Sustainability Appraisal)

Site reference, name/address & area	1	2	3	4	5	6	7	8	9	10	11	12	13	14	15	16	17	18	19	20	Summary of Issues and Recommendations Mitigation and Recommendations
Crosshills and Glusburn																					
SC083: Land at Bridge End House, Glusburn 0.387 ha	0	0	+	+	+	+	+		++	-	-	0	0	-	+	-	+	0	-	-	Level 2: This site is landlocked unless you can gain access through the ransom strip. Visibility at the site is good. The site is partly within Flood Zones 2 and 3a to the north and also has some concerns regarding surface water flooding in this area.

Result: Site does not perform to an adequate standard in the Sustainability Analysis, and the site is not deemed sustainable in order to enter the **Pool of**Sites as the site is subject to a ransom strip.

Settlement Name: Crosshills and Glusburn

Site Number and Address: SC004; Land at corner of Skipton Road and Keighley Road, Crosshills.

Stage 1: Settlement Level Analysis (Sustainability Appraisal)

Site reference, name/address & area	1	2	3	4	5	6	7	8	9	10	11	12	13	14	15	16	17	18	19	20	Summary of Issues and Recommendations	Mitigation and Recommendations
Crosshills and Glusburn																						
SC004 Land at corner of Skipton Road and Keighley Road, Crosshills 0.266ha.	-	-	+	+	+	+	+	+	++	0	+	0	0	0	+	+	+	0	+	-	Level 3: Include site in the pool of sites for consideration for housing. The site is within the built up area of Crosshills, it is currently in use as an antiques store and car parking area. Development of this area would mean a loss of employment land. Overall the site is positive, it is an existing brownfield site, and therefore this would be a good use of land within Cross Hills & Glusburn. Access is acceptable onto A6068. The site is wholly in Flood Zone 1 and does not have any concerns of surface water flooding.	1a, 6, 7, 9

<u>Stage</u>	2: District Level Analysis	
(1)	Viability of Affordable Housing Provision	
A.	The site is likely to deliver 11 or more dwellings (irrespective of being in a designated rural area or not). Affordable housing on site is obtained.	
В.	The site is in a designated rural area, and is likely to deliver 6 or more dwellings. A financial contribution towards affordable housing is obtained.	
C.	The site is unlikely to deliver affordable housing (either less than 11 dwellings is likely and the site is not in a designated rural area, or less than six dwellings is likely in a designated rural area).	Yes
(11)	Site Proximity to Designated Landscape Features	
(11)	Site Proximity to Designated Landscape Features	
A.	Site is likely to have potential to harm the special qualities of the designated landscapes of the YDNP or the AONB, and any harm cannot be mitigated against.	No
В.	The location of the site in the context of the settlement (i.e. north-west, central, south-east, etc.; this gives an indication of relative proximity to YDNP or AONB, whichever is the nearest).	Eas
(111) Site Proximity to Designated Natural Environment Features	
A.	Site is likely to have potential to harm the special qualities of the designated landscapes of the SPA, SAC or Ramsar, and any harm cannot be mitigated against.	No

- B. The location of the site in the context of the settlement (i.e. north-west, central, south-east, etc.; this gives an indication of relative proximity to a SPA, SAC or Ramsar, whichever is the nearest).
- (IV) Site Position in relation to Health & Safety Executive (HSE) Zone

A. The site lies in the outer Health & Safety Executive zone, or not in an HSE zone.	Yes
B. The site lies in the Health & Safety Executive middle zone.	
C. The site lies in the Health & Safety Executive inner zone.	

Result: The site passes three of the four District Level Analyses. After a comparison with other Pool of Site options in Crosshills and Glusburn, the site is not considered suitable as one of the **Preferred Sites** in this settlement. This is due to the size of the site, this site would not be able to provide an affordable housing contribution and therefore is not deemed to be as favourable as other site identified within Crosshills and Glusburn.

Settlement Name: Crosshills and Glusburn

Site Number and Address: SC034; North of Old Hall Road/West of Green Lane, Glusburn.

Stage 1: Settlement Level Analysis (Sustainability Appraisal)

Site reference, name/address & area	1	2	3	4	5	6	7	8	9	10	11	12	13	14	15	16	17	18	19	20	Summary of Issues and Recommendations	Mitigation and Recommendations
Crosshills and Glusburn																						
SC034 North of Old Hall Road/ West of Green Lane, Glusburn 3.318 ha	0	0	+	+	+	+	+	+	++	-	-	0	0	-	+	-	+	0	+	-	Level 3: Include site in the pool of sites for consideration for housing. To prevent visual intrusion into the open countryside to the north, development would be limited to the southern part of the site. East part of site forms a setting for Glusburn Hall. The site will need to be determined by a traffic assessment. The site can be assessed from Old Hall Way. The site sits wholly within Flood Zone 1, it does have some slight surface water flooding running through the middle of the site. The site is edge of settlement and greenfield land.	7, 9

<u>Stage</u>	2: District Level Analysis	
(1)	Viability of Affordable Housing Provision	
	The site is likely to deliver 11 or more developer (impropositive of being in a designated wind area or net). Affordable become or site is	Vac
Α.	The site is likely to deliver 11 or more dwellings (irrespective of being in a designated rural area or not). Affordable housing on site is obtained.	Yes
В.	The site is in a designated rural area, and is likely to deliver 6 or more dwellings. A financial contribution towards affordable housing is	
	obtained. The site is unlikely to deliver affordable housing (either less than 11 dwellings is likely and the site is not in a designated rural area, or	
C.	less than six dwellings is likely in a designated rural area).	
(11)	Site Proximity to Designated Landscape Features	
Α.	Site is likely to have potential to harm the special qualities of the designated landscapes of the YDNP or the AONB, and any harm cannot be mitigated against.	No
В.	The location of the site in the context of the settlement (i.e. north-west, central, south-east, etc.; this gives an indication of relative	Wes
	proximity to YDNP or AONB, whichever is the nearest).	
(III)	Site Proximity to Designated Natural Environment Features	
Α.	Site is likely to have potential to harm the special qualities of the designated landscapes of the SPA, SAC or Ramsar, and any harm cannot be mitigated against.	No
	cannot be mitigated against.	

- B. The location of the site in the context of the settlement (i.e. north-west, central, south-east, etc.; this gives an indication of relative proximity to a SPA, SAC or Ramsar, whichever is the nearest).
- (IV) Site Position in relation to Health & Safety Executive (HSE) Zone

A. The site lies in the outer Health & Safety Executive zone, or not in an HSE zone.	Yes	1
B. The site lies in the Health & Safety Executive middle zone.		
C. The site lies in the Health & Safety Executive inner zone.		

Result: The site passes all four of the District Level Analyses. After a comparison with other Pool of Site options in Crosshills and Glusburn, the site is not considered suitable as one of the **Preferred Sites** in this settlement. Although the site is a positive one for development, there are more preferable brownfield sites within Crosshills and Glusburn.

Settlement Name: Crosshills and Glusburn

Site Number and Address: SC036; South of Lothersdale Road, Glusburn.

Stage 1: Settlement Level Analysis (Sustainability Appraisal)

Site reference, name/address & area	1	2	3	4	5	6	7	8	9	10	11	12	13	14	15	16	17	18	19	20	Summary of Issues and Recommendations	Mitigation and Recommendations
Crosshills and Glusburn																						
SC036 South of Lothersdale Road, Glusburn 1.242 ha.	0	0	0	0	0	0	0	+	++	-	-	0	0	-	+	-	+	0	0	-	Level 3: Include in pool of sites as there are no immediate major concerns linked with the development of this site. Works will be required to improve the existing major road and extend existing footway/street lighting to serve the site. Access is acceptable onto Lothersdale Road. The site is located wholly in Flood Zone 1 and has no concerns regarding surface water flooding. The site is edge of settlement on greenfield land.	7, 9

Stage 2: District Level Analysis

(I) Viability of Affordable Housing Provision

A. The site is likely to deliver 11 or more dwellings (irrespective of being in a designated rural area or not). Affordable housing on site is	Yes
obtained.	
B. The site is in a designated rural area, and is likely to deliver 6 or more dwellings. A financial contribution towards affordable housing is obtained.	
C. The site is unlikely to deliver affordable housing (either less than 11 dwellings is likely and the site is not in a designated rural area, or less than six dwellings is likely in a designated rural area).	

(II) Site Proximity to Designated Landscape Features

A. Site is likely to have potential to harm the special qualities of the designated landscapes of the YE cannot be mitigated against.	ONB, and any harm No
B. The location of the site in the context of the settlement (i.e. north-west, central, south-east, etc.; this proximity to YDNP or AONB, whichever is the nearest).	ation of relative North-West

(III) Site Proximity to Designated Natural Environment Features

	A.	Site is likely to have potential to harm the special qualities of the designated landscapes of the SPA, SAC or Ramsar, and any harm cannot be mitigated against.	No
-	В.	The location of the site in the context of the settlement (i.e. north-west, central, south-east, etc.; this gives an indication of relative proximity to a SPA, SAC or Ramsar, whichever is the nearest).	North-West

	1.00	4.5	
Рu	bli	cation	version

(IV) Site Position in relation to Health & Safety Executive (HSE) Zone

A. The site lies in the outer Health & Safety Executive zone, or not in an HSE zone.	Yes
B. The site lies in the Health & Safety Executive middle zone.	
C. The site lies in the Health & Safety Executive inner zone.	

Result: The site passes all four of the District Level Analyses. After a comparison with other Pool of Site options in Crosshills and Glusburn, the site is not considered suitable as one of the **Preferred Sites** in this settlement. Although the site is positive for development, there are other more preferable brownfield sites within Crosshills and Glusburn.

Settlement Name: Crosshills and Glusburn

Site Number and Address: SC061; Land to west of Glusburn Corn Mill.

Stage 1: Settlement Level Analysis (Sustainability Appraisal)

Site reference, name/address & area	1	2	3	4	5	6	7	8	9	10	11	12	13	14	15	16	17	18	19	20	Summary of Issues and Recommendations	Mitigation and Recommendations
Crosshills and Glusburn																						
SC061 Land to west of Glusburn Corn Mill 1.078ha.	0	0	+	+	+	+	+	+	-	-	-	0	-	0	+	-	+	0	+	-	Level 3: Include in pool of sites. The south of the site is located within Flood Zone 3a and has concerns regarding surface water flooding. The northern half of the site may be able to accommodate residential development; however there is woodland there which would need to be removed to create access. Works will be required to improve the existing major road and extend existing footway / street lighting to serve the site. Access is acceptable onto Corn Mill. The site is on the edge of the settlement and is greenfield land.	2, 7, 9

<u>Stage</u>	2: District Level Analysis	
(1)	Viability of Affordable Housing Provision	
(1)	viability of Athorausic Floasing Fronsion	
A.	The site is likely to deliver 11 or more dwellings (irrespective of being in a designated rural area or not). Affordable housing on site is obtained.	Yes
В.	The site is in a designated rural area, and is likely to deliver 6 or more dwellings. A financial contribution towards affordable housing is	
	obtained.	
C.	The site is unlikely to deliver affordable housing (either less than 11 dwellings is likely and the site is not in a designated rural area, or	
	less than six dwellings is likely in a designated rural area).	
(11		
(11	Site Proximity to Designated Landscape Features	
A.	Site is likely to have potential to harm the special qualities of the designated landscapes of the YDNP or the AONB, and any harm	No
	cannot be mitigated against.	
В.	The location of the site in the context of the settlement (i.e. north-west, central, south-east, etc.; this gives an indication of relative	Wes
	proximity to YDNP or AONB, whichever is the nearest).	

- B. The location of the site in the context of the settlement (i.e. north-west, central, south-east, etc.; this gives an indication of relative proximity to a SPA, SAC or Ramsar, whichever is the nearest).
- (IV) Site Position in relation to Health & Safety Executive (HSE) Zone

A. The site lies in the outer Health & Safety Executive zone, or not in an HSE zone.	Yes
B. The site lies in the Health & Safety Executive middle zone.	
C. The site lies in the Health & Safety Executive inner zone.	

Result: The site passes all four of the District Level Analyses. After a comparison with other Pool of Site options in Crosshills and Glusburn, the site is not considered suitable as one of the **Preferred Sites** in this settlement. The site is situated within Flood Zone 3a and has surface water problems to the south, in order to gain access to the site and begin development a number of trees would have to be removed. Therefore this site is not favourable compared to other identified sites within Crosshills and Glusburn.

Settlement Name: Crosshills and Glusburn

Site Number and Address: SC070; Land to the West of Green Lane, Glusburn.

Stage 1: Settlement Level Analysis (Sustainability Appraisal)

Site reference, name/address & area	1	2	3	4	5	6	7	8	9	10	11	12	13	14	15	16	17	18	19	20	Summary of Issues and Recommendations	Mitigation and Recommendations
Crosshills and Glusburn																						
SC070 Land to the West of Green Lane, Glusburn 0.173 ha.	0	0	+	+	+	+	+	0	++	-	-	0	0	-	+	-	+	0	+	-	Level 3: Include in pool of sites for consideration for housing, overall the site is a positive piece of land for development. Acceptable onto Green Lane. Works will be required to improve the existing major road and extend existing footway / street lighting to serve the site. The site is wholly located within Flood Zone 1, but does have some surface water flooding running through the site. The site is on the edge of the settlement on greenfield land.	7,9

Stage 2: District Level Analysis

(I) Viability of Affordable Housing Provision

Α	. The site is likely to deliver 11 or more dwellings (irrespective of being in a designated rural area or not). Affordable housing on site is	
	obtained.	
В	. The site is in a designated rural area, and is likely to deliver 6 or more dwellings. A financial contribution towards affordable housing is obtained.	
С	. The site is unlikely to deliver affordable housing (either less than 11 dwellings is likely and the site is not in a designated rural area, or less than six dwellings is likely in a designated rural area).	Yes

(II) Site Proximity to Designated Landscape Features

Site is likely to have potential to harm the special qualities of the designated landscapes of the YDNP or the AONB, and any harm cannot be mitigated against.	
The location of the site in the context of the settlement (i.e. north-west, central, south-east, etc.; this gives an indication of relative	West
Th	

(III) Site Proximity to Designated Natural Environment Features

		Site is likely to have potential to harm the special qualities of the designated landscapes of the SPA, SAC or Ramsar, and any harm cannot be mitigated against.	No
f	В.	The location of the site in the context of the settlement (i.e. north-west, central, south-east, etc.; this gives an indication of relative	West
		proximity to a SPA, SAC or Ramsar, whichever is the nearest).	

	1.00	4.5	
Рu	bli	cation	version

(IV) Site Position in relation to Health & Safety Executive (HSE) Zone

A. The site lies in the outer Health & Safety Executive zone, or not in an HSE zone.	Yes
B. The site lies in the Health & Safety Executive middle zone.	
C. The site lies in the Health & Safety Executive inner zone.	

Result: The site passes three of the four District Level Analyses. After a comparison with other Pool of Site options in Crosshills and Glusburn, the site is not considered suitable as one of the **Preferred Sites** in this settlement. Due to the size of the site it would not be able to provide affordable housing contributions unlike other sites within Crosshills and Glusburn which can.

Settlement Name: Crosshills and Glusburn

Site Number and Address: SC071; Ling Haw Hill, Cononley Road, Cross Hills.

Stage 1: Settlement Level Analysis (Sustainability Appraisal)

Site reference, name/address & area	1	2	3	4	5	6	7	8	9	10	11	12	13	14	15	16	17	18	19	20	Summary of Issues and Recommendations	Mitigation and Recommendations
Crosshills and Glusburn																						
SC071 Ling Haw Hill, Cononley Road, Cross Hill 0.93 ha.	0	0	+	+	+	+	0	+	++	-	-	0	++	-	+	-	+	0	+	-	Level 3: Include in pool of sites for consideration for housing, overall the site is a positive piece of land for development. The site is acceptable with access between 5m and 15m from southern boundary. The site is located wholly in Flood Zone 1 and has no concerns regarding surface water flooding. The site is on the edge of the settlement on greenfield land.	7, 9

Stage 2: District Level Analysis

(I) Viability of Affordable Housing Provision

A	. The site is likely to deliver 11 or more dwellings (irrespective of being in a designated rural area or not). Affordable housing on site is	Yes
	obtained.	
В.	. The site is in a designated rural area, and is likely to deliver 6 or more dwellings. A financial contribution towards affordable housing is obtained.	
C.	The site is unlikely to deliver affordable housing (either less than 11 dwellings is likely and the site is not in a designated rural area, or less than six dwellings is likely in a designated rural area).	

(II) Site Proximity to Designated Landscape Features

A.	. Site is likely to have potential to harm the special qualities of the designated landscapes of the YDNP or the AONB, and any harm cannot be mitigated against.	No
В.	The location of the site in the context of the settlement (i.e. north-west, central, south-east, etc.; this gives an indication of relative proximity to YDNP or AONB, whichever is the nearest).	North

(III) Site Proximity to Designated Natural Environment Features

Α.	Site is likely to have potential to harm the special qualities of the designated landscapes of the SPA, SAC or Ramsar, and any harm cannot be mitigated against.	No
В.	The location of the site in the context of the settlement (i.e. north-west, central, south-east, etc.; this gives an indication of relative proximity to a SPA, SAC or Ramsar, whichever is the nearest).	North

	1.00	4.5	
Рu	bli	cation	version

(IV) Site Position in relation to Health & Safety Executive (HSE) Zone

A. The site lies in the outer Health & Safety Executive zone, or not in an HSE zone.	Yes
B. The site lies in the Health & Safety Executive middle zone.	
C. The site lies in the Health & Safety Executive inner zone.	

Result: The site passes all four of the District Level Analyses. After a comparison with other Pool of Site options in Crosshills and Glusburn, the site is not considered suitable as one of the **Preferred Sites** in this settlement. Although the site is a positive piece of land for development there are other more preferable brownfield sites within Crosshills and Glusburn.

Settlement Name: Crosshills and Glusburn

Site Number and Address: SC081; Land off Colne Road (A6068), Glusburn.

Stage 1: Settlement Level Analysis (Sustainability Appraisal)

Site reference, name/address & area	1	2	3	4	5	6	7	8	9	10	11	12	13	14	15	16	17	18	19	20	Summary of Issues and Recommendations	Mitigation and Recommendations
Crosshills and Glusburn																						
SC081 Land off Colne Road (A6068), Glusburn 0.331 ha	0	0	+	+	+	+	+	+	++	-	-	0	0	0	+	-	+	0	+	-	Level 3: This site is wholly located within Flood Zone 1 and has no concerns regarding surface water flooding. Access to this site is acceptable. The site is located on the edge of the settlement on greenfield land.	7, 9

Stage 2: District Level Analysis

(I) Viability of Affordable Housing Provision

A.	The site is likely to deliver 11 or more dwellings (irrespective of being in a designated rural area or not). Affordable housing on site is	
	obtained.	
В.	The site is in a designated rural area, and is likely to deliver 6 or more dwellings. A financial contribution towards affordable housing is obtained.	
C.	The site is unlikely to deliver affordable housing (either less than 11 dwellings is likely and the site is not in a designated rural area, or less than six dwellings is likely in a designated rural area).	Yes

(II) Site Proximity to Designated Landscape Features

A. Site is likely to have potential to harm the special qualities of the designated landscapes of the YDNP or the AONB, and any harm cannot be mitigated against.	No
B. The location of the site in the context of the settlement (i.e. north-west, central, south-east, etc.; this gives an indication of relative	West
proximity to YDNP or AONB, whichever is the nearest).	

(III) Site Proximity to Designated Natural Environment Features

A.	. Site is likely to have potential to harm the special qualities of the designated landscapes of the SPA, SAC or Ramsar, and any harm cannot be mitigated against.	No
В.	The location of the site in the context of the settlement (i.e. north-west, central, south-east, etc.; this gives an indication of relative proximity to a SPA, SAC or Ramsar, whichever is the nearest).	West

(IV) Site Position in relation to Health & Safety Executive (HSE) Zone

A. The site lies in the outer Health & Safety Executive zone, or not in an HSE zone.	Yes
B. The site lies in the Health & Safety Executive middle zone.	
C. The site lies in the Health & Safety Executive inner zone.	

Result: The site passes three of the four District Level Analyses. After a comparison with other Pool of Site options in Crosshills and Glusburn, the site is not considered suitable as one of the **Preferred Sites** in this settlement. This is due to the size of the site; this site would not be able to provide an affordable housing contribution and therefore is not deemed to be as favourable as other site identified within Crosshills and Glusburn.

Settlement Name: Crosshills and Glusburn.

Site Number and Address: SC086; Land south of Willow Garth Avenue, Crosshills.

Stage 1: Settlement Level Analysis (Sustainability Appraisal)

Site reference, name/address & area	1	2	3	4	5	6	7	8	9	10	11	12	13	14	15	16	17	18	19	20	Summary of Issues and Recommendations	Mitigation and Recommendations
Crosshills and Glusburn																						
SC086: Land south of Willow Garth Avenue, Crosshills. 0.458 ha	0	0	+	+	+	+	+	+	++		-	0	0		+	-	+	0	-	-	Level 3: The site is wholly located within Flood Zone 1 and has some small surface water flooding issues to the south but these are slight. Access is acceptable with access from southern end of the existing. The site is on the edge of the settlement and is greenfield land.	7, 9

Stage 2: District Level Analysis

(I) Viability of Affordable Housing Provision

A.	The site is likely to deliver 11 or more dwellings (irrespective of being in a designated rural area or not). Affordable housing on site is	Yes
	obtained.	
В.	The site is in a designated rural area, and is likely to deliver 6 or more dwellings. A financial contribution towards affordable housing is obtained.	
C.	The site is unlikely to deliver affordable housing (either less than 11 dwellings is likely and the site is not in a designated rural area, or less than six dwellings is likely in a designated rural area).	

(II) Site Proximity to Designated Landscape Features

A. Site is likely to have potential to harm the special qualities of the designated landscapes of the YDNP or the AONB, and any harm cannot be mitigated against.	No
B. The location of the site in the context of the settlement (i.e. north-west, central, south-east, etc.; this gives an indication of relative	North
proximity to YDNP or AONB, whichever is the nearest).	

(III) Site Proximity to Designated Natural Environment Features

A.	Site is likely to have potential to harm the special qualities of the designated landscapes of the SPA, SAC or Ramsar, and any harm cannot be mitigated against.	No
В.	The location of the site in the context of the settlement (i.e. north-west, central, south-east, etc.; this gives an indication of relative proximity to a SPA, SAC or Ramsar, whichever is the nearest).	North

(IV) Site Position in relation to Health & Safety Executive (HSE) Zone

A. The site lies in the outer Health & Safety Executive zone, or not in an HSE zone.	Yes
B. The site lies in the Health & Safety Executive middle zone.	
C. The site lies in the Health & Safety Executive inner zone.	

Result: The site passes all four of the District Level Analyses. After a comparison with other Pool of Site options in Crosshills and Glusburn, the site is not considered suitable as one of the **Preferred Sites** in this settlement. Although the site is positive for development, there are other more preferable brownfield sites within Crosshills and Glusburn.

Settlement Name: Crosshills and Glusburn

Site Number and Address: SC037 (a); Land at Ashfield Farm, Skipton Road, Cross Hills.

Stage 1: Settlement Level Analysis (Sustainability Appraisal)

Site reference, name/address & area	1	2	3	4	5	6	7	8	9	10	11	12	13	14	15	16	17	18	19	20	Summary of Issues and Recommendations	Mitigation and Recommendations
Crosshills and Glusburn																						
SC037 (a) Land at Ashfield Farm, Skipton Road, Cross Hills 13.06 ha.	0	0	0	0	0	+	0	+		-	-	0	0	-	+	0	+	0	+		Level 3: Include in pool of sites. The site boundary excludes areas of Flood Zone 2 and 3a but has a small area at risk of surface water flooding around the existing farm buildings. Access is acceptable onto Skipton Road. The site is on the edge of the settlement on brownfield land.	2, 7, 9

Stage 2: District Level Analysis

(I) Viability of Affordable Housing Provision

A	The site is likely to deliver 11 or more dwellings (irrespective of being in a designated rural area or not). Affordable housing on site is obtained.	Yes
В.		
C.	The site is unlikely to deliver affordable housing (either less than 11 dwellings is likely and the site is not in a designated rural area, or less than six dwellings is likely in a designated rural area).	

(II) Site Proximity to Designated Landscape Features

A.	Site is likely to have potential to harm the special qualities of the designated landscapes of the YDNP or the AONB, and any harm cannot be mitigated against.	No
В.	The location of the site in the context of the settlement (i.e. north-west, central, south-east, etc.; this gives an indication of relative proximity to YDNP or AONB, whichever is the nearest).	East

(III) Site Proximity to Designated Natural Environment Features

,	A. Site is likely to have potential to harm the special qualities of the designated landscapes of the SPA, SAC or Ramsar, and any harm cannot be mitigated against.	No
ı	B. The location of the site in the context of the settlement (i.e. north-west, central, south-east, etc.; this gives an indication of relative proximity to a SPA, SAC or Ramsar, whichever is the nearest).	East

(IV) Site Position in relation to Health & Safety Executive (HSE) Zone

А. Т	The site lies in the outer Health & Safety Executive zone, or not in an HSE zone.	Yes
В. Т	The site lies in the Health & Safety Executive middle zone.	
C. 1	The site lies in the Health & Safety Executive inner zone.	

Result: The site passes all four District Level Analyses. After a comparison with other Pool of Site options in Crosshills and Glusburn, the site is considered suitable as one of the **Preferred Sites** in this settlement.

Narrative of Site Analysis

Site SC037(a) has numerous positive aspects which have determined the site's selection as a Preferred Site. The site is situated just out of the centre of Crosshills and Glusburn's built up area, but is located on Skipton Road – one of the main roads running through Crosshills. This allows easier access to the town's services, hence improving connectivity and reducing the need for travel. The site can gain access from Skipton Road. The site has been used previously as farm buildings, and therefore it is a brownfield site which is suitable for development and preferable over a greenfield site.

SC037(a) is a reduced site, consisting 0.79ha of the site area originally submitted to the Council and included in the SHLAA database as SC037. Site SC037(a) represents the usable area of SC037, removing the land within Flood Zones 2 and 3.

Glusburn and Crosshills is the lead provider of any cumulative pressures in terms of recreation and traffic impacts in South Craven. Possible green infrastructure links should be investigated here, in additional to emphasising alternative local green space opportunities in terms of Policy INF3 and otherwise. Glusburn & Cross Hills has the fourth largest development allocation amongst the Craven settlements and this, combined with its relative proximity to the South Pennines SAC & SPA, means any development must be carefully considered. However, the proposals at Ashfield Farm are utilising an existing built up brownfield site and the site is not with the 2.25km buffer zone of the SAC & SPA.

Net Developable Area: 0.79 hectares (part of the available SHLAA site).

Number of Dwellings Generated: Twenty five dwellings (0.79 hectares x 32 dwellings per hectare).

Development Principles:

• The site is in a prominent location. Development proposals will be carefully and sensitively designed to minimise visual impact on the character and appearance of the area, and include measures to minimise impacts on air quality, noise and light pollution.

- The site has very good accessibility to key services and public transport. Proposals for development will therefore maximise the opportunities for future occupiers to walk or cycle to most key services rather than using a private vehicle;
- Access to the site is to be gained from Skipton Road.
- Development proposals for this site must accord with local plan policies H2, INF3 and INF6 (which set out requirements for contributions towards affordable housing, education provision and sport, open space and recreation facilities) and all other relevant local plan policies.

Settlement Name: Crosshills and Glusburn

Site Number and Address: SC085; Land at Malsis, Glusburn.

Stage 1: Settlement Level Analysis (Sustainability Appraisal)

Site reference, name/address & area	1	2	3	4	5	6	7	8	9	10	11	12	13	14	15	16	17	18	19	20	Summary of Issues and Recommendations	Mitigation and Recommendations
Crosshills and Glusburn																					Level 3: Include in pool of sites. This site combines	
SC085 Land at Malsis, Glusburn 12.66 ha.	0	0	+	+	+	+	0	+	+	0	+	+	0	-	+	0	0	0	+		the previous SC058, SC059, SC060 and SC065 sites, and is on the edge of a settlement. The site was previously in use as an independent preparatory school and pre-prep, therefore, the part of the site occupied by the school is brownfield. the school is now closed and the buildings, many of which are listed, are currently vacant. The site has a number of designated heritage assets of high heritage significance as identified within the Heritage Impact Assessment 2016. Conversion of the historic buildings has potential to deliver large beneficial impacts on the designated heritage assets of high heritage significance at the site, and prevent them falling into disrepair through prolonged vacancy. New development in the grounds would have to be carefully considered to prevent adverse impacts on the designated heritage assets. The north of the site is slightly within Flood Zones 2 and 3a. A small portion of the site to the north and then a portion to the east does have a 100 year extent of surface water flooding. Access to the site can be gained from	2, 3, 4, 5a, 5b, 7, 8, 9



Result: Site performs satisfactorily in the Sustainability Analysis. The site is deemed sustainable in order to enter the **Pool of Sites** (with mitigation measures and recommendations). The site is a candidate for the Preferred Sites list for Crosshills and Glusburn, subject to Stage 2 analysis below, and also a possible comparison of the site's merits with other sustainable sites in Crosshills and Glusburn if a surplus of sites exists.

Stage 2: District Level Analysis

(I) Viability of Affordable Housing Provision

A.	The site is likely to deliver 11 or more dwellings (irrespective of being in a designated rural area or not). Affordable housing on site is	Yes
	obtained.	
В.	The site is in a designated rural area, and is likely to deliver 6 or more dwellings. A financial contribution towards affordable housing is obtained.	
C.	The site is unlikely to deliver affordable housing (either less than 11 dwellings is likely and the site is not in a designated rural area, or less than six dwellings is likely in a designated rural area).	

(II) Site Proximity to Designated Landscape Features

A	. Site is likely to have potential to harm the special qualities of the designated landscapes of the YDNP or the AONB, and any harm	No
	cannot be mitigated against.	

B. The location of the site in the context of the settlement (i.e. north-west, central, south-east, etc.; this gives an indication of relative proximity to YDNP or AONB, whichever is the nearest).

(III) Site Proximity to Designated Natural Environment Features

,	A. Site is likely to have potential to harm the special qualities of the designated landscapes of the SPA, SAC or Ramsar, and any harm cannot be mitigated against.	No
E	B. The location of the site in the context of the settlement (i.e. north-west, central, south-east, etc.; this gives an indication of relative proximity to a SPA, SAC or Ramsar, whichever is the nearest).	West

(IV) Site Position in relation to Health & Safety Executive (HSE) Zone

	A. The site lies in the outer Health & Safety Executive zone, or not in an HSE zone.	Yes
ſ	B. The site lies in the Health & Safety Executive middle zone.	
ſ	C. The site lies in the Health & Safety Executive inner zone.	

Result: The site passes all four of the District Level Analyses. After a comparison with other Pool of Site options in Crosshills and Glusburn, the site is considered suitable as one of the **Preferred Sites** in this settlement.

Narrative of Site Analysis

Site SC085 has numerous positive aspects which have determined the site's selection as a Preferred Site. The site is situated just out of the centre of Crosshills and Glusburn's built up area, but is connected to the western boundary of Glusburn and has good links from the site to the centre. The site has an existing, safe access with good sightlines available. The site was previously used as a preparatory school and is therefore a predominantly brownfield site which is suitable for development and preferable over the use of a greenfield site. The Council seek to allocate for heritage-led development to allow the conversion of the existing Grade II Listed buildings (as identified within the Heritage Impact Assessment 2016), with an element of new build housing to make the conversion viable. The new build aspect would create a minimum of 33 dwellings. This would have potential to deliver large beneficial impacts on

the designated heritage assets of high significance at the site, by allowing the buildings to be converted and preventing them from becoming derelict and neglected from prolonged vacancy.

The north of the site is slightly within Flood Zones 2 and 3a. A small portion of the site to the north and a further portion to the east do have a 100 year extent of surface water flooding.

Glusburn & Cross Hills has the fourth largest development allocation amongst the Craven settlements and this, combined with its relative proximity to the South Pennines SAC & SPA, means any development must be carefully considered. The site is within 2.5m of the South Pennines SPA/SAC, but the scale of development proposed is relatively small and, with the incorporation of suitable mitigation measures, will not impact significantly on the SPA/SAC. This settlement is the lead provider of any cumulative pressures in terms of recreation and traffic impacts in South Craven.

Historic England welcomes the re-occupation and repair of Malsis Hall and approve of the removal of the less significant 20th century additions to the buildings. The winding entrance towards the site is identified by Historic England as being significant, contributing strongly to the setting of the mansion and its architectural 'presence', being a feature that would have expressed the wealth and status of the original owners of the Hall. Therefore, housing proposals extending across the site to the north of the original main drive would harmfully urbanise its setting. There are potential archaeological concerns on the eastern part of the site, which has been identified by Historic England as being the most suitable location for new housing.

Green infrastructure is to be placed throughout the site. The current sports facilities are to stay as sports facilities as this area is a key part of the parkland setting of the hall. The existing sports facilities can be improved, however they should retain their previous degree of informality without re-grading. The sports facilities will be removed from the developable area of the site and allocated under policy INF3. 12.66 ha of the site area of the whole of the site submitted to the SHLAA database can be utilised.

Malsis Hall, the lodge and the gate piers and railings are all Grade II Listed Buildings. Historic England's listing for these are as follows:

'Malsis Hall, Glusburn – Mansion, built 1866 for James Lund, now a school with later additions. Ashlar with slate roof. Two storeys with a taller belvedere, irregularly composed into 12 bays on the entrance façade (1:3:1:3:1:3) which has a porte cochere. The south façade has 7 bays of which the last breaks forward. The detail is Italianate: pilaster strips at angles, rusticated below and panelled above, carry an entablature and a pierced arcaded parapet. The windows are mostly of 2-lights with cornices on consoles, round-headed to first floor but segmental below. The skyline is enlivened with urns and the belvedere tower, which is roughly central and has similar detail. Later additions include a War Memorial chapel with stained glass windows by John Piper. Interior not inspected'.

'Lodge at Malsis Hall – Lodge, circa 1866 (date of Malsis Hall)(qv). Ashlar with slate roof. Simple single-storey L-shaped building in the Italianate style. Plinth and modillion cornice, with rusticated pilaster strips at corners. The gables are treated as open pediments. Coupled round-headed windows with moulded archivolts, sashed with no glazing bars. Round-headed doorway. Two chimneys'.

'Gate piers and Railings at Malsis Hall – Gatepiers and railings forming a short screen, circa 1866, in front of Lodge to Malsis Hall (qv). Four square stone piers with alternating rustication, crowned by caps with segmental pediments of each side and (in the case of the 2 inner piers only) by carved floral sprays, joined by dwarf walls surmounted by simple railings'.

Net Developable Area: 12.66 hectares (part of the available SHLAA site).

Number of Dwellings Generated: Minimum of thirty three dwellings, density to be determined at the planning application stage with the agreement of Historic England.

Development Principles:

- The primary purpose of the allocation is to conserve the Grade II Listed Buildings on site: Malsis Hall, Lodge to Malsis Hall, Gate Piers and Railings. Heritage-led development through the conversion of Malsis School and the siting and design of development on the site will conserve the significance of heritage assets and their historic landscape settings;
- Ground work assessment will be required as part of the on-site works to investigate areas thought to be of archaeological significance;
- A Heritage Impact Assessment will be carried out and the proposed development will be to the satisfaction of Historic England;
- An Ecological Impact Assessment will be carried out and the proposed development will be to the satisfaction of Natural England. Any necessary biodiversity mitigation to be designed into the scheme;
- The site is within the 2.5km buffer zone of the South Penning Moors SPA/SAC. To relieve pressure on the SPA/SAP and to protect the parkland setting of the Grade II Listed Building, the site will include extensive areas of green infrastructure. A PROW will be created through the site to link to existing PROWs on Malsis Lane to the south and High Corn Mill to the north-east;
- Trees on the site to be retained under Area Tree Preservation Order reference (2343) 209 2013, to respect the existing setting of the listed building, and the attractive appearance of the site. New build housing will be well screened by planting of native tree species to retain the visual integrity of the parkland as far as possible.
- A Flood Risk Assessment is required as a fluvial and/or surface water hazard has been identified within part of the site area. Proposals for development on this site should incorporate Sustainable Urban Drainage Systems (SUDS), unless this is not possible or feasible;

- The site is in a prominent location. Development proposals should be carefully and sensitively designed to minimise visual impact on the character and appearance of the area, and include measures to minimise impacts on air quality, noise and light pollution.
- Access to the site is to be gained from Colne Road;
- Development proposals for this site must accord with local plan policies H2, INF3 and INF6 (which set out requirements for contributions towards affordable housing, education provision and sport, open space and recreation facilities) and all other relevant local plan policies.

Settlement Name: Ingleton

Site Number and Address: IN008; Highways Depot and adjoining land, Backgate.

Stage 1: Settlement Level Analysis (Sustainability Appraisal)

	Susta	ainab	ility A	Appra	isal C	Objec	tives															
Site reference,	1	2	3	4	5	6	7	8	9	10	11	12	13	14	15	16	17	18	19	20	Summary of Issues and	Mitigation and
name/address & area																					Recommendations	Recommendations
Ingleton																						
IN008; Highways Depot and adjoining land, Backgate; 1.273 ha.																					Planning Permission approved (45/2010/10758) for residential development on the site. Hence, site not to be taken forward.	

Settlement Name: Ingleton

Site Number and Address: IN009; North of Reid House, Low Demense Close.

Stage 1: Settlement Level Analysis (Sustainability Appraisal)

		-	-	-	-	-	-															
	Sust	ainab	ility /	Appra	isal C	Object	tives															
Site reference,	1	2	3	4	5	6	7	8	9	10	11	12	13	14	15	16	17	18	19	20	Summary of Issues and	Mitigation and
name/address & area																					Recommendations	Recommendations
Ingleton																						
IN009; North of Reid House, Low Demesne Close; 0.3 ha.																					Planning Permission approved (45/2014/14538) for residential development on the site. Hence, site not to be taken forward.	

Settlement Name: Ingleton

Site Number and Address: IN012; Garage site off Burnmoor Crescent.

Stage 1: Settlement Level Analysis (Sustainability Appraisal)

							-															
	Sust	ainat	ility /	Appra	isal C)bject	ives															
Site reference,	1	2	3	4	5	6	7	8	9	10	11	12	13	14	15	16	17	18	19	20	Summary of Issues and	Mitigation and
name/address & area																					Recommendations	Recommendations
Ingleton																						
IN012; Garage Site off Bummoor Crescent; 0.14 ha.																					Planning Permission approved (45/2014/14334) for residential development on the site. Hence, site not to be taken forward.	

Settlement Name: Ingleton

Site Number and Address: IN015; Corner of Main Street and Laundry Lane.

Stage 1: Settlement Level Analysis (Sustainability Appraisal)

	Susta	ainab	ility A	Appra	isal C	Object	tives															
Site reference,	1	2	3	4	5	6	7	8	9	10	11	12	13	14	15	16	17	18	19	20	Summary of Issues and	Mitigation and
name/address & area																					Recommendations	Recommendations
Ingleton																						
IN015; Corner of Main Street and Laundry Lane; 0.537 ha.																					Planning Permission approved (45/2016/17387) for residential development on the site. Hence, site not to be taken forward.	

Settlement Name: Ingleton

Site Number and Address: IN033; Rear of Bower Cottages and Panwell, Back Gate.

Stage 1: Settlement Level Analysis (Sustainability Appraisal)

	Susta	ainab	ility A	Appra	isal C	Obiect	tives															
Site reference,	1	2	3	4	5	6	7	8	9	10	11	12	13	14	15	16	17	18	19	20	Summary of Issues and	Mitigation and
name/address & area																					Recommendations	Recommendations
Ingleton																						
IN033; Rear of Bower Cottages and Panwell, Back Gate; 0.223 ha.																					Planning Permission approved (45/2015/15978) for residential development on the site. Hence, site not to be taken forward.	

Settlement Name: Ingleton

Site Number and Address: IN034; Moorgarth Hall.

Stage 1: Settlement Level Analysis (Sustainability Appraisal)

	Sust	ainab	ility A	Appra	isal C	Object	ives															
Site reference,	1	2	3	4	5	6	7	8	9	10	11	12	13	14	15	16	17	18	19	20	Summary of Issues and	Mitigation and
name/address & area																					Recommendations	Recommendations
Ingleton																						
IN034; Moorgarth Hall; 0.78 ha.																					Stage 1: The site is not located within, adjoining or adjacent to a principal town, key service centre, local service centre or service village identified in the local plan settlement hierarchy.	

Result: Site does not move past a Level 1 acknowledgement, and the site is not suitable to undergo a Sustainability Analysis. The site is located outside the existing settlement's built up area.

Settlement Name: Ingleton

Site Number and Address: IN040; Land adjacent to Stonecourt, Tatterthorn Lane.

Stage 1: Settlement Level Analysis (Sustainability Appraisal)

				-																		
	Sust	ainab	ility /	Appra	isal C	Object	tives															
Site reference,	1	2	3	4	5	6	7	8	9	10	11	12	13	14	15	16	17	18	19	20	Summary of Issues and	Mitigation and
name/address & area																					Recommendations	Recommendations
Ingleton																						
IN040; Land adjacent to Stonecourt, Tatterthorn Lane; 0.308 ha.																					Stage 1: The site is not located within, adjoining or adjacent to a principal town, key service centre, local service centre or service village identified in the local plan settlement hierarchy.	

Result: Site does not move past a Level 1 acknowledgement, and the site is not suitable to undergo a Sustainability Analysis. The site is located outside the existing settlement's built up area.

Settlement Name: Ingleton

Site Number and Address: IN041; Land adjacent to Bentham Road.

Stage 1: Settlement Level Analysis (Sustainability Appraisal)

	Susta	ainab	ility /	Appra	isal C	Object	tives															
Site reference,	1	2	3	4	5	6	7	8	9	10	11	12	13	14	15	16	17	18	19	20	Summary of Issues and	Mitigation and
name/address & area																					Recommendations	Recommendations
Ingleton																						
IN041; Land adjacent to Bentham Road; 1.038 ha.)																				Stage 1: The site is not located within, adjoining or adjacent to a principal town, key service centre, local service centre or service village identified in the local plan settlment hierarchy.	

Result: Site does not move past a Level 1 acknowledgement, and the site is not suitable to undergo a Sustainability Analysis. The site is located outside the existing settlement's built up area.

Settlement Name: Ingleton

Site Number and Address: IN043; Land adjacent to Clarrick Terrace, north of Bentham Road.

Stage 1: Settlement Level Analysis (Sustainability Appraisal)

	Sust	ainab	oility /	Appra	isal C	Object	tives															
Site reference,	1	2	3	4	5	6	7	8	9	10	11	12	13	14	15	16	17	18	19	20	Summary of Issues and	Mitigation and
name/address & area																					Recommendations	Recommendations
Ingleton																						
IN043; Land adjacent to Clarrick Terrace, north of Bentham Road; 0.099 ha																					Stage 1: Site is below 0.1 hectares in size and is not capable of accommodating at least 5 dwellings.	

Result: Site does not move past a Level 1 acknowledgement, and the site is not suitable to undergo a Sustainability Analysis. The site is below 0.1 hectares in size and is not capable of accommodating at least five dwellings.

Settlement Name: Ingleton

Site Number and Address: IN044; Former Garage, Laundry Lane/New Road.

Stage 1: Settlement Level Analysis (Sustainability Appraisal)

	Sust	ainab	ility /	Appra	isal C	Object	tives															
Site reference,	1	2	3	4	5	6	7	8	9	10	11	12	13	14	15	16	17	18	19	20	Summary of Issues and	Mitigation and
name/address & area																					Recommendations	Recommendations
Ingleton																						
IN044; Former Garage, Laundry Lane/New Road; 0.085 ha.																					Stage 1: Site is below 0.1 hectares in size and is not capable of accommodating at least 5 dwellings.	

Result: Site does not move past a Level 1 acknowledgement, and the site is not suitable to undergo a Sustainability Analysis. The site is below 0.1 hectares in size and is not capable of accommodating at least five dwellings.

Settlement Name: Ingleton

Site Number and Address: IN048; Fields to south of industrial estate (off New Road) and north of Tatterthorn Lane.

Stage 1: Settlement Level Analysis (Sustainability Appraisal)

	Sust	ainab	ility A	Appra	isal C	Object	ives															
Site reference,	1	2	3	4	5	6	7	8	9	10	11	12	13	14	15	16	17	18	19	20	Summary of Issues and	Mitigation and
name/address & area																					Recommendations	Recommendations
Ingleton																						
				_						_												
IN048; Fields to south of industrial estate (off New Road) and north of Tatterthorn Lane; 9.679 ha.																					Stage 1: The site is not located within, adjoining or adjacent to a principal town, key service centre, local service centre or service village identified in the local plan settlment hierarchy.	

Result: Site does not move past a Level 1 acknowledgement, and the site is not suitable to undergo a Sustainability Analysis. The site is below 0.1 hectares in size and is not capable of accommodating at least five dwellings.

Settlement Name: Ingleton

Site Number and Address: IN050; Land bounded by the A65 and Raber Top Lane.

Stage 1: Settlement Level Analysis (Sustainability Appraisal)

	Sust	ainab	ility A	Appra	isal C	bject	ives															
Site reference,	1	2	3	4	5	6	7	8	9	10	11	12	13	14	15	16	17	18	19	20	Summary of Issues and	Mitigation and
name/address & area																					Recommendations	Recommendations
Ingleton																						
IN050; Land bounded by the A65 and Raber Top Lane; 0.491 ha.																					Planning Permission (26/2015/15886) approved for residential development on this site.	

Settlement Name: Ingleton

Site Number and Address: IN016; Between Laundry Lane and New Road.

Stage 1: Settlement Level Analysis (Sustainability Appraisal)

	Sust	ainab	ility /	Appra	isal (Objec	tives															
Site reference,	1	2	3	4	5	6	7	8	9	10	11	12	13	14	15	16	17	18	19	20	Summary of Issues and	Mitigation and
name/address & area																					Recommendations	Recommendations
Ingleton																						
	_					•										•			-	•		-
IN016; Between Laundry Lane and New Road; 0.82 ha.	0	0	+	+	+	+	0	+	-	0	0	0	0	0	+	+	+	0	+		Level 3 (Pass): The southern and central areas of the site are in FRZ3 and there is a medium to high surface water risk in the southern end of the site. A flood risk assessment would be required.	2, 5b

Result: Site performs satisfactorily in the Sustainability Analysis. The site is deemed sustainable in order to enter the **Pool of Sites** (with mitigation measures and recommendations). The site is a candidate for the Preferred Sites list for Ingleton, subject to Stage 2 analysis below, and also a possible comparison of the site's merits with other sustainable sites in Ingleton if a surplus of sites exists.

Stage 2: District Level Analysis

(I) Viability of Affordable Housing Provision

A.	The site is likely to deliver 11 or more dwellings (irrespective of being in a designated rural area or not). Affordable housing on site is	
	obtained.	
B.	The site is in a designated rural area, and is likely to deliver 6 or more dwellings. A financial contribution towards affordable housing is	Yes

obtained.	
C. The site is unlikely to deliver affordable housing (either less than 11 dwellings is likely and the site is not in a designated rural area, or	
less than six dwellings is likely in a designated rural area).	

(II) Site Proximity to Designated Landscape Features

A.	Site is likely to have potential to harm the special qualities of the designated landscapes of the YDNP or the AONB, and any harm	No	l
	cannot be mitigated against.		
В.	The location of the site in the context of the settlement (i.e. north-west, central, south-east, etc.; this gives an indication of relative	central	
	proximity to YDNP or AONB, whichever is the nearest).		ı

(III) Site Proximity to Designated Natural Environment Features

	A.	Site is likely to have potential to harm the special qualities of the designated landscapes of the SPA, SAC or Ramsar, and any harm	No	
		cannot be mitigated against.		
L				
	В.	The location of the site in the context of the settlement (i.e. north-west, central, south-east, etc.; this gives an indication of relative	central	
		proximity to a SPA, SAC or Ramsar, whichever is the nearest).		

(IV) Site Position in relation to Health & Safety Executive (HSE) Zone

A. The site lies in the outer Health & Safety Executive zone, or not in an HSE zone.	Yes
B. The site lies in the Health & Safety Executive middle zone.	
C. The site lies in the Health & Safety Executive inner zone.	

Result: The site passes all four District Level Analyses. After a comparison with other Pool of Site options in Ingleton, the site is considered not suitable as one of the **Preferred Sites** in this settlement, due to its relatively considerable flood risk.

Settlement Name: Ingleton

Site Number and Address: IN022; Adjacent to southern edge of industrial estate, off New Road.

Stage 1: Settlement Level Analysis (Sustainability Appraisal)

	Sust	ainab	ility /	Appra	isal C	Object	ives																
Site reference,	1	2	3	4	5	6	7	8	9	10	11	12	13	14	15	16	17	18	19	9	20	Summary of Issues and	Mitigation and
name/address & area																						Recommendations	Recommendations
Ingleton																							
IN022; Adjacent to southern edge of industrial estate, off New Road; 3.004 ha.	0	0	+	+	+	+	0	-	-	+	0	0	0	-	+	+	+	0	+	4	+	Level 2: The majority of the site is in FRZ1, but it is recommended that any future development be concentrated on the eastern area of the site as large areas of the western section are in FRZ2. There is a medium to high surface water risk on parts of the site. The site does not have a connection to an adopted highway.	2, 5b

Result: Site does not perform satisfactorily in the Sustainability Analysis, and it is not deemed sustainable in order to enter the **Pool of Sites**. The site does not have a connection to an adopted highway.

Settlement Name: Ingleton

Site Number and Address: IN031; Fields on east side of Bentham Road.

Stage 1: Settlement Level Analysis (Sustainability Appraisal)

	Sust	ainat	oility /	Appra	isal C	Obiec	tives															
Site reference,	1	2	3	4	5	6	7	8	9	10	11	12	13	14	15	16	17	18	19	20	Summary of Issues and	Mitigation and
name/address & area																					Recommendations	Recommendations
Ingleton																						
																						-
IN031; Fields on east side of Bentham Road; 3.015 ha.	0	0	+	+	+	+	0	+		-	-	0	0	-	+	-	+	0	+		Level 2: The majority of the site is in FRZ3, making it difficult to establish any coherent areas for potential development.	

Result: Site does not perform satisfactorily in the Sustainability Analysis, and it is not deemed sustainable in order to enter the **Pool of Sites**. The majority of the site is in FRZ3, making it difficult to establish any coherent areas for potential development.

Settlement Name: Ingleton

Site Number and Address: IN037; Holme Head House.

Stage 1: Settlement Level Analysis (Sustainability Appraisal)

	Sust	tainal	oility	Appra	isal (Object	tives															
Site reference,	1	2	3	4	5	6	7	8	9	10	11	12	13	14	15	16	17	18	19	20	Summary of Issues and M	Mitigation and
name/address & area																					Recommendations Recommendations	commendations
Ingleton																						
IN037; Holme Head House; 0.369 ha.	0	0	+	+	0	+	0	-	0	0	0	-	0	0	-	+	+	0	+	+	Level 2: The site is situated at a key entrance to Ingleton and it has an existing large house of character. The site entrance is located near a hazardous bend on Holme Head Farm Road. There is a medium risk of surface water flooding in the centre and south of the site.	

Result: Site does not perform satisfactorily in the Sustainability Analysis, and it is not deemed sustainable in order to enter the **Pool of Sites**. A potential access is located near a hazardous bend on Holme Head Farm Road.

Settlement Name: Ingleton

Site Number and Address: IN045; Land adjoining Pit Yard House, New Road.

Stage 1: Settlement Level Analysis (Sustainability Appraisal)

	Sust	ainak	oility A	Appra	isal (Objec	tives															
Site reference,	1	2	3	4	5	6	7	8	9	10	11	12	13	14	15	16	17	18	19	20	Summary of Issues and	Mitigation and
name/address & area																					Recommendations	Recommendations
Ingleton																						
																					-	-
IN045; Land adjoining Pit Yard House, New Road; 0.212 ha.	0	0	+	+	+	+	0	+	-	+	0	0	0	0	+	+	+	0	+	+	Level 2: This site offers a good regeneration opportunity. Possible intensification of the site may be considered in terms of higher density. However, there is a widespread flood risk on the site.	

Result: Site does not perform satisfactorily in the Sustainability Analysis, and it is not deemed sustainable in order to enter the **Pool of Sites**. There is widespread flood risk on the site.

Settlement Name: Ingleton

Site Number and Address: IN046; Scrap Road, New Road.

Stage 1: Settlement Level Analysis (Sustainability Appraisal)

	Sust	tainab	oility .	Appra	isal (Object	tives															
Site reference,	1	2	3	4	5	6	7	8	9	10	11	12	13	14	15	16	17	18	19	20	Summary of Issues and	Mitigation and
name/address & area																					Recommendations	Recommendations
Ingleton																						
IN046; Scrap Road, New Road; 0.469 ha.	0	0	+	+	+	+	0	_	-	+	0	0	0	0	+	+	+	0	+	+	Level 2: This site offers a good regeneration opportunity. Possible intensification of the site may be considered in terms of higher density. However, there is a widespread flood risk on the site. The access is too close to the junction, and further down the site, there is no connection to the adopted highway.	

Result: Site does not perform satisfactorily in the Sustainability Analysis, and it is not deemed sustainable in order to enter the **Pool of Sites**. There is widespread flood risk on the site. The potential access is too close to the junction, and further down the site, there is no connection to the adopted highway.

Settlement Name: Ingleton

Site Number and Address: IN006; CDC Car Park, Backgate.

Stage 1: Settlement Level Analysis (Sustainability Appraisal)

	Sust	ainal	oility .	Appra	isal C	bject	ives															
Site reference,	1	2	3	4	5	6	7	8	9	10	11	12	13	14	15	16	17	18	19	20	Summary of Issues and	Mitigation and
name/address & area																					Recommendations	Recommendations
Ingleton																						
IN006; CDC Car Park, Backgate; 0.179 ha.	0	0	+	+	+	+	0	++	0	0	0	-	0	0	+	+	+	0	+	+	Level 3 (Pass): The majority of the site is in FRZ1. There is a medium level surface water risk. The site is in the Conservation Area. There is an existing, suitable access.	5b

Result: Site performs satisfactorily in the Sustainability Analysis. The site is deemed sustainable in order to enter the **Pool of Sites** (with mitigation measures and recommendations). The site is a candidate for the Preferred Sites list for Ingleton, subject to Stage 2 analysis below, and also a possible comparison of the site's merits with other sustainable sites in Ingleton if a surplus of sites exists.

Stage 2: District Level Analysis

(I) Viability of Affordable Housing Provision

A.	The site is likely to deliver 11 or more dwellings (irrespective of being in a designated rural area or not). Affordable housing on site is	
	obtained.	
B.	The site is in a designated rural area, and is likely to deliver 6 or more dwellings. A financial contribution towards affordable housing is	Yes
	obtained.	

- C. The site is unlikely to deliver affordable housing (either less than 11 dwellings is likely and the site is not in a designated rural area, or less than six dwellings is likely in a designated rural area).
- (II) Site Proximity to Designated Landscape Features
- A. Site is likely to have potential to harm the special qualities of the designated landscapes of the YDNP or the AONB, and any harm cannot be mitigated against.

 B. The location of the site in the context of the settlement (i.e. north-west, central, south-east, etc.; this gives an indication of relative proximity to YDNP or AONB, whichever is the nearest).
 - (III) Site Proximity to Designated Natural Environment Features
- A. Site is likely to have potential to harm the special qualities of the designated landscapes of the SPA, SAC or Ramsar, and any harm cannot be mitigated against.

 B. The location of the site in the context of the settlement (i.e. north-west, central, south-east, etc.; this gives an indication of relative proximity to a SPA, SAC or Ramsar, whichever is the nearest).
 - (IV) Site Position in relation to Health & Safety Executive (HSE) Zone

A. The site lies in the outer Health & Safety Executive zone, or not in an HSE zone.	Yes
B. The site lies in the Health & Safety Executive middle zone.	
C. The site lies in the Health & Safety Executive inner zone.	

Result: The site passes all four District Level Analyses. After a comparison with other Pool of Site options in Ingleton, the site is considered suitable as one of the **Preferred Sites** in this settlement.

Narrative of Site Analysis

Site IN006 has numerous positive aspects which have determined the site's selection as a Preferred Site. The site is situated in the centre of Ingleton's built up area, which allows easier access to the town's services, and hence improving connectivity and reducing the need for travel. The site has an existing, safe access with good sightlines available. The site has been used previously as a car park, and therefore it is a brownfield site which is suitable for development. As the site is in the central area of the existing built up settlement, it also performs favourably regarding a likely low level of potential impact on the nearby National Park boundary. The site is also not in the north or north-east of the settlement, closest to the National Park's boundary.

There may be areas of archaeological significance beneath the site, which subject to the outcomes of site investigations, may possibly reduce the site's area or instead require other suitable mitigation measures. Otherwise, the whole of the site area submitted to the SHLAA database can be utilised.

Net Developable Area: 0.179 hectares (all of available SHLAA site).

Number of Dwellings Generated: Six dwellings (0.179 hectares x 32 dwellings per hectare).

Expected Delivery Timeframe: One to five years from Local Plan adoption.

Development Principles:

- Siting and design of development on the site to conserve the significance of heritage assets (conservation area and listed buildings) on the site and their settings;
- A Flood Risk Assessment is required, as a fluvial and/or surface water hazard has been identified within part of the site area. Proposals for development on this site should incorporate Sustainable Urban Drainage Systems (SUDS), unless this is not possible or feasible;
- The site is in a prominent location. Development proposals should be carefully and sensitively designed to minimise visual impact on the character and appearance of the area, and include measures to minimise impacts on air quality, noise and light pollution.
- · Access to the site is to be gained from Backgate;
- Development proposals on this site must accord with all relevant policies of the local plan.

Settlement Name: Ingleton

Site Number and Address: IN010; Caravan Park, north of River Greta.

Stage 1: Settlement Level Analysis (Sustainability Appraisal)

	Sust	ainal	oility	Appra	aisal (Object	tives															
Site reference,	1	2	3	4	5	6	7	8	9	10	11	12	13	14	15	16	17	18	19	20	Summary of Issues and	Mitigation and
name/address & area																					Recommendations	Recommendation
Ingleton																						
N010; Caravan Park, north of River Greta;).628 ha.	0	0	+	+	+	+	0	+	-	0	0	++	+	0	++	+	+	0	+	+	Level 3 (Pass): This is a good opportunity to improve the visual built character of Ingleton on a prominent site underneath the viaduct. There are areas of FRZ2 and FRZ3 on the site, and some areas of medium surface water flooding risk. Therefore a Flood Risk Assessment would be required for any future development.	2, 5a, 5b, 9

Result: Site performs satisfactorily in the Sustainability Analysis. The site is deemed sustainable in order to enter the **Pool of Sites** (with mitigation measures and recommendations). The site is a candidate for the Preferred Sites list for Ingleton, subject to Stage 2 analysis below, and also a possible comparison of the site's merits with other sustainable sites in Ingleton if a surplus of sites exists.

Stage 2: District Level Analysis

(I) Viability of Affordable Housing Provision

A. The site is likely to deliver 11 or more dwellings (irrespective of being in a designated rural area or not). Affordable housing on site is

	obtained.	
В.	The site is in a designated rural area, and is likely to deliver 6 or more dwellings. A financial contribution towards affordable housing is obtained.	
C.	The site is unlikely to deliver affordable housing (either less than 11 dwellings is likely and the site is not in a designated rural area, or less than six dwellings is likely in a designated rural area).	

(II) Site Proximity to Designated Landscape Features

	Site is likely to have potential to harm the special qualities of the designated landscapes of the YDNP or the AONB, and any harm cannot be mitigated against.	No
В.	The location of the site in the context of the settlement (i.e. north-west, central, south-east, etc.; this gives an indication of relative	west
	proximity to YDNP or AONB, whichever is the nearest).	

(III) Site Proximity to Designated Natural Environment Features

A.	Site is likely to have potential to harm the special qualities of the designated landscapes of the SPA, SAC or Ramsar, and any harm	No	
	cannot be mitigated against.		
В.	The location of the site in the context of the settlement (i.e. north-west, central, south-east, etc.; this gives an indication of relative	west	
	proximity to a SPA, SAC or Ramsar, whichever is the nearest).		

(IV) Site Position in relation to Health & Safety Executive (HSE) Zone

A. The site lies in the outer Health & Safety Executive zone, or not in an HSE zone.	Yes
B. The site lies in the Health & Safety Executive middle zone.	
C. The site lies in the Health & Safety Executive inner zone.	

Result: The site passes all four District Level Analyses. After a comparison with other Pool of Site options in Ingleton, the site is considered suitable as one of the **Preferred Sites** in this settlement.

Narrative of Site Analysis

Site IN010 is located within the built up area of the settlement, and this allows relatively easy access to the town's services, and hence improving connectivity and reducing the need for travel. This is a good opportunity to improve the visual built character of Ingleton on a prominent site underneath the viaduct.

Net Developable Area: 0.35 hectares.

Number of Dwellings Generated: 11 dwellings (0.35 hectares x 32 dwellings per hectare).

Expected Delivery Timeframe: One to five years from Local Plan adoption.

Development Principles:

- Siting and design of development on the site to conserve the significance of heritage assets (listed buildings and conservation area) on the site and their settings where appropriate;
- Opportunity to incorporate social infrastructure related to community parks and other green infrastructure;
- A Flood Risk Assessment is required, as a fluvial and/or surface water hazard has been identified within part of the site area. Proposals for development on this site should incorporate Sustainable Urban Drainage Systems (SUDS), unless this is not possible or feasible;
- The site is in a prominent location. Development proposals should be carefully and sensitively designed to minimise visual impact on the character and appearance of the area, and include measures to minimise impacts on air quality, noise and light pollution;
- Access to the site is to be gained from the B6255;
- Development proposals on this site must accord with all relevant policies of the local plan.

Settlement Name: Ingleton

Site Number and Address: IN028; Between Ingleborough Park Drive and Low Demense.

Stage 1: Settlement Level Analysis (Sustainability Appraisal)

	Sust	ainab	oility	Appra	aisal (Objec	tives															
Site reference,	1	2	3	4	5	6	7	8	9	10	11	12	13	14	15	16	17	18	19	20	Summary of Issues and	Mitigation and
name/address & area																					Recommendations	Recommendation
Ingleton																						
N028; Between ngleborough Park Drive and Low	0	0	+	+	+	+	0	+	-	-	-	-	-	-	+	+	+	0	+	+	Level 3 (Pass): The majority of the site is in FRZ1. There is medium and high flood risk in the southwest corner. There is an area of biodiversity and landscape character value in the western portion of the site. There are landscape heritage views that may need to be considered. It is a large site, and a	2, 3, 4, 5a, 5b

Result: Site performs satisfactorily in the Sustainability Analysis. The site is deemed sustainable in order to enter the **Pool of Sites** (with mitigation measures and recommendations). The site is a candidate for the Preferred Sites list for Ingleton, subject to Stage 2 analysis below, and also a possible comparison of the site's merits with other sustainable sites in Ingleton if a surplus of sites exists.

Stage 2: District Level Analysis

(I) Viability of Affordable Housing Provision

A. The site is likely to deliver 11 or more dwellings (irrespective of being in a designated rural area or not). Affordable housing on site is Yes

	obtained.	
	The site is in a designated rural area, and is likely to deliver 6 or more dwellings. A financial contribution towards affordable housing is obtained.	
C.	The site is unlikely to deliver affordable housing (either less than 11 dwellings is likely and the site is not in a designated rural area, or less than six dwellings is likely in a designated rural area).	

(II) Site Proximity to Designated Landscape Features

A.	Site is likely to have potential to harm the special qualities of the designated landscapes of the YDNP or the AONB, and any harm cannot be mitigated against.	No
В.	The location of the site in the context of the settlement (i.e. north-west, central, south-east, etc.; this gives an indication of relative	east
D.	proximity to YDNP or AONB, whichever is the nearest).	ea

(III) Site Proximity to Designated Natural Environment Features

A. Site is likely to have potential to harm the special qualities of the designated landscapes of the SPA, SAC or Ramsar, and any harn cannot be mitigated against.	No No
B. The location of the site in the context of the settlement (i.e. north-west, central, south-east, etc.; this gives an indication of relative proximity to a SPA, SAC or Ramsar, whichever is the nearest).	east

(IV) Site Position in relation to Health & Safety Executive (HSE) Zone

A. The site lies in the outer Health & Safety Executive zone, or not in an HSE zone.	Yes
B. The site lies in the Health & Safety Executive middle zone.	
C. The site lies in the Health & Safety Executive inner zone.	

Result: The site passes all four District Level Analyses. After a comparison with other Pool of Site options in Ingleton, the site is considered suitable as one of the **Preferred Sites** in this settlement.

Narrative of Site Analysis

The majority of the overall site is in FRZ1. There is medium and high flood risk in the southwest corner. There is an area of biodiversity and landscape character value in the western portion of the site. There are landscape heritage views that may need to be considered. It is a large site, and a selected subsection for development is deemed to be the most suitable option. Site access is subject to the resolution of a ransom strip, and hence it is deemed the site's development would likely to be in the long-term, and will be reviewed as necessary.

Net Developable Area: 0.9 hectares (a section of the available SHLAA site).

Number of Dwellings Generated: 29 dwellings (0.9 hectares x 32 dwellings per hectare).

Expected Delivery Timeframe: 11 to 15 years from Local Plan adoption.

Development Principles:

- Siting and design of development on the site to conserve the significance of heritage assets (listed buildings and conservation area) near the site and their settings;
- Opportunity to incorporate social infrastructure related to community parks and other green infrastructure;
- A Flood Risk Assessment is required, as a fluvial and/or surface water hazard has been identified within part of the site area. Proposals for development on this site should incorporate Sustainable Urban Drainage Systems (SUDS), unless this is not possible or feasible;
- There is a requirement for a Biodiversity Appraisal to assess the existing ecological conditions on the site. This is to be accompanied by a standardised Biodiversity Mitigation Plan (BMP) which must cover matters of both habitat and protected species, with the aim that negative effects on biodiversity are avoided or suitably offset, and enhancement effects are implemented;
- The site is in a prominent location and in close proximity to the National Park boundary. Development proposals should be carefully and sensitively designed to minimise visual impact on the character and appearance of the area, and include measures to minimise impacts on air quality, noise and light pollution;
- Access to the site is to be gained from Ingleborough Park Drive;
- Development proposals on this site must accord with all relevant policies of the local plan.

Settlement Name: Ingleton

Site Number and Address: IN029; East of New Village and south of Low Demense.

Stage 1: Settlement Level Analysis (Sustainability Appraisal)

	Sust	ainal	oility	Appra	aisal	Objec	tives															
Site reference,	1	2	3	4	5	6	7	8	9	10	11	12	13	14	15	16	17	18	19	20		Mitigation and
name/address & area																					Recommendations	Recommendations
Ingleton																						
IN029; East of New Village and south of Low Demense; 15.85 ha.	0	0	+	+	+	+	0	+	-	-	-	-	-	-	+	+	+	0	+	+	Level 3 (Pass): The majority of the site is in FRZ1, but FRZ3 in the southern section. There is a medium and high risk of surface water flooding in the southern area of the site. This area coincides with an area of high landscape character. It is a large site, and a selected sub-section for development may be the most suitable option.	2, 3, 4, 5b

Result: Site performs satisfactorily in the Sustainability Analysis. The site is deemed sustainable in order to enter the **Pool of Sites** (with mitigation measures and recommendations). The site is a candidate for the Preferred Sites list for Ingleton, subject to Stage 2 analysis below, and also a possible comparison of the site's merits with other sustainable sites in Ingleton if a surplus of sites exists.

Stage 2: District Level Analysis

(I) Viability of Affordable Housing Provision

A. The site is likely to deliver 11 or more dwellings (irrespective of being in a designated rural area or not). Affordable housing on site is obtained.

- B. The site is in a designated rural area, and is likely to deliver 6 or more dwellings. A financial contribution towards affordable housing is obtained.
 C. The site is unlikely to deliver affordable housing (either less than 11 dwellings is likely and the site is not in a designated rural area, or less than six dwellings is likely in a designated rural area).
 - (II) Site Proximity to Designated Landscape Features
- A. Site is likely to have potential to harm the special qualities of the designated landscapes of the YDNP or the AONB, and any harm cannot be mitigated against.

 B. The location of the site in the context of the settlement (i.e. north-west, central, south-east, etc.; this gives an indication of relative proximity to YDNP or AONB, whichever is the nearest).
 - (III) Site Proximity to Designated Natural Environment Features
- A. Site is likely to have potential to harm the special qualities of the designated landscapes of the SPA, SAC or Ramsar, and any harm cannot be mitigated against.

 B. The location of the site in the context of the settlement (i.e. north-west, central, south-east, etc.; this gives an indication of relative proximity to a SPA, SAC or Ramsar, whichever is the nearest).
 - (IV) Site Position in relation to Health & Safety Executive (HSE) Zone
- A. The site lies in the outer Health & Safety Executive zone, or not in an HSE zone.

 B. The site lies in the Health & Safety Executive middle zone.

 C. The site lies in the Health & Safety Executive inner zone.

Result: The site passes all four District Level Analyses. After a comparison with other Pool of Site options in Ingleton, the site is considered suitable as one of the **Preferred Sites** in this settlement.

Narrative of Site Analysis

The majority of the site is in FRZ1, but FRZ3 in the southern section. There is a medium and high risk of surface water flooding in the southern area of the site. This area coincides with an area of high landscape character. It is a large site, and a selected sub-section for development (southwest) is deemed to be the most suitable option. Development of the site would be likely to have a low impact on biodiversity value.

Net Developable Area: 1.115 hectares (a section of the available SHLAA site, with Green Infrastructure a further 0.081 ha).

Number of Dwellings Generated: 36 dwellings (1.115 hectares x 32 dwellings per hectare).

Expected Delivery Timeframe: Six to ten years from Local Plan adoption.

Development Principles:

- Siting and design of development on the site to conserve the significance of heritage assets (listed buildings and conservation area) near the site and their settings appropriate;
- Opportunity to incorporate social infrastructure related to community parks and other green infrastructure;
- A Flood Risk Assessment is required, as a fluvial and/or surface water hazard has been identified within part of the site area. Proposals for development on this site should incorporate Sustainable Urban Drainage Systems (SUDS), unless this is not possible or feasible;
- There is a requirement for a Biodiversity Appraisal to assess the existing ecological conditions on the site. This is to be accompanied by a standardised Biodiversity Mitigation Plan (BMP) which must cover matters of both habitat and protected species, with the aim that negative effects on biodiversity are avoided or suitably offset, and enhancement effects are implemented;
- The site is in a prominent location. Development proposals should be carefully and sensitively designed to minimise visual impact on the character and appearance of the area, and include measures to minimise impacts on air quality, noise and light pollution;
- Access to the site is to be gained Low Demesne;
- Development proposals on this site must accord with all relevant policies of the local plan.

Settlement Name: Ingleton

Site Number and Address: IN049; Former playing fields, Ingleton Middle School.

Stage 1: Settlement Level Analysis (Sustainability Appraisal)

	Sust	ainab	ility /	Appra	isal C	Object	tives															
Site reference,	1	2	3	4	5	6	7	8	9	10	11	12	13	14	15	16	17	18	19	20	Summary of Issues and	Mitigation and
name/address & area																					Recommendations	Recommendations
Ingleton																						
																					-	
IN049; Former playing fields, Ingleton Middle School; 0.653 ha.	0	0	+	+	-	+	0	+	0	+	0	0	0	0	+	+	+	0	+		Level 3 (Pass): The site consists of former playing fields. However, it would otherwise be a suitable town centre site for development. It may be a potential site for extra care units.	6

Result: Site performs satisfactorily in the Sustainability Analysis. The site is deemed sustainable in order to enter the **Pool of Sites** (with mitigation measures and recommendations). The site is a candidate for the Preferred Sites list for Ingleton, subject to Stage 2 analysis below, and also a possible comparison of the site's merits with other sustainable sites in Ingleton if a surplus of sites exists.

Stage 2: District Level Analysis

(I) Viability of Affordable Housing Provision

A.	The site is likely to deliver 11 or more dwellings (irrespective of being in a designated rural area or not). Affordable housing on site is obtained.	Yes
В.	The site is in a designated rural area, and is likely to deliver 6 or more dwellings. A financial contribution towards affordable housing is	

	obtained.	
Γ	C. The site is unlikely to deliver affordable housing (either less than 11 dwellings is likely and the site is not in a designated rural area, or	
	less than six dwellings is likely in a designated rural area).	

(II) Site Proximity to Designated Landscape Features

А	A. Site is likely to have potential to harm the special qualities of the designated landscapes of the YDNP or the AONB, and any harm cannot be mitigated against.	No
В	3. The location of the site in the context of the settlement (i.e. north-west, central, south-east, etc.; this gives an indication of relative	south
	proximity to YDNP or AONB, whichever is the nearest).	

(III) Site Proximity to Designated Natural Environment Features

Α.	. Site is likely to have potential to harm the special qualities of the designated landscapes of the SPA, SAC or Ramsar, and any harm cannot be mitigated against.	No
В.	. The location of the site in the context of the settlement (i.e. north-west, central, south-east, etc.; this gives an indication of relative	south
	proximity to a SPA, SAC or Ramsar, whichever is the nearest).	

(IV) Site Position in relation to Health & Safety Executive (HSE) Zone

A. The site lies in the outer Health & Safety Executive zone, or not in an HSE zone.	Yes
B. The site lies in the Health & Safety Executive middle zone.	
C. The site lies in the Health & Safety Executive inner zone.	

Result: The site passes all four District Level Analyses. After a comparison with other Pool of Site options in Ingleton, the site is considered suitable as one of the **Preferred Sites** in this settlement.

Narrative of Site Analysis

The site consists of former playing fields. However, it would otherwise be a suitable town centre site for development. It may be a potential site for extra care units. Development of the site would be likely to have a low impact on biodiversity value.

Net Developable Area: 0.653 hectares (a section of the available SHLAA site).

Number of Dwellings Generated: 21 dwellings (0.653 hectares x 32 dwellings per hectare).

Expected Delivery Timeframe: One to five years from Local Plan adoption.

Development Principles:

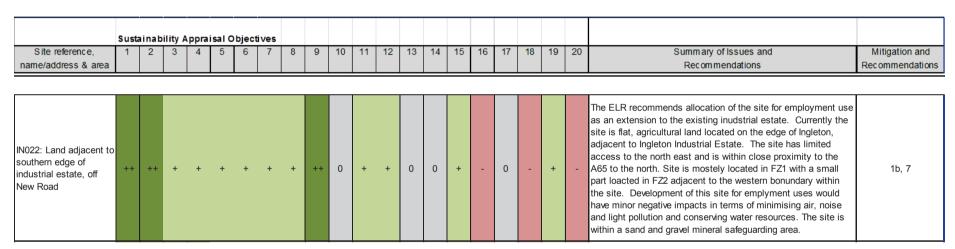
- Siting and design of development on the site to conserve the significance of heritage assets (listed buildings and conservation area) near the site and their settings;
- Opportunity to incorporate social infrastructure related to community parks and other green infrastructure;
- A Flood Risk Assessment is required, as a fluvial and/or surface water hazard has been identified within part of the site area. Proposals for development on this site should incorporate Sustainable Urban Drainage Systems (SUDS), unless this is not possible or feasible;
- The site is in a prominent location. Development proposals should be carefully and sensitively designed to minimise visual impact on the character and appearance of the area, and include measures to minimise impacts on air quality, noise and light pollution;
- Access to the site is to be gained from Laundry Lane.
- Development proposals on this site must accord with all relevant policies of the local plan.

Craven Local Plan: Employment Site Selection Process

Settlement Name: Ingleton

Site Number and Address: Land adjacent to southern edge of industrial estate, off New Road

Stage 1: Settlement Level Analysis (Sustainability Appraisal)



Result: Site performs satisfactorily in the Sustainability Analysis. The site is deemed sustainable in order to enter the **Pool of Sites** (with mitigation measures and recommendations). The site is a candidate for the Preferred Employment Sites list for Ingleton, subject to Stage 2 analysis below, and also a possible comparison of the site's merits with other sustainable sites in Ingleton if a surplus of sites exists.

Stage 2: District Level Analysis

(I) Site Proximity to Designated Landscape Features

A. Site is likely to have potential to harm the special qualities of the designated landscapes of the YDNP or the AONB, and any harm cannot be mitigated against.	No
B. The location of the site in the context of the settlement (i.e. north-west, central, south-east, etc.; this gives an indication of relative proximity to YDNP or AONB, whichever is the nearest).	South

(II) Site Proximity to Designated Natural Environment Features

A.	Site is likely to have potential to harm the special qualities of the designated landscapes of the SPA, SAC or Ramsar, and any harm	No
	cannot be mitigated against.	
В.	The location of the site in the context of the settlement (i.e. north-west, central, south-east, etc.; this gives an indication of relative	South
	proximity to a SPA, SAC or Ramsar, whichever is the nearest).	

(III) Site Position in relation to Health & Safety Executive (HSE) Zone

	A. The site lies in the outer Health & Safety Executive zone, or not in an HSE zone.	Yes
ſ	B. The site lies in the Health & Safety Executive middle zone.	
ſ	C. The site lies in the Health & Safety Executive inner zone.	

Result: The site passes all three District Level Analyses. After a comparison with other Pool of Site options in Ingleton, the site is considered suitable as a **Preferred Employment Site** in this settlement.

Narrative of Site Analysis

Site IN022 has numerous positive aspects which have determined the site's selection as a Preferred Site.

The ELR recommends allocation of this site for employment use as an extension to the existing industrial estate to the south of New Road, Ingleton. The site returns a mixture of positive, negative and neutral results in the analysis. The site is mostly located in FZ1 and is therefore at a very low risk of flooding

and has access to the north east and is close proximity to the A65. Development of the site for employment uses would have minor negative impacts in terms of minimising air, noise and light pollution and conserving water resources.

Net Developable Area: 1.147 hectares

Expected Delivery Timeframe: Short term, within the next 5 years.

Development Principles:

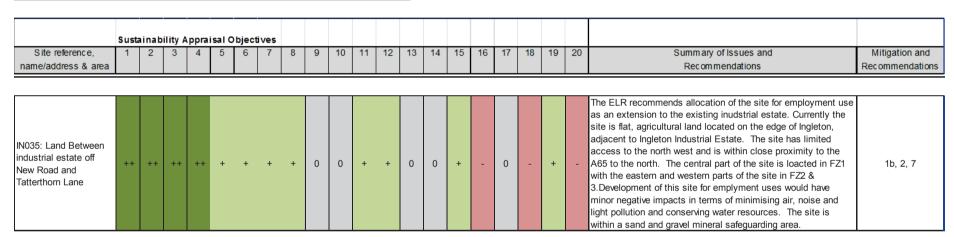
- The sites are allocated as an extension to the existing industrial estate to the south of New Road, Ingleton;
- A Flood Risk Assessment is required, as a fluvial and/or surface water hazard has been identified within part of the site area. Proposals for development on this site should incorporate Sustainable Urban Drainage Systems (SUDS), unless this is not possible or feasible;
- Air quality, noise pollution and/or light pollution measures to be addressed as far as possible in the design and layout of the scheme on the site;
- Access to the site is to be gained from Enter Lane and from the A65 via Warth Lane;
- Development proposals on this site must accord with all relevant policies of the local plan.

Craven Local Plan: Employment Site Selection Process

Settlement Name: Ingleton

Site Number and Address: Land Between industrial estate off New Road and Tatterthorn Lane

Stage 1: Settlement Level Analysis (Sustainability Appraisal)



Result: Site performs satisfactorily in the Sustainability Analysis. The site is deemed sustainable in order to enter the **Pool of Sites** (with mitigation measures and recommendations). The site is a candidate for the Preferred Employment Sites list for Ingleton, subject to Stage 2 analysis below, and also a possible comparison of the site's merits with other sustainable sites in Ingleton if a surplus of sites exists.

Stage 2: District Level Analysis

(I) Site Proximity to Designated Landscape Features

A. Site is likely to have potential to harm the special qualities of the designated landscapes of the YDNP or the AONB, and any harm cannot be mitigated against.	No
B. The location of the site in the context of the settlement (i.e. north-west, central, south-east, etc.; this gives an indication of relative proximity to YDNP or AONB, whichever is the nearest).	South

(II) Site Proximity to Designated Natural Environment Features

	Site is likely to have potential to harm the special qualities of the designated landscapes of the SPA, SAC or Ramsar, and any harm cannot be mitigated against.	No
В.	The location of the site in the context of the settlement (i.e. north-west, central, south-east, etc.; this gives an indication of relative proximity to a SPA, SAC or Ramsar, whichever is the nearest).	South

(III) Site Position in relation to Health & Safety Executive (HSE) Zone

	A. The site lies in the outer Health & Safety Executive zone, or not in an HSE zone.	Yes
ſ	B. The site lies in the Health & Safety Executive middle zone.	
ſ	C. The site lies in the Health & Safety Executive inner zone.	

Result: The site passes all three District Level Analyses. After a comparison with other Pool of Site options in Ingleton, the site is considered suitable as a **Preferred Employment Site** in this settlement.

Narrative of Site Analysis

Site IN035 has numerous positive aspects which have determined the site's selection as a Preferred Site.

The ELR recommends allocation of this site for employment use as an extension to the existing industrial estate to the south of New Road, Ingleton. The site returns a mixture of positive, negative and neutral results in the analysis. The site is located in FZ1, 2 & 3 and it is considered that development of this site for employment uses would have a neutral impact. The site has access to the north and is close to the A65. Development of the site for employment uses would have minor negative impacts in terms of minimising air, noise and light pollution and conserving water resources.

Net Developable Area: 2.489 hectares

Expected Delivery Timeframe: One to five years from Local Plan adoption

Development Principles:

- The sites are allocated as an extension to the existing industrial estate to the south of New Road, Ingleton;
- A Flood Risk Assessment is required, as a fluvial and/or surface water hazard has been identified within part of the site area. Proposals for development on this site should incorporate Sustainable Urban Drainage Systems (SUDS), unless this is not possible or feasible;
- Air quality, noise pollution and/or light pollution measures to be addressed as far as possible in the design and layout of the scheme on the site;
- Access to the site is to be gained from Enter Lane and from the A65 via Warth Lane;
- Development proposals on this site must accord with all relevant policies of the local plan.

Settlement Name: Gargrave

Site Number and Address: GA002; Garage site west of former police house.

Stage 1: Settlement Level Analysis (Sustainability Appraisal)

	Sust	ainab	ility /	Appra	isal C	bject	tives															
Site reference,	1	2	3	4	5	6	7	8	9	10	11	12	13	14	15	16	17	18	19	20	Summary of Issues and	Mitigation and
name/address & area																					Recommendations	Recommendations
Gargrave																						
GA002; Garage site to west of former police house; 0.14 ha.																					Planning Permission approved (30/2013/13368) for 6 dwellings on the site. Hence, site not to be taken forward.	3

Result: Site does not move past a Level 1 acknowledgement, and the site is not suitable to undergo a Sustainability Analysis. The site has planning permission.

Settlement Name: Gargrave

Site Number and Address: GA003; Land to east of West Street (bus depot site).

Stage 1: Settlement Level Analysis (Sustainability Appraisal)

	Sust	ainab	ility /	Appra	isal C	Object	tives															
Site reference,	1	2	3	4	5	6	7	8	9	10	11	12	13	14	15	16	17	18	19	20	Summary of Issues and	Mitigation and
name/address & area																					Recommendations	Recommendations
Gargrave																						
GA003; Land to east of West Street (bus depot site); 0.05 ha.																					Stage 1: Site is below 0.1 hectares in size and is not capable of accommodating at least 5 dwellings.	

Result: Site does not move past a Level 1 acknowledgement, and the site is not suitable to undergo a Sustainability Analysis. The site has an overall site size less than 0.1 hectares, and/or cannot accommodate five or more dwellings.

Settlement Name: Gargrave

Site Number and Address: GA019; Land at Marton Road.

Stage 1: Settlement Level Analysis (Sustainability Appraisal)

	Susta	ainab	ility A	Appra	isal C	Object	tives															
Site reference,	1	2	3	4	5	6	7	8	9	10	11	12	13	14	15	16	17	18	19	20	Summary of Issues and	Mitigation and
name/address & area																					Recommendations	Recommendations
Gargrave																						
GA019; Land at Marton Road; 1.85 ha.																					Stage 1: The site does not contain at least 0.1 hectares of land in FRZ1.	

Result: Site does not move past a Level 1 acknowledgement, and the site is not suitable to undergo a Sustainability Analysis. The site does not contain at least 0.1 hectares of land in FRZ1.

Settlement Name: Gargrave

Site Number and Address: GA020; West of primary school, east of Anchor Bridge.

Stage 1: Settlement Level Analysis (Sustainability Appraisal)

	Susta	ainab	ility /	Appra	isal O	bject	ives															
Site reference,	1	2	3	4	5	6	7	8	9	10	11	12	13	14	15	16	17	18	19	20	Summary of Issues and	Mitigation and
name/address & area																					Recommendations	Recommendations
Gargrave																						
GA020; West of primary school, east of Anchor Bridge; 0.93 ha.																					Planning Permission approved (30/2012/13201) for 29 dwellings on the site. Hence, site not to be taken forward.	

Result: Site does not move past a Level 1 acknowledgement, and the site is not suitable to undergo a Sustainability Analysis. The site does not contain at least 0.1 hectares of land in FRZ1.

Settlement Name: Gargrave

Site Number and Address: GA024; Allotments to the west of Airebank Terrace.

Stage 1: Settlement Level Analysis (Sustainability Appraisal)

	Susta	ainab	ility A	Appra	isal C	bject	ives															
Site reference,	1	2	3	4	5	6	7	8	9	10	11	12	13	14	15	16	17	18	19	20	Summary of Issues and	Mitigation and
name/address & area																					Recommendations	Recommendations
Gargrave																						
GA024; Allotments to the west of Airebank Terrace; 0.047 ha.																					Stage 1: Site is below 0.1 hectares in size and is not capable of accommodating at least 5 dwellings.	

Result: Site does not move past a Level 1 acknowledgement, and the site is not suitable to undergo a Sustainability Analysis. The site is below 0.1 hectares in size and is not capable of accommodating at least five dwellings.

Settlement Name: Gargrave

Site Number and Address: GA026; Garage site, off Smithy Croft Road.

Stage 1: Settlement Level Analysis (Sustainability Appraisal)

	Sust	ainab	ility A	Appra	isal C	Object	tives															
Site reference,	1	2	3	4	5	6	7	8	9	10	11	12	13	14	15	16	17	18	19	20	Summary of Issues and	Mitigation and
name/address & area																					Recommendations	Recommendations
Gargrave																						
GA026; Garage site, off Smithy Croft Road; 0.13 ha.																					Planning Permission approved (30/2013/13415) for 3 dwellings on the site. Hence, site not to be taken forward.	

Result: Site does not move past a Level 1 acknowledgement, and the site is not suitable to undergo a Sustainability Analysis. The site has planning permission.

Settlement Name: Gargrave

Site Number and Address: GA001; Former Highways Depot off Eshton Road.

Stage 1: Settlement Level Analysis (Sustainability Appraisal)

	Sust	ainal	oility /	Appra	isal C) bject	ives															
Site reference,	1	2	3	4	5	6	7	8	9	10	11	12	13	14	15	16	17	18	19	20	Summary of Issues and	Mitigation and
name/address & area																					Recommendations	Recommendations
Gargrave																						
GA001; Former Highways Depot off Eshton Road; 0.504 ha.	-	-	+	+	+	+	0	+	+	0	+	0	0	0	+	+	+	0	+	+	Level 2: Site has a currently active employment use at the time of assessment, and the site should continue as an employment use.	1a

Result: Site has a current active employment use at the time of assessment, and the site is not deemed sustainable in order to enter the **Pool of Sites**. The site is in active employment use and should continue as such.

Settlement Name: Gargrave

Site Number and Address: GA005, Between Church Street and Church Lane.

Stage 1: Settlement Level Analysis (Sustainability Appraisal)

	Sust	ainab	ility A	Appra	isal C	Object	ives															
Site reference, name/address & area	1	2	3	4	5	6	7	8	9	10	11	12	13	14	15	16	17	18	19	20	Summary of Issues and Recommendations	Mitigation and Recommendation
Gargrave																						
GA005; Between Church Street and Church Lane; 0.358 ha.	0	0	+	+	+	++	0		-	0	+	-	0	+	+ *	+	+	0	+	+	Level 2: FRZ2 is evident on the site, but most of the site is currently in FRZ1. Good connectivity to urban centre, but accesses may pose some difficulties. Potential for undesirable cumulative effects if all of the site developed, in terms of increasing traffic onto the already busy narrow roads of Church Lane and Pennine Way. This is a built area of Gargrave with its own urban characteristics within the Conservation Area. Access from Church Street is unacceptable due to no visibility to the north. Access from Church Lane is not acceptable because of poor visibility. Goffa Mill has a ransom strip.	5a, 5b

Result: Site does not perform to an adequate standard in the Sustainability Analysis, and the site is not deemed sustainable in order to enter the **Pool of Sites**. The access to the site seems to pose some safety difficulties, and there is potential for undesirable cumulative impacts if all the site is developed.

Settlement Name: Gargrave

Site Number and Address: GA010; Paddock at Knowles House.

Stage 1: Settlement Level Analysis (Sustainability Appraisal)

	Susta	ainab	ility A	Appra	isal C	bject	ives															
Site reference,	1	2	3	4	5	6	7	8	9	10	11	12	13	14	15	16	17	18	19	20	Summary of Issues and	Mitigation and
name/address & area																					Recommendations	Recommendations
Gargrave																						
GA010; Paddock at Knowles House; 0.222 ha.	0	0	+	+	+	+	0	1	+	-	+	0	0	+	+ *	0	+	0	+	+	Level 2: There is no existing access to the site, either from the site's northern boundary (existing dwellings) or the site's southern boundary (large expanse of agricultural land). The site is located on Grade 3 agricultural land.	

Result: Site does not perform to an adequate standard in the Sustainability Analysis, and the site is not deemed sustainable in order to enter the **Pool of Sites**. There is no existing access to the site.

Settlement Name: Gargrave

Site Number and Address: GA015; Systagenix Factory Site.

Stage 1: Settlement Level Analysis (Sustainability Appraisal)

	Sust	ainab	ility A	Appra	isal C	bject	ives															
Site reference,	1	2	3	4	5	6	7	8	9	10	11	12	13	14	15	16	17	18	19	20	Summary of Issues and	Mitigation and
name/address & area																					Recommendations	Recommendations
Gargrave																						
GA015; Systagenix Factory Site; 18.906 ha.	-	-	+	+	+	+	0	+	1	-	0	0	0	+	+	+	+	0	+	+	Level 2: FRZ3 in the vast majority of the site, with large areas throughout the site of medium and high surface water risk. The western portion of the site consists of Grade 3 agricultural land. The eastern part of the site may continue in employment use.	1a

Result: Site does not perform to an adequate standard in the Sustainability Analysis, and the site is not deemed sustainable in order to enter the **Pool of Sites**. Flood Risk 3 areas exist in large parts of the site. The eastern part of the site may continue in employment use.

Settlement Name: Gargrave

Site Number and Address: GA021; Gargrave House.

Stage 1: Settlement Level Analysis (Sustainability Appraisal)

	Susta	ainab	oility A	Appra	isal C	bject	ives															
Site reference,	1	2	3	4	5	6	7	8	9	10	11	12	13	14	15	16	17	18	19	20	Summary of Issues and	Mitigation and
name/address & area																					Recommendations	Recommendations
Gargrave																						
GA021; Gargrave House; 0.338 ha.	0	0	+	0	+	+	0	-	0	-	0	0	0	-	+	0	0	0	+	+	Level 2: A quite isolated site on the northwest of Gargrave. It has a difficult potential access very close to the intersection of where Mark House Lane meets Pennine Way on a corner, where there is also an adjoining private entrance to an existing residence. This is Grade 3 agricultural land.	

Result: Site does not perform to an adequate standard in the Sustainability Analysis, and the site is not deemed sustainable in order to enter the **Pool of Sites**. The access to the site seem to pose some safety difficulties, and it is a quite isolated site.

Settlement Name: Gargrave

Site Number and Address: GA025, Land north of Skipton Road, to east of cricket & football grounds.

Stage 1: Settlement Level Analysis (Sustainability Appraisal)

	Sust	ainab	ility A	Appra	isal C	bject	ives															
Site reference,	1	2	3	4	5	6	7	8	9	10	11	12	13	14	15	16	17	18	19	20	Summary of Issues and	Mitigation and
name/address & area																					Recommendations	Recommendations
Gargrave																						
GA025; Land north of Skipton Road, to east of cricket & football grounds; 2.083 ha.	0	0	+	+	0	+	0	+		-	•	0	0	-	+	0	0	0	+	+	Level 2: Visibility is acceptable for access purposes. The vast majority of this site is under FRZ2 or FRZ3 designations from EA mapping, and hence it does not seem to be suitable for a coherent on-site plan for residential development. It is a quite open site bordered by a scenic area of the canal to the north, which is not attached to any existing residential or employment development.	

Result: Site does not perform to an adequate standard in the Sustainability Analysis, and the site is not deemed sustainable in order to enter the **Pool of Sites**. The vast majority of the site is under Flood Risk 2 and 3 designations, from Environmental Agency mapping.

Settlement Name: Gargrave

Site Number and Address: GA012; Caravan Park and warehousing, Eshton Road.

Stage 1: Settlement Level Analysis (Sustainability Appraisal)

	Susta	ainab	ility /	Appra	isal C	Object	tives															
Site reference,	1	2	3	4	5	6	7	8	9	10	11	12	13	14	15	16	17	18	19	20	Summary of Issues and	Mitigation and
name/address & area																					Recommendations	Recommendations
Gargrave																						
GA012; Caravan Park and warehousing, Eshton Road; 1.125 ha.	+	+	+	+	+	+	0	+	-	0	++	0	0	+	+	+	+	0	+	+	Level 3 (pass): The majority of the site is in FRZ1, but areas of medium and high surface water flooding exist. This is a prominent location, with also a prominent building of good character on the southwest of the site area. Access to the site is considered acceptable.	1b, 2, 5b, 9

Result: Site performs satisfactorily in the Sustainability Analysis. The site is deemed sustainable in order to enter the **Pool of Sites**, with mitigation measures and recommendations. The site is a candidate for the Preferred Sites list for Gargrave, subject to Stage 2 analysis below, and also a possible comparison of the site's merits with other sustainable sites in Gargrave if a surplus of sites exists.

Stage 2: District Level Analysis

(I) Viability of Affordable Housing Provision

A. The site is likely to deliver 11 or more dwellings (irrespective of being in a designated rural area or not). Affordable housing on site is obtained.

- B. The site is in a designated rural area, and is likely to deliver 6 or more dwellings. A financial contribution towards affordable housing is obtained.
 C. The site is unlikely to deliver affordable housing (either less than 11 dwellings is likely and the site is not in a designated rural area, or less than six dwellings is likely in a designated rural area).
 - (II) Site Proximity to Designated Landscape Features
- A. Site is likely to have potential to harm the special qualities of the designated landscapes of the YDNP or the AONB, and any harm cannot be mitigated against.
 B. The location of the site in the context of the settlement (i.e. north-west, central, south-east, etc.; this gives an indication of relative proximity to YDNP or AONB, whichever is the nearest).
 - (III) Site Proximity to Designated Natural Environment Features
- A. Site is likely to have potential to harm the special qualities of the designated landscapes of the SPA, SAC or Ramsar, and any harm cannot be mitigated against.

 B. The location of the site in the context of the settlement (i.e. north-west, central, south-east, etc.; this gives an indication of relative proximity to a SPA, SAC or Ramsar, whichever is the nearest).
 - (IV) Site Position in relation to Health & Safety Executive (HSE) Zone
- A. The site lies in the outer Health & Safety Executive zone, or not in an HSE zone.

 B. The site lies in the Health & Safety Executive middle zone.

 C. The site lies in the Health & Safety Executive inner zone.

Result: The site passes all four District Level Analyses. After a comparison with other Pool of Site options in Gargrave, the site is not considered suitable as one of the **Preferred Sites** in this settlement after comparison with other available sites in the settlement. There is already one site which is potentially a site for Extra Care units in the northeast, closest to the National Park boundary (GA009), and it is preferable to transfer the preferred sites throughout the settlement.

Settlement Name: Gargrave

Site Number and Address: GA014; Land at Junction of Church Street and Marton Road.

Stage 1: Settlement Level Analysis (Sustainability Appraisal)

	Sust	ainab	ility /	Appra	isal C	Object	tives															
Site reference,	1	2	3	4	5	6	7	8	9	10	11	12	13	14	15	16	17	18	19	20	Summary of Issues and	Mitigation and
name/address & area																					Recommendations	Recommendations
Gargrave																						
GA014; Land at Junction of Church Street and Marton Road; 0.192 ha.	0	0	+	+	+	+	0	+	+	0	+	-	0	+	+	+	+	0	+	+	Level 3 (pass): Sensitive design of any future residential development would be required due to the site's location in the Conservation Area, and its proximity to the church to the southwest. The site has the potential to contribute positively to the existing built character of this part of Gargrave.	5a, 5b, 9

Result: Site performs satisfactorily in the Sustainability Analysis. The site is deemed sustainable in order to enter the **Pool of Sites**, with mitigation measures and recommendations. The site is a candidate for the Preferred Sites list for Gargrave, subject to Stage 2 analysis below, and also a possible comparison of the site's merits with other sustainable sites in Gargrave if a surplus of sites exists.

Stage 2: District Level Analysis

(I) Viability of Affordable Housing Provision

A. The site is likely to deliver 11 or more dwellings (irrespective of being in a designated rural area or not). Affordable housing on site is obtained.

- B. The site is in a designated rural area, and is likely to deliver 6 or more dwellings. A financial contribution towards affordable housing is obtained.
 C. The site is unlikely to deliver affordable housing (either less than 11 dwellings is likely and the site is not in a designated rural area, or less than six dwellings is likely in a designated rural area).
 - (II) Site Proximity to Designated Landscape Features
- A. Site is likely to have potential to harm the special qualities of the designated landscapes of the YDNP or the AONB, and any harm cannot be mitigated against.

 B. The location of the site in the context of the settlement (i.e. north-west, central, south-east, etc.; this gives an indication of relative proximity to YDNP or AONB, whichever is the nearest).
 - (III) Site Proximity to Designated Natural Environment Features
- A. Site is likely to have potential to harm the special qualities of the designated landscapes of the SPA, SAC or Ramsar, and any harm cannot be mitigated against.

 B. The location of the site in the context of the settlement (i.e. north-west, central, south-east, etc.; this gives an indication of relative proximity to a SPA, SAC or Ramsar, whichever is the nearest).
 - (IV) Site Position in relation to Health & Safety Executive (HSE) Zone
- A. The site lies in the outer Health & Safety Executive zone, or not in an HSE zone.

 B. The site lies in the Health & Safety Executive middle zone.

 C. The site lies in the Health & Safety Executive inner zone.

Settlement Name: Gargrave

Site Number and Address: GA017; Low Green Farm, Middle Green.

Stage 1: Settlement Level Analysis (Sustainability Appraisal)

	Sust	ainab	ility A	Appra	isal C	bject	ives															
Site reference, name/address & area	1	2	3	4	5	6	7	8	9	10	11	12	13	14	15	16	17	18	19	20	Summary of Issues and Recommendations	Mitigation and Recommendations
Gargrave																						
GA017; Low Green Farm, Middle Green; 3.325 ha.	+	0	+	0	+	+	0	0*	-	-	0	0	0	-	+	0	0	0	+	+	Level 3 (pass): The majority of the site is in FRZ1, but areas of FRZ3 exist on the northern portion of the site, with high risk of surface water flooding in this area. A possibility for residential development, but a sub-division of the site would be necessary to allow only a portion of this site for dwellings for reasons of flooding. A sub-division is also necessary in order to reduce the impact of increased traffic on Church Lane, and allow a setback from the creamery on the site's western boundary. The existing lanes to the north and southwest of the site's boundaries have the potential to be upgraded to accommodate vehicles.	2, 5b, 7

Result: Site performs satisfactorily in the Sustainability Analysis. The site is deemed sustainable in order to enter the **Pool of Sites**, with mitigation measures and recommendations. The site is a candidate for the Preferred Sites list for Gargrave, subject to Stage 2 analysis below, and also a possible comparison of the site's merits with other sustainable sites in Gargrave if a surplus of sites exists.

Stage 2: District Level Analysis

(I) Viability of Affordable Housing Provision

A. The site is likely to deliver 11 or more dwellings (irrespective of being in a designated rural area or not). Affordable housing on site is	Yes
obtained.	
B. The site is in a designated rural area, and is likely to deliver 6 or more dwellings. A financial contribution towards affordable housing is obtained.	
C. The site is unlikely to deliver affordable housing (either less than 11 dwellings is likely and the site is not in a designated rural area, or less than six dwellings is likely in a designated rural area).	_

(II) Site Proximity to Designated Landscape Features

А	. Site is likely to have potential to harm the special qualities of the designated landscapes of the YDNP or the AONB, and any harm cannot be mitigated against.	No
В	. The location of the site in the context of the settlement (i.e. north-west, central, south-east, etc.; this gives an indication of relative	southeast
	proximity to YDNP or AONB, whichever is the nearest).	

(III) Site Proximity to Designated Natural Environment Features

A. Site is likely to have potential to harm the special qualities of the designated landscapes of the SPA, SAC or Ramsar, and ar	ny harm	No
cannot be mitigated against.		
3. The location of the site in the context of the settlement (i.e. north-west, central, south-east, etc.; this gives an indication of rela	itive so	outheast
proximity to a SPA, SAC or Ramsar, whichever is the nearest).		

(IV) Site Position in relation to Health & Safety Executive (HSE) Zone

A. The site lies in the outer Health & Safety Executive zone, or not in an HSE zone.	Yes
B. The site lies in the Health & Safety Executive middle zone.	
C. The site lies in the Health & Safety Executive inner zone.	

Settlement Name: Gargrave

Site Number and Address: GA022; Land to the west of Ray Bridge Lane.

Stage 1: Settlement Level Analysis (Sustainability Appraisal)

	Susta	inab	ility /	Appra	isal C	bject	ives															
Site reference,	1	2	3	4	5	6	7	8	9	10	11	12	13	14	15	16	17	18	19	20	Summary of Issues and	Mitigation and
name/address & area																					Recommendations	Recommendation
Gargrave																						
GA022; Land to the west of Ray Bridge Lane; 3.757 ha.	0	0	+	0	+	+	0	+	-	-	0	0	0	-	+	0	0	0	+	+	Level 3 (Pass): A relatively large site which would allow the recommended sub-division in order to mitigate against FRZ3 flooding areas on the site's southern portion. Residential development is possible on the northern and possibly central portions with potentially good accesses along Eshton Road and possibly Ray Bridge Lane if required. This is Grade 3 agricultural land. Some community recreational value can be accommodated in the FRZ3 area given the proximity of a scenic section of the canal. Access to Gargrave's services is moderate to good. This is a prominent site on the settlement's northwestern edge and sensitive design would be required.	2, 4, 5b, 9

Result: Site performs satisfactorily in the Sustainability Analysis. The site is deemed sustainable in order to enter the **Pool of Sites**, with mitigation measures and recommendations. The site is a candidate for the Preferred Sites list for Gargrave, subject to Stage 2 analysis below, and also a possible comparison of the site's merits with other sustainable sites in Gargrave if a surplus of sites exists.

Stage 2: District Level Analysis

(I) Viability of Affordable Housing Provision

A.	The site is likely to deliver 11 or more dwellings (irrespective of being in a designated rural area or not). Affordable housing on site is	Yes
	obtained.	
В.	The site is in a designated rural area, and is likely to deliver 6 or more dwellings. A financial contribution towards affordable housing is obtained.	
C.	The site is unlikely to deliver affordable housing (either less than 11 dwellings is likely and the site is not in a designated rural area, or less than six dwellings is likely in a designated rural area).	

(II) Site Proximity to Designated Landscape Features

Δ	A. Site is likely to have potential to harm the special qualities of the designated landscapes of the YDNP or the AONB, and any harm cannot be mitigated against.	No
В	3. The location of the site in the context of the settlement (i.e. north-west, central, south-east, etc.; this gives an indication of relative proximity to YDNP or AONB, whichever is the nearest).	northeast

(III) Site Proximity to Designated Natural Environment Features

	A.	Site is likely to have potential to harm the special qualities of the designated landscapes of the SPA, SAC or Ramsar, and any harm	No	
		cannot be mitigated against.		
L				
	В.		northeast	
		proximity to a SPA, SAC or Ramsar, whichever is the nearest).		

(IV) Site Position in relation to Health & Safety Executive (HSE) Zone

A. The site lies in the outer Health & Safety Executive zone, or not in an HSE zone.	Yes
B. The site lies in the Health & Safety Executive middle zone.	1

C. The site lies in the Health & Safety Executive inner zone.

Result: The site passes all four District Level Analyses. After a comparison with other Pool of Site options in Gargrave, the site is not considered suitable as one of the **Preferred Sites** in this settlement after comparison with other available sites in the settlement. There is already one site which is potentially a site for Extra Care units in the northeast, closest to the National Park boundary (GA009), and it is preferable to transfer the preferred sites throughout the settlement.

Settlement Name: Gargrave

Site Number and Address: GA023; South of Marton Road, west of Church Croft.

Stage 1: Settlement Level Analysis (Sustainability Appraisal)

	Sust	ainab	ility A	Appra	isal C	Object	tives															
Site reference,	1	2	3	4	5	6	7	8	9	10	11	12	13	14	15	16	17	18	19	20	Summary of Issues and	Mitigation and
name/address & area																					Recommendations	Recommendation
Gargrave																						
GA023; South of Marton Road, west of Church Croft; 1.295 ha.	0	0	+	+	+	+	0	+	++	-	0	0	0	0	+	0	0	0	+	+	Level 3 (Pass): This site performs particularly well as regards having a low flooding risk as shown on EA mapping. This is Grade 4 agricultural land. Consideration should be given to partly developing this site with residential (potentially northern half) to continue a linear frontage along Marton Road but avoiding a large increase in dwellings in a sensitive, distinct urban location of the town close to the Conservation Area. Green infrastructure elements may be considered on the remainder of the site.	4, 5b, 9

Result: Site performs satisfactorily in the Sustainability Analysis. The site is deemed sustainable in order to enter the **Pool of Sites**, with mitigation measures and recommendations. The site is a candidate for the Preferred Sites list for Gargrave, subject to Stage 2 analysis below, and also a possible comparison of the site's merits with other sustainable sites in Gargrave if a surplus of sites exists.

Stage 2: District Level Analysis

(I) Viability of Affordable Housing Provision

A.	The site is likely to deliver 11 or more dwellings (irrespective of being in a designated rural area or not). Affordable housing on site is	Yes
	obtained.	
В.	The site is in a designated rural area, and is likely to deliver 6 or more dwellings. A financial contribution towards affordable housing is obtained.	
C.	The site is unlikely to deliver affordable housing (either less than 11 dwellings is likely and the site is not in a designated rural area, or less than six dwellings is likely in a designated rural area).	

(II) Site Proximity to Designated Landscape Features

A. Site is likely to have potential to harm the special qualities of the designated landscapes of the YDNP or the AONB, and an cannot be mitigated against.	y harm No
B. The location of the site in the context of the settlement (i.e. north-west, central, south-east, etc.; this gives an indication of relat proximity to YDNP or AONB, whichever is the nearest).	ive south

(III) Site Proximity to Designated Natural Environment Features

А	. Site is likely to have potential to harm the special qualities of the designated landscapes of the SPA, SAC or Ramsar, and any harm	No
	cannot be mitigated against.	
В	. The location of the site in the context of the settlement (i.e. north-west, central, south-east, etc.; this gives an indication of relative	south
	proximity to a SPA, SAC or Ramsar, whichever is the nearest).	

(IV) Site Position in relation to Health & Safety Executive (HSE) Zone

A. The site lies in the outer Health & Safety Executive zone, or not in an HSE zone.	Yes
B. The site lies in the Health & Safety Executive middle zone.	
C. The site lies in the Health & Safety Executive inner zone.	

Settlement Name: Gargrave

Site Number and Address: GA027; Land off 52 Eshton Road.

Stage 1: Settlement Level Analysis (Sustainability Appraisal)

	Susta	ainab	ility A	Appra	isal C	Object	ives															
Site reference,	1	2	3	4	5	6	7	8	9	10	11	12	13	14	15	16	17	18	19	20	, , , , , , , , , , , , , , , , , , , ,	Mitigation and
name/address & area																					Recommendations	Recommendations
Gargrave																						
GA027; Land off 52 Eshton Road; 0.2707 ha.	0	0	+	+	+	+	0		++	0	+	0	0	0	+	0	0	0	+	+	Level 3 (Pass): The site performs well regarding having a low flooding risk, and may be suitable for some small-scale residential development. Any development would need to be sensitive to existing surrounding dwellings. Access is available onto Eshton Road, but is considered unacceptable as there is no visibility to the south.	5b

Result: Site performs satisfactorily in the Sustainability Analysis. The site is deemed sustainable in order to enter the **Pool of Sites**, with mitigation measures and recommendations. The site is a candidate for the Preferred Sites list for Gargrave, subject to Stage 2 analysis below, and also a possible comparison of the site's merits with other sustainable sites in Gargrave if a surplus of sites exists.

Stage 2: District Level Analysis

(I) Viability of Affordable Housing Provision

A. The site is likely to deliver 11 or more dwellings (irrespective of being in a designated rural area or not). Affordable housing on site is obtained.

- B. The site is in a designated rural area, and is likely to deliver 6 or more dwellings. A financial contribution towards affordable housing is obtained.
 C. The site is unlikely to deliver affordable housing (either less than 11 dwellings is likely and the site is not in a designated rural area, or less than six dwellings is likely in a designated rural area).
 - (II) Site Proximity to Designated Landscape Features
- A. Site is likely to have potential to harm the special qualities of the designated landscapes of the YDNP or the AONB, and any harm cannot be mitigated against.
 B. The location of the site in the context of the settlement (i.e. north-west, central, south-east, etc.; this gives an indication of relative proximity to YDNP or AONB, whichever is the nearest).
 - (III) Site Proximity to Designated Natural Environment Features
- A. Site is likely to have potential to harm the special qualities of the designated landscapes of the SPA, SAC or Ramsar, and any harm cannot be mitigated against.

 B. The location of the site in the context of the settlement (i.e. north-west, central, south-east, etc.; this gives an indication of relative proximity to a SPA, SAC or Ramsar, whichever is the nearest).
 - (IV) Site Position in relation to Health & Safety Executive (HSE) Zone

A. The site lies in the outer Health & Safety Executive zone, or not in an HSE zone.	Yes
B. The site lies in the Health & Safety Executive middle zone.	
C. The site lies in the Health & Safety Executive inner zone.	

Settlement Name: Gargrave

Site Number and Address: GA028; Land between Chew Lane & Canal, adjoining Higher land bridge.

Stage 1: Settlement Level Analysis (Sustainability Appraisal)

	Susta	ainab	ility A	Appra	isal C	Object	ives															
Site reference, name/address & area	1	2	3	4	5	6	7	8	9	10	11	12	13	14	15	16	17	18	19	20	Summary of Issues and Recommendations	Mitigation and Recommendations
Gargrave																					· idealimentation	
GA028; Land between Chew Lane & Canal, adjoining Higher land bridge; 1.313 ha.	0	0	+	+	+	+	0	+	+	-	0	-	0	-	+	0	0	0	+	+	Level 3 (Pass): All of the site is in FRZ1, but has a medium to high surface water flooding risk on its northern boundary. Possibility for the site to be assessed for Local Green Space to occupy part of the site, considering the adjacent Leeds-Liverpool canal. This is a site within the Conservation Area, and also development here would represent a fresh precedent in terms of residential development north of the canal in this area of Gargrave. There is enough frontage at the site to make visibility acceptable (Mark House Lane). If access was made off Chew Lane, a bridge may be required.	4, 5a, 5b, 6, 9

Result: Site performs satisfactorily in the Sustainability Analysis. The site is deemed sustainable in order to enter the **Pool of Sites**, with mitigation measures and recommendations. The site is a candidate for the Preferred Sites list for Gargrave, subject to Stage 2 analysis below, and also a possible comparison of the site's merits with other sustainable sites in Gargrave if a surplus of sites exists.

Stage 2: District Level Analysis

(I) Viability of Affordable Housing Provision

Α.	The site is likely to deliver 11 or more dwellings (irrespective of being in a designated rural area or not). Affordable housing on site is	Yes
	obtained.	
В.	The site is in a designated rural area, and is likely to deliver 6 or more dwellings. A financial contribution towards affordable housing is obtained.	
C.	The site is unlikely to deliver affordable housing (either less than 11 dwellings is likely and the site is not in a designated rural area, or less than six dwellings is likely in a designated rural area).	

(II) Site Proximity to Designated Landscape Features

A.	Site is likely to have potential to harm the special qualities of the designated landscapes of the YDNP or the AONB, and any harm cannot be mitigated against.	No
В.	The location of the site in the context of the settlement (i.e. north-west, central, south-east, etc.; this gives an indication of relative proximity to YDNP or AONB, whichever is the nearest).	north

(III) Site Proximity to Designated Natural Environment Features

А	. Site is likely to have potential to harm the special qualities of the designated landscapes of the SPA, SAC or Ramsar, and any harm	No
	cannot be mitigated against.	
В	. The location of the site in the context of the settlement (i.e. north-west, central, south-east, etc.; this gives an indication of relative	north
	proximity to a SPA, SAC or Ramsar, whichever is the nearest).	

A. The site lies in the outer Health & Safety Executive zone, or not in an HSE zone.	Yes
B. The site lies in the Health & Safety Executive middle zone.	
C. The site lies in the Health & Safety Executive inner zone.	

Settlement Name: Gargrave

Site Number and Address: GA029; Land between Chew Lane & Canal, adjoining Eshton Road.

Stage 1: Settlement Level Analysis (Sustainability Appraisal)

	Susta	inab	ility A	Appra	isal C	Object	ives															
Site reference,	1	2	3	4	5	6	7	8	9	10	11	12	13	14	15	16	17	18	19	20	Summary of Issues and	Mitigation and
name/address & area																					Recommendations	Recommendations
Gargrave																						
GA029; Land between Chew Lane & Canal, adjoining Eshton Road; 2.056 ha.	0	0	+	+	+	+	0	+	0	-	0	-	0	-	+	0	0	0	+	+	Level 3 (Pass): Medium to high surface water flooding risk in the northeast area of the site, but majority of site in FRZ1. This is a site within the Conservation Area, and also development here would represent a fresh precedent in terms of residential development north of the canal in this area of Gargrave. Possibility for the site to be assessed for Local Green Space to occupy part of the site, considering the adjacent Leeds-Liverpool canal. There is an existing stream in the northeast area with rough grassland which has biodiversity value, and should be protected from any development - this area coincides with the area of high surface water flood risk. Visibility for access is considered acceptable.	2, 3, 4, 5a, 5b, 6,

Result: Site performs satisfactorily in the Sustainability Analysis. The site is deemed sustainable in order to enter the **Pool of Sites**, with mitigation measures and recommendations. The site is a candidate for the Preferred Sites list for Gargrave, subject to Stage 2 analysis below, and also a possible comparison of the site's merits with other sustainable sites in Gargrave if a surplus of sites exists.

Stage 2: District Level Analysis

(I) Viability of Affordable Housing Provision

A.	The site is likely to deliver 11 or more dwellings (irrespective of being in a designated rural area or not). Affordable housing on site is	Yes
	obtained.	
В.	The site is in a designated rural area, and is likely to deliver 6 or more dwellings. A financial contribution towards affordable housing is obtained.	
C.	The site is unlikely to deliver affordable housing (either less than 11 dwellings is likely and the site is not in a designated rural area, or less than six dwellings is likely in a designated rural area).	

(II) Site Proximity to Designated Landscape Features

Δ	A. Site is likely to have potential to harm the special qualities of the designated landscapes of the YDNP or the AONB, and any harm cannot be mitigated against.	No
В	B. The location of the site in the context of the settlement (i.e. north-west, central, south-east, etc.; this gives an indication of relative proximity to YDNP or AONB, whichever is the nearest).	north

(III) Site Proximity to Designated Natural Environment Features

,	A. Site is likely to have potential to harm the special qualities of the designated landscapes of the SPA, SAC or Ramsar, and any harm cannot be mitigated against.	No
	B. The location of the site in the context of the settlement (i.e. north-west, central, south-east, etc.; this gives an indication of relative proximity to a SPA, SAC or Ramsar, whichever is the nearest).	north

A. The site lies in the outer Health & Safety Executive zone, or not in an HSE zone.	Yes
B. The site lies in the Health & Safety Executive middle zone.	

C. The site lies in the Health & Safety Executive inner zone.

Result: The site passes all four District Level Analyses. After a comparison with other Pool of Site options in Gargrave, the site is not considered suitable as one of the **Preferred Sites** in this settlement. Development at this site would represent undesirable development north of the canal into open countryside close to the National Park.

Settlement Name: Gargrave

Site Number and Address: GA030; Land to the north of Chew Lane.

Stage 1: Settlement Level Analysis (Sustainability Appraisal)

	Sust	ainab	oility A	Appra	isal C	bject	ives															
Site reference, name/address & area	1	2	3	4	5	6	7	8	9	10	11	12	13	14	15	16	17	18	19	20	Summary of Issues and Recommendations	Mitigation and Recommendations
Gargrave																						
GA030; Land to the north of Chew Lane; 4.356 ha.	0	0	+	0	+	+	0	+	0	-	-	0	0	-	+	-	-	0	+	+	Level 3 (Pass): A prominent site which, if developed in full, has the capacity to have a significant impact on the town given the site's relatively large size. The majority of the site is in FRZ1, but medium to high surface water risks exist on various localised areas of the site. Development here may be dependent on the sites GA028 and GA029 being allocated for development. Recommendation that only part of the site is developed for residential if allocated, with the remainder for open green space. Visibility is acceptable off Mark House Lane.	2, 3, 4, 5b, 9

Result: Site performs satisfactorily in the Sustainability Analysis. The site is deemed sustainable in order to enter the **Pool of Sites**, with mitigation measures and recommendations. The site is a candidate for the Preferred Sites list for Gargrave, subject to Stage 2 analysis below, and also a possible comparison of the site's merits with other sustainable sites in Gargrave if a surplus of sites exists.

Stage 2: District Level Analysis

(I) Viability of Affordable Housing Provision

F	A. The site is likely to deliver 11 or more dwellings (irrespective of being in a designated rural area or not). Affordable housing on site is	Yes
	obtained.	
E	3. The site is in a designated rural area, and is likely to deliver 6 or more dwellings. A financial contribution towards affordable housing is obtained.	
(The site is unlikely to deliver affordable housing (either less than 11 dwellings is likely and the site is not in a designated rural area, or less than six dwellings is likely in a designated rural area).	

(II) Site Proximity to Designated Landscape Features

A. Site is likely to have potential to harm the special qualities of the designated landscapes of the YDNP or the AONB, and any cannot be mitigated against.	harm No
B. The location of the site in the context of the settlement (i.e. north-west, central, south-east, etc.; this gives an indication of relativ proximity to YDNP or AONB, whichever is the nearest).	e north

(III) Site Proximity to Designated Natural Environment Features

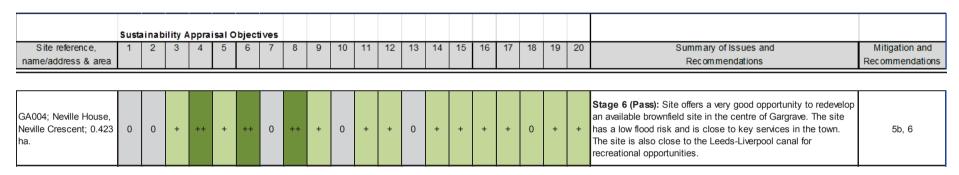
А	. Site is likely to have potential to harm the special qualities of the designated landscapes of the SPA, SAC or Ramsar, and any harm	No
	cannot be mitigated against.	
В	. The location of the site in the context of the settlement (i.e. north-west, central, south-east, etc.; this gives an indication of relative	north
	proximity to a SPA, SAC or Ramsar, whichever is the nearest).	

A. The site lies in the outer Health & Safety Executive zone, or not in an HSE zone.	Yes
B. The site lies in the Health & Safety Executive middle zone.	
C. The site lies in the Health & Safety Executive inner zone.	

Settlement Name: Gargrave

Site Number and Address: GA004; Neville House, Neville Crescent.

Stage 1: Settlement Level Analysis (Sustainability Appraisal)



Result: Site performs satisfactorily in the Sustainability Analysis. The site is deemed sustainable in order to enter the **Pool of Sites**, with mitigation measures and recommendations. The site is a candidate for the Preferred Sites list for Gargrave, subject to Stage 2 analysis below, and also a possible comparison of the site's merits with other sustainable sites in Gargrave if a surplus of sites exists.

Stage 2: District Level Analysis

(I) Viability of Affordable Housing Provision

	Α.	The site is likely to deliver 11 or more dwellings (irrespective of being in a designated rural area or not). Affordable housing on site is	Yes
		obtained.	
Γ	В.	The site is in a designated rural area, and is likely to deliver 6 or more dwellings. A financial contribution towards affordable housing is	

obtained.	
C. The site is unlikely to deliver affordable housing (either less than 11 dwellings is likely and the site is not in a designated rural area, or	
less than six dwellings is likely in a designated rural area).	

(II) Site Proximity to Designated Landscape Features

A. Site is likely to have potential cannot be mitigated against.	to harm the special qualities of the designated landscapes of the YDNP or the AONB, and any harm	No
B. The location of the site in the concentration proximity to YDNP or AONB, where the state of the site in the concentration of the	ontext of the settlement (i.e. north-west, central, south-east, etc.; this gives an indication of relative nichever is the nearest).	central

(III) Site Proximity to Designated Natural Environment Features

A.	Site is likely to have potential to harm the special qualities of the designated landscapes of the SPA, SAC or Ramsar, and any harm	No	
	cannot be mitigated against.		
В.	The location of the site in the context of the settlement (i.e. north-west, central, south-east, etc.; this gives an indication of relative	central	
	proximity to a SPA, SAC or Ramsar, whichever is the nearest).		

(IV) Site Position in relation to Health & Safety Executive (HSE) Zone

A. The site lies in the outer Health & Safety Executive zone, or not in an HSE zone.	Yes
B. The site lies in the Health & Safety Executive middle zone.	
C. The site lies in the Health & Safety Executive inner zone.	

Result: The site passes all four District Level Analyses. After a comparison with other Pool of Site options in Gargrave, the site is considered suitable as one of the **Preferred Sites** in this settlement.

Narrative of Site Analysis

Site GA004 has numerous positive aspects which have determined the site's selection as a Preferred Site. The site is situated in the centre of Gargrave's built up area, which allows easier access to the town's services, and hence improving connectivity and reducing the need for travel. The site has an existing, safe access with good sightlines available. The site is currently used for elderly care provision (as of November 2017), and therefore it would be a brownfield site which would be suitable for re-development. As the site is in the central area of the existing built up settlement, it also performs favourably regarding a likely low level of potential impact on the nearby National Park boundary. The site is also not in the north or north-east of the settlement, closest to the National Park's boundary, and therefore it performs comparatively well against some other options in the Pool of Sites for Gargrave, regarding Stage 2 analysis outlined above.

Net Developable Area: 0.423 hectares (all of available SHLAA site).

Number of Dwellings Generated: 14 dwellings (0.423 hectares x 32 dwellings per hectare).

Expected Delivery Timeframe: Six to ten years from Local Plan adoption.

Development Principles:

- The site is in a prominent location. Development proposals should be carefully and sensitively designed to minimise visual impact on the character and appearance of the area, and include measures to minimise impacts on air quality, noise and light pollution;
- Ground work assessment will be required as part of the on-site works to investigate areas thought to be of archaeological significance;
- Access to the site is to be gained from the existing access onto Neville Crescent.
- Development proposals on this site must accord with all relevant policies of the local plan.

Settlement Name: Gargrave

Site Number and Address: GA009; Land off Eshton Road, north of Canal.

Stage 1: Settlement Level Analysis (Sustainability Appraisal)

	Susta	ainab	oility A	Appra	isal C	bject	ives															
Site reference,	1	2	3	4	5	6	7	8	9	10	11	12	13	14	15	16	17	18	19	20	Summary of Issues and	Mitigation and
name/address & area																					Recommendations	Recommendations
Gargrave																						
GA009; Land off Eshton Road, north of Canal; 3.759 ha.	0	0	+	+	+	++	0	+	-	-	+	+	(++)	+	+*	0	+	0	+	+	Level 3 (pass): This site should not be completely developed over its whole land area due to the current FRZ3 zone in the southern part of the site, adjacent to the canal. This is Grade 3 agricultural land which is of importance. Potential for community recreational use adjacent to the canal to the southern boundary. Development of the site would be likely to be have a low impact on biodiversity value.	

Result: Site performs satisfactorily in the Sustainability Analysis. The site is deemed sustainable in order to enter the **Pool of Sites**, with mitigation measures and recommendations. The site is a candidate for the Preferred Sites list for Gargrave, subject to Stage 2 analysis below, and also a possible comparison of the site's merits with other sustainable sites in Gargrave if a surplus of sites exists.

Stage 2: District Level Analysis

(I) Viability of Affordable Housing Provision

A. The site is likely to deliver 11 or more dwellings (irrespective of being in a designated rural area or not). Affordable housing on site is Yes

obtained.	
B. The site is in a designated rural area, and is likely to deliver 6 or more dwellings. A financial contribution towards affordable housin obtained.	ng is
C. The site is unlikely to deliver affordable housing (either less than 11 dwellings is likely and the site is not in a designated rural area, less than six dwellings is likely in a designated rural area).	or

(II) Site Proximity to Designated Landscape Features

A.	Site is likely to have potential to harm the special qualities of the designated landscapes of the YDNP or the AONB, and any harm cannot be mitigated against.	No
В.	The location of the site in the context of the settlement (i.e. north-west, central, south-east, etc.; this gives an indication of relative	northeast
	proximity to YDNP or AONB, whichever is the nearest).	

(III) Site Proximity to Designated Natural Environment Features

A.	Site is likely to have potential to harm the special qualities of the designated landscapes of the SPA, SAC or Ramsar, and any harm	No
	cannot be mitigated against.	
В.	The location of the site in the context of the settlement (i.e. north-west, central, south-east, etc.; this gives an indication of relative	northeast
	proximity to a SPA, SAC or Ramsar, whichever is the nearest).	

A. The site lies in the outer Health & Safety Executive zone, or not in an HSE zone.	Yes
B. The site lies in the Health & Safety Executive middle zone.	
C. The site lies in the Health & Safety Executive inner zone.	

Result: The site passes all four District Level Analyses. After a comparison with other Pool of Site options in Gargrave, the site is considered suitable as one of the **Preferred Sites** in this settlement.

Narrative of Site Analysis

Site GA009 performs very well under SA objective No.6 in Stage 1 in terms of providing suitable and affordable accommodation. This is because the County Council own this site, and it is their intention to provide Elderly Care provision at this site for residents of Gargrave and the surrounding villages. Elderly Care dwelling units form part of the overall housing target for the Local Plan. The site does not perform particularly well in parts of the Stage 2 analysis above, as being a site in the northeast of the town, it is one of the closer SHLAA sites to the National Park boundary. However, there is existing housing development adjacent to the site, and with appropriate mitigation measures, any adverse impacts on the National Park can be mitigated against. In addition, a significant proportion of the site would not be developed due to the stated flood risk area near the canal. The provision of Elderly Care provision is particularly important in the Gargrave area with its ageing population, and the future intention of North Yorkshire County Council to vacate the current site for Elderly Care provision (which is site GA004).

Net Developable Area: 2.542 ha (green infrastructure area 1.217 ha)

Number of Dwellings Generated: 60 dwellings (these would be Extra Care units).

Expected Delivery Timeframe: Six to ten years from Local Plan adoption.

Development Principles:

- Siting and design of development on the site to conserve the significance of heritage assets (conservation area) on the site and their settings;
- Opportunity to incorporate social infrastructure related to community parks and other green infrastructure adjacent to the Leeds & Liverpool Canal;
- A Flood Risk Assessment is required, as a fluvial and/or surface water hazard has been identified within part of the site area. Proposals for development on this site should incorporate Sustainable Urban Drainage Systems (SUDS), unless this is not possible or feasible;
- There is a requirement for a Biodiversity Appraisal to assess the existing ecological conditions on the site. This is to be accompanied by a standardised Biodiversity Mitigation Plan (BMP) which must cover matters of both habitat and protected species, with the aim that negative effects on biodiversity are avoided or suitably offset, and enhancements effects are implemented;
- The site is in a prominent location. Development proposals should be carefully and sensitively designed to minimise visual impact on the character and appearance of the area, and include measures to minimise impacts on air quality, noise and light pollution;

Settlement Name: Gargrave

Site Number and Address: GA031; Land to the west of Walton Close.

Stage 1: Settlement Level Analysis (Sustainability Appraisal)

	Susta	ainab	ility A	Appra	isal C	bject	ives															
Site reference,	1	2	3	4	5	6	7	8	9	10	11	12	13	14	15	16	17	18	19	20	Summary of Issues and	Mitigation and
name/address & area																					Recommendations	Recommendations
Gargrave																						
GA031; Land to the west of Walton Close; 1.798 ha.	0	0	+	0	+	+	0	0	++	-	0	0	0	-	+	-	0	0	+	+	Level 3 (Pass): A positive site in terms of flood risk, this is a site which, if developed, would result in an extension of the built area of Gargrave to the southwest. It is slightly more difficult to access the key services in the town centre by pedestrian means given its location. A Transport Impact Assessment is likely to be required to assess the impacts on Marton Road if all of the site were to be allocated. Marton Road	5b, 7

Result: Site performs satisfactorily in the Sustainability Analysis. The site is deemed sustainable in order to enter the **Pool of Sites**, with mitigation measures and recommendations. The site is a candidate for the Preferred Sites list for Gargrave, subject to Stage 2 analysis below, and also a possible comparison of the site's merits with other sustainable sites in Gargrave if a surplus of sites exists.

Stage 2: District Level Analysis

(I) Viability of Affordable Housing Provision

A. The site is likely to deliver 11 or more dwellings (irrespective of being in a designated rural area or not). Affordable housing on site is Yes

	obtained.	
В	The site is in a designated rural area, and is likely to deliver 6 or more dwellings. A financial contribution towards affordable housing is obtained.	
C.	The site is unlikely to deliver affordable housing (either less than 11 dwellings is likely and the site is not in a designated rural area, or	
	less than six dwellings is likely in a designated rural area).	

(II) Site Proximity to Designated Landscape Features

A.	Site is likely to have potential to harm the special qualities of the designated landscapes of the YDNP or the AONB, and any harm cannot be mitigated against.	No
В.	The location of the site in the context of the settlement (i.e. north-west, central, south-east, etc.; this gives an indication of relative	southwest
	proximity to YDNP or AONB, whichever is the nearest).	

(III) Site Proximity to Designated Natural Environment Features

A.	Site is likely to have potential to harm the special qualities of the designated landscapes of the SPA, SAC or Ramsar, and any harm cannot be mitigated against.	No
В.	The location of the site in the context of the settlement (i.e. north-west, central, south-east, etc.; this gives an indication of relative	southwest
	proximity to a SPA, SAC or Ramsar, whichever is the nearest).	

A. The site lies in the outer Health & Safety Executive zone, or not in an HSE zone.	Yes	S
B. The site lies in the Health & Safety Executive middle zone.		
C. The site lies in the Health & Safety Executive inner zone.		

Result: The site passes all four District Level Analyses. After a comparison with other Pool of Site options in Gargrave, the site is considered suitable as one of the **Preferred Sites** in this settlement.

Narrative of Site Analysis

Site GA031 performs well under SA objectives. It performs particularly well at this stage in terms of potential flood risk, but being a site over one hectare, it will still require a Flood Risk Assessment, if and when a development application arises. The entire area of the submitted site is not required, and the southern part of the site nearest to the North Pennines pathway is not chosen for future development. This site is also the furthest site of the preferred sites in Gargrave from the National Park boundary.

Net Developable Area: 1.38 hectares

Number of Dwellings Generated: 44 dwellings (1.38 ha x 32 dwellings per ha)

Expected Delivery Timeframe: One to five years from Local Plan adoption.

Development Principles:

- Siting and design of development on the site to conserve the significance of heritage assets (conservation area and scheduled ancient monuments) near the site and their settings;
- Opportunity to incorporate social infrastructure related to community parks and other green infrastructure;
- A Flood Risk Assessment is required, as a fluvial and/or surface water hazard has been identified within part of the site area. Proposals for development on this site should incorporate Sustainable Urban Drainage Systems (SUDS), unless this is not possible or feasible;
- The site is in a prominent location. Development proposals should be carefully and sensitively designed to minimise visual impact on the character and appearance of the area, and include measures to minimise impacts on air quality, noise and light pollution;
- Access to the site is to be gained from Marton Road;
- Development proposals on this site must accord with all relevant policies of the local plan.

Settlement Name: Burton in Lonsdale

Site Number and Address: BU001; West of Ireby Road, Burton in Lonsdale.

Stage 1: Settlement Level Analysis (Sustainability Appraisal)

Site reference, name/address & area	1	2	3	4	5	6	7	8	9	10	11	12	13	14	15	16	17	18	19	20	Summary of Issues and Recommendations Mitigation and Recommendations	
Burton in Lonsdale																						
BU001 West of Ireby Road, Burton in Lonsdale 2.207ha.	0	0	+	+	+	+	0		++	-	-	0	0	-	+	-	+	0	+	-	Level 2: Do not include in the pool of sites as there is unacceptable visibility and no footway links into the village. The site is on the edge of the settlement and is a greenfield site. The site is wholly within Flood Zone 1, there are no concerns regarding surface water flooding. This site has no or a negligable contribution to the character and appearance of the area.	

Result: Site does not perform to an adequate standard in the Sustainability Analysis, and the site is not deemed sustainable in order to enter the **Pool of Sites** as there is unacceptable access due to poor visibility there are also no footway links into the village.

Settlement Name: Burton in Lonsdale **Site Number and Address:** BU009; Land to the east of Burton Hill, Burton in Lonsdale.

Stage 1: Settlement Level Analysis (Sustainability Appraisal)

Site reference, name/address & area	1	2	3	4	5	6	7	8	9	10	11	12	13	14	15	16	17	18	19	20	Summary of Issues and Recommendations	Mitigation and Recommendations
Burton in Lonsdale																						
BU009: Land to the east of Burton Hill, Burton in Lonsdale 2.877ha.																					Level 1: Do not include in pool of sites. The site is not located within, adjoining or adjacent to a principal town, key service centre, local service centre or service village identified in the local plan settlement hierarchy.	

Result: Site does not move past a Level 1 acknowledgement, and the site is not suitable to undergo a Sustainability Analysis as the site is not located within, adjoining or adjacent to a principal town, key service centre, local service centre or service village identified in the local plan settlement hierarchy.

Settlement Name: Burton in Lonsdale

Site Number and Address: BU011; Land at end of Manor Close, Burton in Lonsdale.

Stage 1: Settlement Level Analysis (Sustainability Appraisal)

Site reference, name/address & area	1	2	3	4	5	6	7	8	9	10	11	12	13	14	15	16	17	18	19	20	Summary of Issues and Recommendations	Mitigation and Recommendations
Burton in Lonsdale																						
BU011: Land at end of Manor Close, Burton in Lonsdale 0.037ha.																					Level 1 : Do not include in pool of sites. The site is not at least 0.1 hectares in size and is not capable of accommodating at least 5 dwellings.	

Result: Site does not move past a Level 1 acknowledgement, and the site is not suitable to undergo a Sustainability Analysis as the site has an overall site size less than 0.1 hectares and cannot accommodate five or more dwellings.

Settlement Name: Burton in Lonsdale

Site Number and Address: BU006; Land to East of Blind Lane, west of Ireby Road, Burton in Lonsdale.

Stage 1: Settlement Level Analysis (Sustainability Appraisal)

Site reference, name/address & area	1	2	3	4	5	6	7	8	9	10	11	12	13	14	15	16	17	18	19	20	Summary of Issues and Recommendations	Mitigation and Recommendations
Burton in Lonsdale																						
BU006 Land to East of Blind Lane, west of Ireby Road, Burton in Lonsdale 2.19ha.	0	0	+	+	+	+	+		++	-	-	0	0	-	+	+	+	+	+	-	Level 2: The access road serving the site is unsuitable for a development of this scale (NYCC Highways). The site is located on the edge of the settlement on a greenfield site. The site is wholly within Flood Zone 1 and has no concerns on site regarding surface water flooding. The site plays no contribution to the character or appearance of the area.	

Result: Site does not perform to an adequate standard in the Sustainability Analysis, and the site is not deemed sustainable in order to enter the **Pool of Sites** as the access road serving the site is unsuitable for a development of this scale.

Settlement Name: Burton in Lonsdale

Site Number and Address: BU008; Land between Ireby Road and Mill Wood, Burton in Lonsdale.

Stage 1: Settlement Level Analysis (Sustainability Appraisal)

Site reference, name/address & area	1	2	3	4	5	6	7	8	9	10	11	12	13	14	15	16	17	18	19	20	Summary of Issues and Recommendations Mitigatio Recommer	
Burton in Lonsdale																						
BU008 Land between Ireby Road and Mill Wood, Burton in Lonsdale 1.805ha.	0	0	+	+	-	+	0		+	-	-		-	-	+	-	+	0	+	-	Level 2: Do not include in pool of sites. The access road serving the site is unsuitable for serving a development of this scale (NYCC Highways). The site is located on the edge of the settlement and is a greenfield site. To the east of the site there is a strip of Flood Zone 3a running throughout it, this is also the case with surface water flooding. The site has no contribution to the character and appearance of the area.	

Result: Site does not perform to an adequate standard in the Sustainability Analysis, and the site is not deemed sustainable in order to enter the **Pool of Sites** as the access road serving the site is unsuitable for accommodating a development of this scale. To the east of the site is a strip of flood zone 3a and surface water flooding.

Settlement Name: Burton in Lonsdale

Site Number and Address: BU013; Land to the east of Brooklands, Burton in Lonsdale.

Stage 1: Settlement Level Analysis (Sustainability Appraisal)

Site reference, name/address & area	1	2	3	4	5	6	7	8	9	10	11	12	13	14	15	16	17	18	19	20	Summary of Issues and Recommendations	Mitigation and Recommendations
Burton in Lonsdale																						
BU013 Land to the east of Brooklands, Burton in Lonsdale 1.987 ha.	0	0	+	+	+	+	0		+	-	-	0	0	0	+	-	+	0	+	-	Level 3: Access can be gained from Brookland, however, highways have stated that this access would only be suitable for up to a maximum of 5 dwellings. The site is located on the edge of the settlement on a greenfield site. To the edge of the site to the east is a strip of surface water flooding. This is also the case with Flood Zone 3a, to the south of the site there is also some Flood Zone 2 areas. The site plays a strong contribution to the character and appearance of the area.	2, 5a, 5b, 7, 9

Result: Site performs satisfactorily in the Sustainability Analysis. The site is deemed sustainable in order to enter the **Pool of Sites** (with mitigation measures and recommendations). The site is a candidate for the Preferred Sites list for Burton in Lonsdale, subject to Stage 2 analysis below, and also a possible comparison of the site's merits with other sustainable sites in Burton in Lonsdale if a surplus of sites exists.

Stage 2: District Level Analysis

(I) Viability of Affordable Housing Provision

A. The site is likely to deli- obtained.	ver 11 or more dwellings (irrespective of being in a designated rural area or not). Affordable housing on site is	
B. The site is in a designat obtained.	ted rural area, and is likely to deliver 6 or more dwellings. A financial contribution towards affordable housing is	
•	eliver affordable housing (either less than 11 dwellings is likely and the site is not in a designated rural area, or is likely in a designated rural area).	Yes

(II) Site Proximity to Designated Landscape Features

A.	Site is likely to have potential to harm the special qualities of the designated landscapes of the YDNP or the AONB, and any harm cannot be mitigated against.	No
B.	The location of the site in the context of the settlement (i.e. north-west, central, south-east, etc.; this gives an indication of relative	East
	proximity to YDNP or AONB, whichever is the nearest).	

(III) Site Proximity to Designated Natural Environment Features

A	. Site is likely to have potential to harm the special qualities of the designated landscapes of the SPA, SAC or Ramsar, and any harm cannot be mitigated against.	No
В.	. The location of the site in the context of the settlement (i.e. north-west, central, south-east, etc.; this gives an indication of relative proximity to a SPA, SAC or Ramsar, whichever is the nearest).	East

A. The site lies in the outer Health & Safety Executive zone, or not in an HSE zone.	Yes
B. The site lies in the Health & Safety Executive middle zone.	
C. The site lies in the Health & Safety Executive inner zone.	

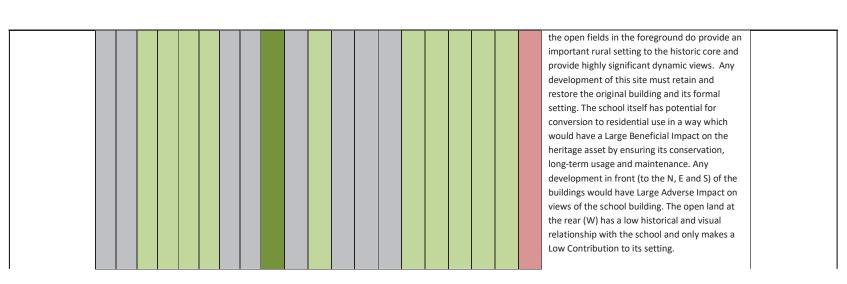
Result: The site passes three of four of the District Level Analyses. After a comparison with other Pool of Site options in Burton in Lonsdale, the site is not considered suitable as one of the **Preferred Sites** in this settlement. This is due to the allocation of BU012 which is a more sustainable site and would cover the housing numbers required within Burton; therefore no further sites will need to be allocated for housing within Burton in Lonsdale.

Settlement Name: Burton in Lonsdale

Site Number and Address: BU012; Richard Thornton's CE Primary School, Burton in Lonsdale

Stage 1: Settlement Level Analysis (Sustainability Appraisal)

Site reference, name/address & area	1	2	3	4	5	6	7	8	9	10	11	12	13	14	15	16	17	18	19	20	Summary of Issues and Recommendations	Mitigation and Recommendations
Burton in Lonsdale																						
BU012 Richard Thornton's CE Primary School, Burton in Lonsdale 0.74ha.	0	0	+	+	+	+	0	0	++	0	+	0	0	0	+	+	+	+	+	-	Level 3: The site is located on the edge of the settlement, but it is a brownfield site which has good links to the centre of Burton in Lonsdale. Access is acceptable from southern frontage but the access road would need widening within site. Acceptable from south east corner but roadside wall will require setting back and may be listed. This site is wholly within Flood Zone 1 and has no concerns regarding surface water flooding. The site plays no contribution to the character and appearance of the area within the CA appraisals, however there is a Grade II Listed Building on site. The Heritage Impact Assessments undertaken in October 2016 identify that the school is a heritage asset of High Heritage Significance and the site is within the Burton in Lonsdale Conservation Area, this has a Medium Heritage Significance. Land to the west of the Conservation Area and surrounding the school do not make a significant contribution to the setting or character of the Conservation Area. However,	5a, 5b, 7, 9



Result: Site performs satisfactorily in the Sustainability Analysis. The site is deemed sustainable in order to enter the **Pool of Sites** (with mitigation measures and recommendations). The site is a candidate for the Preferred Sites list for Burton in Lonsdale, subject to Stage 2 analysis below, and also a possible comparison of the site's merits with other sustainable sites in Burton in Lonsdale if a surplus of sites exists.

Stage 2: District Level Analysis

(I) Viability of Affordable Housing Provision

A.	. The site is likely to deliver 11 or more dwellings (irrespective of being in a designated rural area or not). Affordable housing on site is obtained.	Yes
В.	. The site is in a designated rural area, and is likely to deliver 6 or more dwellings. A financial contribution towards affordable housing is	
	obtained.	

- C. The site is unlikely to deliver affordable housing (either less than 11 dwellings is likely and the site is not in a designated rural area, or less than six dwellings is likely in a designated rural area).
- (II) Site Proximity to Designated Landscape Features
- A. Site is likely to have potential to harm the special qualities of the designated landscapes of the YDNP or the AONB, and any harm cannot be mitigated against.

 B. The location of the site in the context of the settlement (i.e. north-west, central, south-east, etc.; this gives an indication of relative proximity to YDNP or AONB, whichever is the nearest).
 - (III) Site Proximity to Designated Natural Environment Features
- A. Site is likely to have potential to harm the special qualities of the designated landscapes of the SPA, SAC or Ramsar, and any harm cannot be mitigated against.

 B. The location of the site in the context of the settlement (i.e. north-west, central, south-east, etc.; this gives an indication of relative proximity to a SPA, SAC or Ramsar, whichever is the nearest).
 - (IV) Site Position in relation to Health & Safety Executive (HSE) Zone
- A. The site lies in the outer Health & Safety Executive zone, or not in an HSE zone.

 B. The site lies in the Health & Safety Executive middle zone.

 C. The site lies in the Health & Safety Executive inner zone.

Result: The site passes three of four of the District Level Analyses. After a comparison with other Pool of Site options in Burton in Lonsdale, the site is considered suitable as one of the **Preferred Sites** in this settlement.

Narrative of Site Analysis

Site BU012 has numerous positive aspects which have determined the site's selection as a Preferred Site. The site is situated just out of the centre of Burton in Lonsdale's built up area, however due to the sites current use as a primary school there are good links from the site to the centre. The site has an existing, safe access with good sightlines available. The site is used as a primary school it is therefore a brownfield site which is suitable for development and preferable over the use of a greenfield site. The site is located to the west of the centre of Burton in Lonsdale, this makes the site preferable due to Burton in Lonsdale being located close to Ingleborough Complex SAC and the National Park boundary to the north/north-east.

The access road into the site would need widening to accommodate an increase in traffic. The site is wholly within Flood Zone 1 and has no concerns regarding surface water flooding. The whole of the site area submitted to the SHLAA database can be utilised.

The site plays no contribution to the character and appearance of the area however; there is a Grade II Listed Building on site. In order to protect the setting of the Listed Building it is proposed that green infrastructure is placed to the south of the site. Within the net developable area the listed part of the building shall be converted for residential use with the earlier parts of the building available for demolition and part of the school area to the west available for redevelopment.

Net Developable Area: 0.489 hectares (over half of the SHLAA site).

Number of Dwellings Generated: fifteen dwellings (0.489 hectares x 32 dwellings per hectare).

Development Principles:

- Conversion of the school and siting and design of development on the site to conserve the significance of heritage assets (listed buildings and scheduled ancient monuments) on the site and their settings;
- Any development proposal should include an Arboricultural survey to ascertain the exact location, species and condition of all trees on site. All healthy trees should be retained and work undertaken to maintain them in a healthy condition;
- Front terraces and all stone boundary walls should be retained as far as possible and restored;
- New build development is restricted to land at the rear (West) of the site;

- Green infrastructure shall be provided on the site to protect the setting of the Grade II Listed Building;
- Ground work assessment may be required as part of the on-site works to investigate areas thought to be of archaeological significance;
- The site is in a prominent location. Development proposals should be carefully and sensitively designed to minimise visual impact on the character and appearance of the area, and include measures to minimise impacts on air quality, noise and light pollution;
- Access to the site is to be gained from the A687;
- Development proposals for this site must accord with local plan policies H2, INF3 and INF6 (which set out requirements for contributions towards affordable housing, education provision and sport, open space and recreation facilities) and all other relevant local plan policies.

Settlement Name: Bradley

Site Number and Address: BR001; Heath Lea and land to rear, Skipton Road, Bradley

Stage 1: Settlement Level Analysis (Sustainability Appraisal)

Site reference, name/address & area	1	2	3	4	5	6	7	8	9	10	11	12	13	14	15	16	17	18	19	20	Summary of Issues and Recommendations	Mitigation and Recommendations
Bradley																						
BR001: Heath Lea and land to rear, Skipton Road, Bradley 0.517ha																					Level 1: Planning permission for 4 houses and access drive, granted January 2016 (11/2015/16057).	

Result: The site does not move past Level 1 acknowledgement, and the site is not suitable to undergo a Sustainability Analysis as the site already has planning permission for the construction of 4 dwelling homes.

Settlement Name: Bradley

Site Number and Address: BR006; Land of West Ings Lane, Bradley

Stage 1: Settlement Level Analysis (Sustainability Appraisal)

Site reference, name/address & area	1	2	3	4	5	6	7	8	9	10	11	12	13	14	15	16	17	18	19	20	Summary of Issues and Recommendations	Mitigation and Recommendations
Bradley																						
BR006 Land of West Ings Lane, Bradley 0.832ha																		·			Level 1: Do not include in pool of site. The site does not contain at least 0.1 hectares of land that is at the lowest risk of flooding. (Flood Zone 1)	

Result: Site does not move past a Level 1 acknowledgement, and the site is not suitable to undergo a Sustainability Analysis as the site has an overall site size less than 0.1 hectares, and/or cannot accommodate five or more dwellings.

Settlement Name: Bradley

Site Number and Address: BR015; Land off Westview Close, Bradley

Stage 1: Settlement Level Analysis (Sustainability Appraisal)

Site reference, name/address & area	1	2	3	4	5	6	7	8	9	10	11	12	13	14	15	16	17	18	19	20	Summary of Issues and Recommendations	Mitigation and Recommendations
Bradley																						
BR015: Land off Westview Close, Bradley 0.067ha																					Level 1: Do not include in pool of sites. The site is under 0.1 hectares in size and is not capable of accommodating at least 5 dwellings.	

Result: Site does not move past a Level 1 acknowledgement, and the site is not suitable to undergo a Sustainability Analysis as the site has an overall site size less than 0.1 hectares, and cannot accommodate five or more dwellings.

Settlement Name: Bradley

Site Number and Address: BR002; Holly Tree House and land to the rear.

Stage 1: Settlement Level Analysis (Sustainability Appraisal)

Site reference, name/address & area	1	2	3	4	5	6	7	8	9	10	11	12	13	14	15	16	17	18	19	20	Summary of Issues and Recommendations	Mitigation and Recommendations
Bradley																						
BR002: Holly Tree House and land to the rear; 0.495 ha.	0	0	+	+	+	+	+		++	0	0	+	+	+	+	0	+	0	+	-	Level 2: This site is located within the built up settlement of Bradley on a mix of brownfield/greenfield land. and is located wholly within Flood Zone 1 and has no concerns with surface water flooding. The site has no direct connection/frontage to a highway maintainable at the public expense (Highways Comments). The site provides no contribution towards the character and appearance of the area.	

Result: Site does not perform to an adequate standard in the Sustainability Analysis, and the site is not deemed sustainable in order to enter the **Pool of**Sites as it has no direct connection/frontage to a highway maintainable at the public expense.

Settlement Name: Bradley

Site Number and Address: BR004; East of Skipton Road adjacent to Middle Beck, Bradley

Stage 1: Settlement Level Analysis (Sustainability Appraisal)

Site reference, name/address & area	1	2	3	4	5	6	7	8	9	10	11	12	13	14	15	16	17	18	19	20	Summary of Issues and Recommendations	Mitigation and Recommendations
Bradley																						
BR004; East of Skipton Road adjacent to Middle Beck; 1.973ha.	0	0	+	+	+	+	+		0	1	-		0	+	+		+	0	+	-	Level 2: This site is located within the built up settlement of Bradley on greenfield land. Access difficulties due to visibility to the right, from the access point, being restricted by the existing building and an access to NYCC standards cannot be formed (Highways Comments). The majority of the site is located within Flood Zone 1, however to the north west of the site there is some Flood Zone 2 and 3 areas. The north of the site provides a strong contribution to the character and appearance of the area, to the south it provides some contribution.	

Result: Site does not perform to an adequate standard in the Sustainability Analysis, and the site is not deemed sustainable in order to enter the **Pool of Sites** as visibility to the right, from the access point is restricted by the existing building, therefore an access up to NYCC standards would not be able to be formed. The site is also located within Flood Zone 2 and 3 areas to the north west, furthermore it plays a strong contribution to the character and appearance of the area.

Settlement Name: Bradley

Site Number and Address: BR007; South west of Matthew Lane, Bradley

Stage 1: Settlement Level Analysis (Sustainability Appraisal)

Site reference, name/address & area	1	2	3	4	5	6	7	8	9	10	11	12	13	14	15	16	17	18	19	20	Summary of Issues and Recommendations	Mitigation and Recommenda tions
Bradley																						
BR007: South west of Matthew Lane; 1.147 ha.	0	0		-		+	0	-	+	-	-	-	0	-	+	-	-	0	+	-	Level 2: Do not include in pool of sites due to the site having unacceptable access, a site requires a 60m x 2 visibility in both directions. Currently this site only has 80m of frontage available. The site provides a strong contribution to the character and appearance of the area. Parts of the north and west of the site are within Flood zone 1 and 3a, there are also some surface water problems to the west of the site. The site is located on the edge of the built settlement and is greenfield land.	

Result: Site does not perform to an adequate standard in the Sustainability Analysis, and the site is not deemed sustainable in order to enter the **Pool of Sites** as the site does not have enough frontage available to create a safe access to NYCC standards, the site also provides a strong contribution to the character and appearance of the area, with parts of the site to the north and west within flood zone 3a. Surface water flooding problems are also present to the west of the site.

Settlement Name: Bradley

Site Number and Address: BR008; Land at College Farm, Bradley

Stage 1: Settlement Level Analysis (Sustainability Appraisal)

Site reference, name/address & area	1	2	3	4	5	6	7	8	9	10	11	12	13	14	15	16	17	18	19	20	Summary of Issues and Recommendations Mitigation and Recommendations
Bradley																					
BR008: Land at College Farm; 0.617 ha.	0	0	+	+	+	+	+		++	0	0	-	0	+	+	0	+	0	+	-	Level 2: The site is located within the built settlement of Bradley and is brownfield land. Do not include in pool of sites due to the site having no direct connection/frontage to a highway maintainable at public expense (Highways Comments). The site does not provide a strong contribution to the character and appearance of the area but it is located next to a listed building. The site is wholly within Flood Zone 1 and has no surface water problems.

Result: Site does not perform to an adequate standard in the Sustainability Analysis, and the site is not deemed sustainable in order to enter the **Pool of Sites** as it has no direct connection/frontage to a highway maintainable at the public expense. The site is also located next to a Listed Building.

Settlement Name: Bradley

Site Number and Address: BR011; Land to east of College Road, Bradley

Stage 1: Settlement Level Analysis (Sustainability Appraisal)

Site reference, name/address & area	1	2	3	4	5	6	7	8	9	10	11	12	13	14	15	16	17	18	19	20	Summary of Issues and Recommendations Mitigation and Recommendations
Bradley																					
BR011: Land to east of College Road; 0.663 ha.	0	0	+	+	+	+	+		++	-	-		0	-	+	-	+	0	+	-	Level 2: The site is located within the built settlement on greenfield land. West side of the site insufficient frontage and the north side has no link to public highway. The site provides a strong contribution to the character and appearance of the area. The site is wholly within Flood Zone 1 and has no surface water flooding.

Result: Site does not perform to an adequate standard in the Sustainability Analysis, and the site is not deemed sustainable in order to enter the **Pool of Sites** as the west side of the site does not have enough frontage available to create a safe access to NYCC standards, to the north of the site there is no link available to a public highway. The site also provides a strong contribution the character and appearance of the area.

Settlement Name: Bradley

Site Number and Address: BR014; Land south of Silsden Road, Bradley

Stage 1: Settlement Level Analysis (Sustainability Appraisal)

Site reference, name/address & area	1	2	3	4	5	6	7	8	9	10	11	12	13	14	15	16	17	18	19	20	Summary of Issues and Recommendations Mitigation and Recommendations
Bradley																					
BR014: Land south of Silsden Road; 0.181 ha.	0	0	+	+	+	+	+		++	-	-	-	0	-	+	-	+	0	+	-	Level 2: To the north side of the site there is insufficient frontage; to the west side there is no link to a public highway. The site provides a strong contribution to the character and appearance of the area. The site is located wholly within Flood Zone 1 and has no concerns in regards to surface water flooding. The site is located on the edge of the settlement on greenfield land.

Result: Site does not perform to an adequate standard in the Sustainability Analysis, and the site is not deemed sustainable in order to enter the **Pool of Sites** as the site to the north does not have enough frontage available to create a safe access to NYCC standards, to the west of the site there is no link available on to a public highway. The site provides a strong contribution to the character and appearance of the area.

Settlement Name: Bradley

Site Number and Address: BR005; South of Lidget Road, Bradley

Stage 1: Settlement Level Analysis (Sustainability Appraisal)

	Sus	taina	bility	Appra	aisal (Objec	tives															
Site reference, name/address & area Bradley	1	2	3	4	5	6	7	8	9	10	11	12	13	14	15	16	17	18	19	20	Summary of Issues and Recommendations	Mitigation and Recommendations
BR005; South of Lidget Road; 0.63 ha.	0	0	+	+	+	+	+	+	++		0	-	0	+	+	+	+	0	+	-	Level 3: Access is acceptable onto Lidget Road, however minor works may be required to extend existing footway/street lighting to serve the site The site does provide a strong contribution to the conservation area, however it is not located within close proximity to any listed buildings. Bradley Neighbourhood Plan does identify the site as open green space. The site is wholly within Flood Zone 1 and has no surface water flooding concerns. The site is located within the built settlement on a greenfield site.	5a, 5b, 6, 7, 9

Site performs satisfactorily in the Sustainability Analysis. The site is deemed sustainable in order to enter the **Pool of Sites** (with mitigation measures and recommendations). The site is a candidate for the Preferred Sites list for Bradley, subject to Stage 2 analysis below, and also a possible comparison of the site's merits with other sustainable sites in Bradley if a surplus of sites exists.

Stage 2: District Level Analysis

(I) Viability of Affordable Housing Provision

A.	The site is likely to deliver 11 or more dwellings (irrespective of being in a designated rural area or not). Affordable housing on site is obtained.	Yes
В.	The site is in a designated rural area, and is likely to deliver 6 or more dwellings. A financial contribution towards affordable housing is obtained.	
C.	The site is unlikely to deliver affordable housing (either less than 11 dwellings is likely and the site is not in a designated rural area, or less than six dwellings is likely in a designated rural area).	

(II) Site Proximity to Designated Landscape Features

	Site is likely to have potential to harm the special qualities of the designated landscapes of the YDNP or the AONB, and any harm cannot be mitigated against.	No
B.	The location of the site in the context of the settlement (i.e. north-west, central, south-east, etc.; this gives an indication of relative	Central
	proximity to YDNP or AONB, whichever is the nearest).	

(III) Site Proximity to Designated Natural Environment Features

A.	Site is likely to have potential to harm the special qualities of the designated landscapes of the SPA, SAC or Ramsar, and any harm	No
	cannot be mitigated against.	
В.	The location of the site in the context of the settlement (i.e. north-west, central, south-east, etc.; this gives an indication of relative	Central
	proximity to a SPA, SAC or Ramsar, whichever is the nearest).	

(IV) Site Position in relation to Health & Safety Executive (HSE) Zone

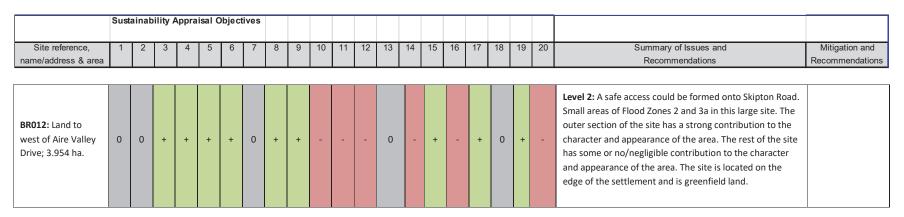
А	A. The site lies in the outer Health & Safety Executive zone, or not in an HSE zone.	Yes
В	3. The site lies in the Health & Safety Executive middle zone.	
С	C. The site lies in the Health & Safety Executive inner zone.	

Result: The site passes all four District Level Analyses. After a comparison with other Pool of Site options in Bradley, the site is not considered suitable as one of the **Preferred Sites** in this settlement as it is an open greenfield site in the middle of the village which makes a strong contribution to the Conservation Area. Residential development of this site may be inappropriate in the context of Bradley's current housing requirements.

Settlement Name: Bradley

Site Number and Address: BR012; Land to west of Aire Valley Drive, Bradley

Stage 1: Settlement Level Analysis (Sustainability Appraisal)



Site performs satisfactorily in the Sustainability Analysis. The site is deemed sustainable in order to enter the **Pool of Sites** (with mitigation measures and recommendations). The site is a candidate for the Preferred Sites list for Bradley, subject to Stage 2 analysis below, and also a possible comparison of the site's merits with other sustainable sites in Bradley if a surplus of sites exists.

Stage 2: District Level Analysis

(I) Viability of Affordable Housing Provision

A.	The site is likely to deliver 11 or more dwellings (irrespective of being in a designated rural area or not). Affordable housing on site is obtained.	Yes
В.	The site is in a designated rural area, and is likely to deliver 6 or more dwellings. A financial contribution towards affordable housing is obtained.	
C.	The site is unlikely to deliver affordable housing (either less than 11 dwellings is likely and the site is not in a designated rural area, or less than six dwellings is likely in a designated rural area).	

(II) Site Proximity to Designated Landscape Features

A.	Site is likely to have potential to harm the special qualities of the designated landscapes of the YDNP or the AONB, and any harm cannot be mitigated against.	No
В.	The location of the site in the context of the settlement (i.e. north-west, central, south-east, etc.; this gives an indication of relative	West
	proximity to YDNP or AONB, whichever is the nearest).	

(III) Site Proximity to Designated Natural Environment Features

A. Site is likely to have potential to harm the special qualities of the designated landscapes of the SPA, SAC or Ramsar, and any harm cannot be mitigated against.	No
B. The location of the site in the context of the settlement (i.e. north-west, central, south-east, etc.; this gives an indication of relative proximity to a SPA, SAC or Ramsar, whichever is the nearest).	West

(IV) Site Position in relation to Health & Safety Executive (HSE) Zone

A. The site lies in the outer Health & Safety Executive zone, or not in an HSE zone.	Yes
B. The site lies in the Health & Safety Executive middle zone.	
C. The site lies in the Health & Safety Executive inner zone.	

Result: The site passes all four District Level Analyses. After a comparison with other Pool of Site options in Bradley, the site is not considered suitable as one of the **Preferred Sites** in this settlement as other sites in Bradley perform better when the site assessment process is applied. Residential development of this site would represent a significant extension to the village which may be inappropriate in the context of Bradley's current housing requirements.

Settlement Name: Bradley

Site Number and Address: BR013; Land south west of Crag Lane, Bradley

Stage 1: Settlement Level Analysis (Sustainability Appraisal)

Site reference, name/address & area	1	2	3	4	5	6	7	8	9	10	11	12	13	14	15	16	17	18	19	20	Summary of Issues and Recommendations	Mitigation and Recommendations
Bradley																						
BR013: Land south west of Crag Lane; 0.452 ha.	0	0	+	+	+	+	0	0	++	-	-	-	0	-	+	-	+	0	+	-	Level 3: Minor works would need to be completed in order for the access to be safe. The site provides a strong contribution to the character and appearance of the area. The site is wholly within Flood Zone 1 and has no surface water flooding concerns. The site is located on the edge of the settlement on greenfield land.	5a, 5b, 7, 9

Site performs satisfactorily in the Sustainability Analysis. The site is deemed sustainable in order to enter the **Pool of Sites** (with mitigation measures and recommendations). The site is a candidate for the Preferred Sites list for Bradley, subject to Stage 2 analysis below, and also a possible comparison of the site's merits with other sustainable sites in Bradley if a surplus of sites exists.

Stage 2: District Level Analysis

(I) Viability of Affordable Housing Provision

A	. The site is likely to deliver 11 or more dwellings (irrespective of being in a designated rural area or not). Affordable housing on site is obtained.	Yes
В.	. The site is in a designated rural area, and is likely to deliver 6 or more dwellings. A financial contribution towards affordable housing is obtained.	
C.	The site is unlikely to deliver affordable housing (either less than 11 dwellings is likely and the site is not in a designated rural area, or less than six dwellings is likely in a designated rural area).	

(II) Site Proximity to Designated Landscape Features

A.	Site is likely to have potential to harm the special qualities of the designated landscapes of the YDNP or the AONB, and any harm cannot be mitigated against.	No
В.	The location of the site in the context of the settlement (i.e. north-west, central, south-east, etc.; this gives an indication of relative	South
	proximity to YDNP or AONB, whichever is the nearest).	

(III) Site Proximity to Designated Natural Environment Features

,	. Site is likely to have potential to harm the special qualities of the designated landscapes of the SPA, SAC or Ramsar, and any hard cannot be mitigated against.	m No
	camot be mitigated against.	
1	. The location of the site in the context of the settlement (i.e. north-west, central, south-east, etc.; this gives an indication of relative	South
	proximity to a SPA, SAC or Ramsar, whichever is the nearest).	

(IV) Site Position in relation to Health & Safety Executive (HSE) Zone

A. The site lies in the outer Health & Safety Executive zone, or not in an HSE zone.	Yes
B. The site lies in the Health & Safety Executive middle zone.	
C. The site lies in the Health & Safety Executive inner zone.	

Result: The site passes all four District Level Analyses. After a comparison with other Pool of Site options in Bradley, the site is not considered suitable as one of the **Preferred Sites** in this settlement as the site makes a strong contribution to the character of the Conservation Area and other sites in Bradley perform better when the site assessment process is applied. Residential development of this site may be inappropriate in the context of Bradley's current housing requirements.

Settlement Name: Bradley

Site Number and Address: BR016; Land to the west of Gilders and Langholme, Skipton Road, Bradley

Stage 1: Settlement Level Analysis (Sustainability Appraisal)

	Sus	tainal	oility	Appra	aisal	Objec	tives															
Site reference, name/address & area Bradley	1	2	3	4	5	6	7	8	9	10	11	12	13	14	15	16	17	18	19	20	Summary of Issues and Recommendations	Mitigation and Recommendation
BR016: Land to the west of Gilders and Langholme, Skipton Road; 1.28ha.	0	0	+	+	+	+	0	+	++	0	0	0	+	-	+	0	+	+	+	-	Level 3: Sufficient frontage is available on site to allow for a safe access. The site is entirely within Flood Zone 1. To ensure the sustainability of the site in terms of connectivity to the village, it is recommended that the southern section of the site is developed only. The site provides a strong contribution to the character and appearance of the area, to the south east of the site it provides some or no/negligible contribution to the character and appearance of the area. The site is located on the edge of the settlement and is greenfield land.	5a, 5b, 7, & 9

Site performs satisfactorily in the Sustainability Analysis. The site is deemed sustainable in order to enter the **Pool of Sites** (with mitigation measures and recommendations). The site is a candidate for the Preferred Sites list for Bradley, subject to Stage 2 analysis below, and also a possible comparison of the site's merits with other sustainable sites in Bradley if a surplus of sites exists.

Stage 2: District Level Analysis

	(1	1)	Viability of Affordable Housing	Provision
--	----	----	---------------------------------	-----------

A.	The site is likely to deliver 11 or more dwellings (irrespective of being in a designated rural area or not). Affordable housing on site is obtained.	Yes
В.	The site is in a designated rural area, and is likely to deliver 6 or more dwellings. A financial contribution towards affordable housing is obtained.	
C.	The site is unlikely to deliver affordable housing (either less than 11 dwellings is likely and the site is not in a designated rural area, or less than six dwellings is likely in a designated rural area).	

(II) Site Proximity to Designated Landscape Features

	A.	Site is likely to have potential to harm the special qualities of the designated landscapes of the YDNP or the AONB, and any harm cannot be mitigated against.	No
İ	В.	The location of the site in the context of the settlement (i.e. north-west, central, south-east, etc.; this gives an indication of relative	North
l		proximity to YDNP or AONB, whichever is the nearest).	

(III) Site Proximity to Designated Natural Environment Features

A	. Site is likely to have potential to harm the special qualities of the designated landscapes of the SPA, SAC or Ramsar, and any harm cannot be mitigated against.	No
В.	The location of the site in the context of the settlement (i.e. north-west, central, south-east, etc.; this gives an indication of relative proximity to a SPA, SAC or Ramsar, whichever is the nearest).	North

(IV) Site Position in relation to Health & Safety Executive (HSE) Zone

A. The site lies in the outer Health & Safety Executive zone, or not in an HSE zone.	Yes
B. The site lies in the Health & Safety Executive middle zone.	

C. The site lies in the Health & Safety Executive inner zone.

Result: The site passes all four District Level Analyses. After a comparison with other Pool of Site options in Bradley, the site is considered suitable as one of the **Preferred Sites** in this settlement.

Narrative of Site Analysis

Site BR016 has numerous positive aspects which have determined the site's selection as a Preferred Site. The site is adjacent to the village centre and has good access and sight lines in both directions. The site also performs satisfactorily regarding the District level analysis. This site also conforms with the choice of the draft Bradley Neighbourhood Plan.

Considering the rising land to the north of the site and the current level of housing need in Bradley, the northern section of the submitted site is not needed.

Net Developable Area: 0.77 hectares (southern part of available SHLAA site).

Number of Dwellings Generated: 25 dwellings (0.77 hectares x 32 dwellings per hectare).

Expected Delivery Timeframe of the 2012-2032 Plan Period: Short term within the next 5 years.

Development Principles:

- Siting and design of development on the site to conserve the significance of conservation area setting;
- The site is in a prominent location. Development proposals should be carefully and sensitively designed to minimise visual impact on the character and appearance of the area, and include measures to minimise impacts on air quality, noise and light pollution quality, noise pollution;
- Ground work assessment will be required as part of the on-site works to investigate areas thought to be of archaeological significance;
- Access to the site is to be gained from Skipton Road;

Settlement Name: Rathmell

Site Number and Address: RA001; Hollins Croft.

Stage 1: Settlement Level Analysis (Sustainability Appraisal)

	Sust	ainab	oility /	Appra	isal C	Object	ives															
Site reference, name/address & area	1	2	3	4	5	6	7	8	9	10	11	12	13	14	15	16	17	18	19	20	Summary of Issues and Recommendations	Mitigation and Recommendations
						,														ı		
RA001; Hollins Croft; 0.774 ha.																					Level 1: Site is not located in a settlement within the designated Spatial Strategy hierarchy of Craven.	N/A

Settlement Name: Rathmell

Site Number and Address: RA003; Land north of Hesley Lane.

Stage 1: Settlement Level Analysis (Sustainability Appraisal)

	Susta	inabi	lity Ap	prai	sal O	bjecti	ives															
Site reference,	1	2	3	4	5	6	7	8	9	10	11	12	13	14	15	16	17	18	19	20	Summary of Issues and	Mitigation and
name/address & area																					Rec om mendations	Recommendations
RA003; Land north of																					Level 1: Site is not located in a settlement within the designated	N/A

Settlement Name: Rathmell

Site Number and Address: RA004; Land to southwest of Gooselands.

Stage 1: Settlement Level Analysis (Sustainability Appraisal)

	Sust	ainab	oility /	Appra	isal (Object	ives															
Site reference, name/address & area	1	2	3	4	5	6	7	8	9	10	11	12	13	14	15	16	17	18	19	20	Summary of Issues and Recommendations	Mitigation and Recommendations
			1				1	1	ı			1							ı	1		
RA004; Land to southwest of Gooselands; 0.218 ha.																					Level 1: Site is not located in a settlement within the designated Spatial Strategy hierarchy of Craven.	N/A

Settlement Name: Rathmell

Site Number and Address: RA005; Land to the north of Fairways, Helsey Lane.

Stage 1: Settlement Level Analysis (Sustainability Appraisal)

	Sust	ainab	oility /	Appra	isal C	Object	ives															
Site reference,	1	2	3	4	5	6	7	8	9	10	11	12	13	14	15	16	17	18	19	20	Summary of Issues and	Mitigation and
name/address & area																					Recommendations	Recommendations
RA005; Land to the north of Fairways, Helsey Lane; 0.154 ha.																					Level 1: Site is not located in a settlement within the designated Spatial Strategy hierarchy of Craven.	N/A

Settlement Name: Rathmell

Site Number and Address: RA006; Land to north of Beautry House, Main Street.

Stage 1: Settlement Level Analysis (Sustainability Appraisal)

	Sust	ainab	ility A	Appra	isal	Objec	tives															
Site reference,	1	2	3	4	5	6	7	8	9	10	11	12	13	14	15	16	17	18	19	20	Summary of Issues and	Mitigation and
name/address & area																					Rec om mendations	Recommendations
RA006; Land to north of Beautry House, Main Street; 0.794 ha.																					Level 1: Site is not located in a settlement within the designated Spatial Strategy hierarchy of Craven.	N/A

Settlement Name: Cononley

Site Number and Address: CN005; East of Meadow Close and at Moorfoot Lane, Cononley.

Stage 1: Settlement Level Analysis (Sustainability Appraisal)

Site reference, name/address & area	1	2	3	4	5	6	7	8	9	10	11	12	13	14	15	16	17	18	19	20	Summary of Issues and Recommendations	Mitigation and Recommendations
Cononley																						
CN005: East of Meadow Close and at Moorfoot Lane, Cononley 1.332ha.																					Planning Permission approved (21/2014/14241): Fifteen dwellings and new access approved June 2014. 21/2015/15985: Outline application for construction of 4no houses and garages off Meadow Lane/Moorfoot Lane approved December 2015.	

Result: Site does not move past a Level 1 acknowledgement, and the site is not suitable to undergo a Sustainability Analysis as the site already has planning permission for the construction of 15 dwellings and new access. There is also a further outline application for the construction of 4 houses and garages.

Settlement Name: Cononley

Site Number and Address: CN008; Land at High Woodside, Woodside Lane, Cononley.

Stage 1: Settlement Level Analysis (Sustainability Appraisal)

Site reference, name/address & area	1	2	3	4	5	6	7	8	9	10	11	12	13	14	15	16	17	18	19	20	Summary of Issues and Recommendations Mitigation and Recommendations
Cononley																					
CN008: Land at High Woodside, Woodside Lane, Cononley 0.671 ha.																					Level 1: The site is not located within, adjoining or adjacent to a principal town, key service centre, local service centre or service village identified in the local plan settlement hierarchy.

Result: Site does not move past a Level 1 acknowledgement, and the site is not suitable to undergo a Sustainability Analysis as the site is not located within, adjoining or adjacent to a principal town, key service centre, local service centre or service village identified in the local plan settlement hierarchy.

Settlement Name: Cononley

Site Number and Address: CN010; land at Netherghyll Lane, Cononley.

Stage 1: Settlement Level Analysis (Sustainability Appraisal)

Site reference, name/address & area	1	2	3	4	5	6	7	8	9	10	11	12	13	14	15	16	17	18	19	20	Summary of Issues and Recommendations Mitigation and Recommendations
Cononley																					
CN010: Land at Netherghyll Lane, Cononley 0.774 ha																					Level 1: The site is not located within, adjoining or adjacent to a principal town, key service centre, local service centre or service village identified in the local plan settlement hierarchy.

Result: Site does not move past a Level 1 acknowledgement, and the site is not suitable to undergo a Sustainability Analysis as the site is not located within, adjoining or adjacent to a principal town, key service centre, local service centre or service village identified in the local plan settlement hierarchy.

Settlement Name: Cononley

Site Number and Address: CN014; Garage site off Meadow Croft, Cononley.

Stage 1: Settlement Level Analysis (Sustainability Appraisal)

Site reference, name/address & area	1	2	3	4	5	6	7	8	9	10	11	12	13	14	15	16	17	18	19	20	Summary of Issues and Recommendations	Mitigation and Recommendations
Cononley																						
CN014: Garage site off Meadow Croft, Cononley 0.121ha																					Level 1: Planning Permission approved (21/2014/14335): 4 two bed dwellings with associated car parking approved March 2014	

Result: Site does not move past a Level 1 acknowledgement, and the site is not suitable to undergo a Sustainability Analysis as the site already has planning permission for the construction of 4 dwellings.

Settlement Name: Cononley

Site Number and Address: CN015; St John's Methodist Church, Main Street.

Stage 1: Settlement Level Analysis (Sustainability Appraisal)

Site reference, name/address & area	1	2	3	4	5	6	7	8	9	10	11	12	13	14	15	16	17	18	19	20	Summary of Issues and Recommendations	Mitigation and Recommendations
Cononley																						
CN015: St John's Methodist Church, Main Street 0.111ha																					Level 1: Planning Permission approved (21/2010/10484): Demolition of building and construction of 6 dwellings including access and parking permitted October 2010. (21/2013/13321): An application to supersede 21/2010/10484 was then approved in April 2013 for the demolition of the existing building and the construction of 4 dwelling houses.	

Result: Site does not move past a Level 1 acknowledgement, and the site is not suitable to undergo a Sustainability Analysis as the site already has planning permission for the construction of 4 dwelling houses.

Settlement Name: Cononley

Site Number and Address: CN016; Land at Beech Mount Drive, Off Main Street, Cononley.

Stage 1: Settlement Level Analysis (Sustainability Appraisal)

Site reference, name/address & area	1	2	3	4	5	6	7	8	9	10	11	12	13	14	15	16	17	18	19	20	Summary of Issues and Recommendations Mitigation and Recommendations
Cononley																					
CN016: Land at Beech Mount Drive, Off Main Street, Cononley 0.078 ha																					Level 1: Do not include in pool of sites. The site is under 0.1 hectares in size and is not capable of accommodating at least 5 dwellings.

Result: Site does not move past a Level 1 acknowledgement, and the site is not suitable to undergo a Sustainability Analysis as the site has an overall site size less than 0.1 hectares, and cannot accommodate five or more dwellings.

Settlement Name: Cononley

Site Number and Address: CN002; Land to the south of Netherghyll Lane, Cononley.

Stage 1: Settlement Level Analysis (Sustainability Appraisal)

Site reference, name/address & area	1	2	3	4	5	6	7	8	9	10	11	12	13	14	15	16	17	18	19	20	Summary of Issues and Recommendations Mitigation and Recommendations
Cononley																					
CN002 Land to the south of Netherghyll Lane 1.155ha	0	0	+	+	+	+	0		-	0	-	-	0	-	+	+	+	0	+	-	Level 2: Do not include in pool of sites, access of acceptable standards is not achievable. Site is greenfield on the edge of the settlement. North of the site is within flood zone 3a and within an area at high risk of surface water flooding. 2016 CA Assessment identifies this area containing open space that makes a strong contribution to the character and appearance of the Conservation Area and has general views. Site is within a minerals safeguarded area.

Result: Site does not perform to an adequate standard in the Sustainability Analysis, and the site is not deemed sustainable in order to enter the **Pool of Sites** as the site cannot achieve access of an acceptable standard. The site also provides a strong contribution to the character and appearance of the Conservation Area.

Settlement Name: Cononley

Site Number and Address: CN004; Land off Crosshills Road, Cononley.

Stage 1: Settlement Level Analysis (Sustainability Appraisal)

Site reference, name/address & area	1	2	3	4	5	6	7	8	9	10	11	12	13	14	15	16	17	18	19	20	Summary of Issues and Recommendations Mitigation and Recommendations
Cononley																					
CN004 Land off Crosshills Road, Cononley 00.47ha.	0	0	+	+	+	+	0	1	+	0	-	-	0	-	+	+	+	0	+	+	Level 2: Do not include in pool of sites, access of acceptable standards is not achievable. Site is greenfield on the edge of the settlement. Site is within flood zone 1, adjacent to flood zone 2 & 3a and adjacent to area at high risk of surface water flooding. 2016 CA Assessment identifies this area containing open space that makes a strong contribution to the character and appearance of the Conservation Area, it also has views towards a feature.

Result: Site does not perform to an adequate standard in the Sustainability Analysis, and the site is not deemed sustainable in order to enter the **Pool of Sites** as the site lacks suitable access. The site also provides a strong contribution to the character and appearance of the Conservation Area.

Settlement Name: Cononley

Site Number and Address: CN007; Land south east of Shady Lane, Cononley.

Stage 1: Settlement Level Analysis (Sustainability Appraisal)

Site reference, name/address & area	1	2	3	4	5	6	7	8	9	10	11	12	13	14	15	16	17	18	19	20	Summary of Issues and Recommendations Mitigation and Recommendations
Cononley																					
CN007 Land south east of Shady Lane, Cononley 1.051 ha.	0	0	+	+	+	+	0		+	0			0	-	+	+	+	0	+	-	Level 2: Do not include in pool of sites, access of acceptable standards is not achievable. Site is greenfield on the edge of the settlement. Site is within flood zone 1 and adjacent to area at risk of surface water flooding. 2016 CA Assessment identifies this area containing open space that makes some contribution to the character and appearance of the Conservation Area. Site is within a minerals safeguarded area.

Result: Site does not perform to an adequate standard in the Sustainability Analysis, and the site is not deemed sustainable in order to enter the **Pool of Sites** as the site cannot achieve access of an acceptable standard.

Settlement Name: Cononley

Site Number and Address: CN012; Land to the west of Cedarville, Netherghyll Lane.

Stage 1: Settlement Level Analysis (Sustainability Appraisal)

Site reference, name/address & area	1	2	3	4	5	6	7	8	9	10	11	12	13	14	15	16	17	18	19	20	Summary of Issues and Recommendations Mitigation and Recommendations
Cononley																					
CN012 Land to the west of Cedarville, Netherghyll Lane 0.111ha	0	0	+	+	+	+	0	+	-	0	_	-	0	-	+	+	+	0	+	-	Level 2. Site is greenfield on the edge of the settlement. Part of site is within flood zone 3a and within an area at high risk from surface water flooding. 2016 CA Assessment identifies this area containing open space that makes a strong contribution to the character and appearance of the Conservation Area and has dynamic views. NYCC Highways would require the extension of the existing foot / street lighting system for the settlement to serve this development, therefore an opportunity exists to improve connectivity. Site is within a minerals safeguarded area.

Result: Site does not perform to an adequate standard in the Sustainability Analysis, and the site is not deemed sustainable in order to enter the **Pool of Sites** as the site is at high risk of surface water flooding and part of the site is within flood zone 3a. This area also plays a strong contribution to the character and appearance of the Conservation Area. Highways would require an extension to the existing foot/street lighting system for the settlement to serve this development; the site is also within a minerals safeguarded area.

Settlement Name: Cononley

Site Number and Address: CN009; Land south east of Crag View, Cononley.

Stage 1: Settlement Level Analysis (Sustainability Appraisal)

Site reference, name/address & area	1	2	3	4	5	6	7	8	9	10	11	12	13	14	15	16	17	18	19	20	Summary of Issues and Recommendations	Mitigation and Recommendations
Cononley																						
CN009 Land south east of Crag View, Cononley 0.741 ha.	0	0		-		+	0	+	++	0	-	-	0	-	+	-	-	0	+	+	Level 3: Site is detached form the built up area with no current footpath links to the village centre. Site is within flood zone 1. NYCC Highways would require the extension of the existing foot / street lighting system for the settlement to serve this development, therefore an opportunity exists to improve connectivity. However, as the site is on the detached from the built up area there will still be a need to travel. 2016 CA Assessment identifies this area containing open space that makes a strong contribution to the character and appearance of the Conservation Area. The site also has dynamic views.	5a, 5b,7,9

Result: Site performs satisfactorily in the Sustainability Analysis. The site is deemed sustainable in order to enter the **Pool of Sites** (with mitigation measures and recommendations). The site is a candidate for the Preferred Sites list for Cononley, subject to Stage 2 analysis below, and also a possible comparison of the site's merits with other sustainable sites in Cononley if a surplus of sites exists.

Stage 2: District Level Analysis

(I) Viability of Affordable Housing Provision

A.	The site is likely to deliver 11 or more dwellings (irrespective of being in a designated rural area or not). Affordable housing on site is obtained.	Yes
В.	The site is in a designated rural area, and is likely to deliver 6 or more dwellings. A financial contribution towards affordable housing is obtained.	
C.	The site is unlikely to deliver affordable housing (either less than 11 dwellings is likely and the site is not in a designated rural area, or less than six dwellings is likely in a designated rural area).	

(II) Site Proximity to Designated Landscape Features

1	Site is likely to have potential to harm the special qualities of the designated landscapes of the YDNP or the AONB, and any harm cannot be mitigated against.	No
В.	The location of the site in the context of the settlement (i.e. north-west, central, south-east, etc.; this gives an indication of relative	South-East
	proximity to YDNP or AONB, whichever is the nearest).	

(III) Site Proximity to Designated Natural Environment Features

A.	Site is likely to have potential to harm the special qualities of the designated landscapes of the SPA, SAC or Ramsar, and any harm	No
	cannot be mitigated against.	
В.	The location of the site in the context of the settlement (i.e. north-west, central, south-east, etc.; this gives an indication of relative	South-East
	proximity to a SPA, SAC or Ramsar, whichever is the nearest).	

(IV) Site Position in relation to Health & Safety Executive (HSE) Zone

A. The site lies in the outer Health & Safety Executive zone, or not in an HSE zone.	Yes
B. The site lies in the Health & Safety Executive middle zone.	
C. The site lies in the Health & Safety Executive inner zone.	

Result: The site passes all four of the District Level Analyses. After a comparison with other Pool of Site options in Cononley, the site is not considered suitable as one of the **Preferred Sites** in this settlement. This is due to the allocation of CN006 which will cover the housing need for the area and therefore no further sites will need to be allocated for housing within Cononley.

Settlement Name: Cononley

Site Number and Address: CN011; Land to west of Skipton Road, Cononley.

Stage 1: Settlement Level Analysis (Sustainability Appraisal)

Site reference, name/address & area	1	2	3	4	5	6	7	8	9	10	11	12	13	14	15	16	17	18	19	20	Summary of Issues and Recommendations	Mitigation and Recommendations
Cononley																						
CN011 Land to west of Skipton Road, Cononley 0.198 ha.	0	0	+	+	+	+	0	+	++	0	-	-	0	-	+	+	+	0	+	-	Level 3: Site is greenfield on the edge of the settlement. Site is within flood zone 1 and not adjacent or within an area at risk from surface water flooding. 2016 CA Assessment identifies this area containing open space that makes a strong contribution to the character and appearance of the Conservation Area. Site is within a minerals safeguarded area. Access is acceptable onto Skipton Road towards the northern side of the site, minor works may be required to extend existing footway/ street lighting to serve the site.	5a,5b, 7,9

Result: Site performs satisfactorily in the Sustainability Analysis. The site is deemed sustainable in order to enter the **Pool of Sites** (with mitigation measures and recommendations). The site is a candidate for the Preferred Sites list for Cononley, subject to Stage 2 analysis below, and also a possible comparison of the site's merits with other sustainable sites in Cononley if a surplus of sites exists.

Stage 2: District Level Analysis

(I) Viability of Affordable Housing Provision

А	. The site is likely to deliver 11 or more dwellings (irrespective of being in a designated rural area or not). Affordable housing on site is obtained.	
В	. The site is in a designated rural area, and is likely to deliver 6 or more dwellings. A financial contribution towards affordable housing is obtained.	
С	. The site is unlikely to deliver affordable housing (either less than 11 dwellings is likely and the site is not in a designated rural area, or less than six dwellings is likely in a designated rural area).	Yes

(II) Site Proximity to Designated Landscape Features

A.	Site is likely to have potential to harm the special qualities of the designated landscapes of the YDNP or the AONB, and any harm cannot be mitigated against.	No
В.	The location of the site in the context of the settlement (i.e. north-west, central, south-east, etc.; this gives an indication of relative	North-West
	proximity to YDNP or AONB, whichever is the nearest).	

(III) Site Proximity to Designated Natural Environment Features

A. Site is likely to have potential to harm the special qualities of the designated landscapes of the SPA, SAC or Ramsar, an cannot be mitigated against.	nd any harm No
B. The location of the site in the context of the settlement (i.e. north-west, central, south-east, etc.; this gives an indication of proximity to a SPA, SAC or Ramsar, whichever is the nearest).	relative North-West

(IV) Site Position in relation to Health & Safety Executive (HSE) Zone

A. The site lies in the outer Health & Safety Executive zone, or not in an HSE zone.	Yes
B. The site lies in the Health & Safety Executive middle zone.	
C. The site lies in the Health & Safety Executive inner zone.	

Result: The site passes all four of the District Level Analyses. After a comparison with other Pool of Site options in Cononley, the site is not considered suitable as one of the **Preferred Sites** in this settlement. This is due to the allocation of CN006 which will cover the housing need for the area and therefore no further sites will need to be allocated for housing within Cononley.

Settlement Name: Cononley

Site Number and Address: CN019; Land at junction of Cross Hills Road and railway, Cononley.

Stage 1: Settlement Level Analysis (Sustainability Appraisal)

Site reference, name/address & area	1	2	3	4	5	6	7	8	9	10	11	12	13	14	15	16	17	18	19	20	Summary of Issues and Recommendations Mitigation and Recommendation	
Cononley																						
CN019 Land at junction of Cross Hills Road and railway, Cononley 0.725 ha	0	0		-		+	0	+		0	-		0	-	+	-	-	0	+	+	Level 3: Site is detached from the built up area with no current footpath links to the village centre. Site is greenfield on the edge of the settlement. Part of site is within flood zone 3a and within an area at risk from surface water flooding. NYCC Highways would require the extension of the existing foot / street lighting system for the settlement to serve this development, therefore an opportunity exists to improve connectivity. Acceptable access can be achieved to the site, although there still will be a need to travel due to the site being on the edge of the settlement. 2016 CA Assessment identifies this area containing open space that makes a strong contribution to the character and appearance of the Conservation Area, the site also has dynamic views.	

Result: Site performs satisfactorily in the Sustainability Analysis. The site is deemed sustainable in order to enter the **Pool of Sites** (with mitigation measures and recommendations). The site is a candidate for the Preferred Sites list for Cononley, subject to Stage 2 analysis below, and also a possible comparison of the site's merits with other sustainable sites in Cononley if a surplus of sites exists.

Stage 2: District Level Analysis

(I) Viability of Affordable Housing Provision

А	. The site is likely to deliver 11 or more dwellings (irrespective of being in a designated rural area or not). Affordable housing on site is obtained.	Yes
В		
С	The site is unlikely to deliver affordable housing (either less than 11 dwellings is likely and the site is not in a designated rural area, or less than six dwellings is likely in a designated rural area).	

(II) Site Proximity to Designated Landscape Features

A. Site is likely to have potential to harm the special qualities cannot be mitigated against.	of the designated landscapes of the YDNP or the AONB, and any harm	No
B. The location of the site in the context of the settlement (i.e. no	orth-west, central, south-east, etc.; this gives an indication of relative	South-East
proximity to YDNP or AONB, whichever is the nearest).		

(III) Site Proximity to Designated Natural Environment Features

A.	Site is likely to have potential to harm the special qualities of the designated landscapes of the SPA, SAC or Ramsar, and any harm	No
	cannot be mitigated against.	
В.	The location of the site in the context of the settlement (i.e. north-west, central, south-east, etc.; this gives an indication of relative	South-East
	proximity to a SPA, SAC or Ramsar, whichever is the nearest).	

(IV) Site Position in relation to Health & Safety Executive (HSE) Zone

А	. The site lies in the outer Health & Safety Executive zone, or not in an HSE zone.	Yes
В	. The site lies in the Health & Safety Executive middle zone.	
C	. The site lies in the Health & Safety Executive inner zone.	

Result: The site passes all four of the District Level Analyses. After a comparison with other Pool of Site options in Cononley, the site is not considered suitable as one of the **Preferred Sites** in this settlement. This is due to the allocation of CN006 which will cover the housing need for the area and therefore no further sites will need to be allocated for housing within Cononley.

Settlement Name: Cononley

Site Number and Address: CN006; Station Works, north of Cononley Lane, Cononley.

Stage 1: Settlement Level Analysis (Sustainability Appraisal)

Site reference, name/address & area	1	2	3	4	5	6	7	8	9	10	11	12	13	14	15	16	17	18	19	20	Summary of Issues and Recommendations	Mitigation and Recommendations
Cononley																						
CN006 Station Works, north of Cononley Lane, Cononley 2.168ha.	-	-	+	+	+	+	0	+	0	0	+	-	0	-	+	+	+	+	+	+	Level 3: Access to the site is deemed to be acceptable subject to some improvements. A small portion of the site to the east is located within Flood Zones 3a and 3b. Surface water flooding is found within the centre of the site but this is only slight. This site has a strong contribution towards the character and appearance of the area. Within the Heritage Impact Assessment 2016 it is identified that the conversion of the historic mill buildings, the demolition of the buildings of neutral or negative heritage interest and the redevelopment of the site has the potential to deliver Large Beneficial Impacts on the setting of the Conservation Area. Within the Employment Land Review it is recommended that the site is allocated for mixed use opportunity, therefore although there will be some loss of employment space some will be retained through a mixed use development. The site is located on the opposite side of the railway lines and is a brownfield site.	1b, 2, 5a, 5b, 6, 7, 8 & 9

2

Stage 2: District Level Analysis

(I) Viability of Affordable Housing Provision

А	. The site is likely to deliver 11 or more dwellings (irrespective of being in a designated rural area or not). Affordable housing on site is obtained.	Yes
В	. The site is in a designated rural area, and is likely to deliver 6 or more dwellings. A financial contribution towards affordable housing is obtained.	
С	The site is unlikely to deliver affordable housing (either less than 11 dwellings is likely and the site is not in a designated rural area, or less than six dwellings is likely in a designated rural area).	

(II) Site Proximity to Designated Landscape Features

A.	. Site is likely to have potential to harm the special qualities of the designated landscapes of the YDNP or the AONB, and any harm cannot be mitigated against.	No
B.	The location of the site in the context of the settlement (i.e. north-west, central, south-east, etc.; this gives an indication of relative	East
	proximity to YDNP or AONB, whichever is the nearest).	

(III) Site Proximity to Designated Natural Environment Features

Α.	. Site is likely to have potential to harm the special qualities of the designated landscapes of the SPA, SAC or Ramsar, and any harm cannot be mitigated against.	No
В.	The location of the site in the context of the settlement (i.e. north-west, central, south-east, etc.; this gives an indication of relative proximity to a SPA, SAC or Ramsar, whichever is the nearest).	East

(IV) Site Position in relation to Health & Safety Executive (HSE) Zone

A. The site lies in the outer Health & Safety Executive zone, or not in an HSE zone.	Yes
B. The site lies in the Health & Safety Executive middle zone.	
C. The site lies in the Health & Safety Executive inner zone.	

Result: The site passes all four District Level Analyses. After a comparison with other Pool of Site options in Cononley, the site is considered suitable as one of the **Preferred Sites** in this settlement.

Narrative of Site Analysis

Site CN006 has numerous positive aspects which have determined the site's selection as a Preferred Site. The site is situated just out of the centre of Cononley's built up area, which allows easier access to the town's services, and hence improving connectivity and reducing the need for travel. The site has an existing access which would require some minor improvements. The site has been used previously as mill building, and therefore it is a brownfield site which is suitable for development and preferable over a greenfield site. This settlement is roughly equidistant from the North Pennines and South Pennines SPAs & SACs, and alone it is unlikely to have a significant influence on the designated areas, this site is located to the east of the settlement. There may be in-combination effects on the sensitive South Pennines SPA and SAC, taking into consideration further allocations in nearby Glusburn & Crosshills. The whole of the site area submitted to the SHLAA database can be utilised through redevelopment and conversion, there is also scope for some employment uses within the site (1,445sqm).

Net Developable Area: 2.02 hectares (part of available SHLAA site with 1,445sqm for B1 use deducted).

Number of Dwellings Generated: ninety three dwellings (2.02 hectares x 46 dwellings per hectare).

Development Principles:

- The site should be promoted as partly 'employment led' to ensure the delivery of the Council's socio-economic objectives set out in the Local Plan;
- Siting and design of development on the site to conserve the significance of heritage assets (site adjacent to conservation area) and their settings, including retention and conversion of Mill buildings in accordance with the advice in Historic England's Engines of Prosperity: new uses for old mills (2016);
- Ground work assessment may be required as part of the on-site works to investigate areas thought to be of archaeological significance;

- A Flood Risk Assessment is required, as a significant fluvial and/or surface water hazard has been identified within part of the site area. Proposals for development on this site should incorporate Sustainable Urban Drainage Systems (SUDS), unless this is not possible or feasible;
- The site is in a prominent location. Development proposals should be carefully and sensitively designed to minimise visual impact on the character and appearance of the area, and include measures to minimise impacts on air quality, noise and light pollution;
- As the site has very good accessibility to key services and public transport, proposals for development should maximise the opportunities for future occupiers to walk or cycle to most key services rather than using a private vehicle;
- Access to the site is to be gained from Cononley Lane;
- Any redevelopment of the site, including the site of buildings which have not been identified as being heritage assets should be informed by a study of the historic grain and pattern of development of the adjacent part of the Cononley CA;
- No new buildings should be constructed to the E of Buildings A and D or in any other in positions or of a height which obstructs identified key views of the heritage assets on the site;
- Development proposals for this site must accord with local plan policies H2, INF3 and INF6 (which set out requirements for contributions towards affordable housing, education provision and sport, open space and recreation facilities) and all other relevant local plan policies.

Settlement Name: Bolton Abbey

Site Number and Address: BA001; Land south of the A59, Hambleton.

Stage 1: Settlement Level Analysis (Sustainability Appraisal)

	Sust	ainab	ility A	Appra	isal O	bject	tives															
Site reference, name/address & area	1	2	3	4	5	6	7	8	9	10	11	12	13	14	15	16	17	18	19	20	Summary of Issues and Recommendations	Mitigation and Recommendations
Bolton Abbey																						
BA001; Land south of the A59, Hambleton; 16.34 ha.																					Stage 1: Site is not located in a settlement within the designated Spatial Strategy hierarchy of Craven.	N/A

Settlement Name:

Site Number and Address:

Stage 1: Settlement Level Analysis (Sustainability Appraisal)

	Susta	ainab	ility A	Appra	isal C	Object	tives															
Site reference,	1	2	3	4	5	6	7	8	9	10	11	12	13	14	15	16	17	18	19	20	Summary of Issues and	Mitigation and
name/address & area																					Recommendations	Recommendations

Result: Site does not move past a Level 1 acknowledgement, and the site is not suitable to undergo a Sustainability Analysis [Describe main constraint].

Examples:

The site has less than 0.1 hectares in Flood Risk Zone 1.

The site is judged to be located at an inappropriate distance from the built up area of the settlement in the Spatial Strategy.

The site has an overall site size less than 0.1 hectares, and/or cannot accommodate five or more dwellings.

The site has planning permission.

The site is in or near a settlement not designated in the Spatial Strategy.

Result: Site does not move past a Level 1 acknowledgement, and the site is not suitable to undergo a Sustainability Analysis [Describe main constraint].

Examples:

The site has less than 0.1 hectares in Flood Risk Zone 1.

Settlement Name: Bolton Abbey

Site Number and Address: BA002; Green Lane.

Stage 1: Settlement Level Analysis (Sustainability Appraisal)

	Sust	ainab	ility A	Appra	isal C	Object	tives															
Site reference,	1	2	3	4	5	6	7	8	9	10	11	12	13	14	15	16	17	18	19	20	Summary of Issues and	Mitigation and
name/address & area																					Recommendations	Recommendations
Bolton Abbey																						
				· 		1	1								I							· -
BA002; Green Lane, Bolton Abbey; 4.374 ha.																					Stage 1: Site is not located in a settlement within the designated Spatial Strategy hierarchy of Craven.	N/A

Settlement Name: Bolton Abbey

Site Number and Address: BA003; Land at Bolton Bridge.

Stage 1: Settlement Level Analysis (Sustainability Appraisal)

	Site reference, 1 2 3 4 5 6 7 ame/address & area											12	13	14	15	16	17	18	19	20	Summary of Issues and	Mitigation and
name/address & area																					Recommendations	Recommendations
Bolton Abbey																						
BA003; Land at Bolton Bridge, Bolton Abbey; 1.515 ha.																					Stage 1: Site is not located in a settlement within the designated Spatial Strategy hierarchy of Craven.	N/A

Settlement Name: Broughton

Site Number and Address: BN001; Broughton Hall Business Park.

Stage 1: Settlement Level Analysis (Sustainability Appraisal)

	Sust	ainab	ility A	Appra	isal C)bject	tives															
Site reference,	1	2	3	4	5	6	7	8	9	10	11	12	13	14	15	16	17	18	19	20	Summary of Issues and	Mitigation and
name/address & area																					Recommendations	Recommendations
Broughton																						
BN001; Broughton Hall Business Park; 12.638 ha.																					Stage 1: Site is not located in a settlement within the designated Spatial Strategy hierarchy of Craven.	N/A

Settlement Name: Broughton

Site Number and Address: BN002; Broughton Village.

Stage 1: Settlement Level Analysis (Sustainability Appraisal)

	Sust	ainab	ility A	ppra	isal C	bject	tives															
Site reference,	1	2	3	4	5	6	7	8	9	10	11	12	13	14	15	16	17	18	19	20	Summary of Issues and	Mitigation and
name/address & area																					Recommendations	Recommendations
Broughton																						
																					•	•
BN002; Broughton Village; 2.187 ha.																					Stage 1: Site is not located in a settlement within the designated Spatial Strategy hierarchy of Craven.	N/A

Settlement Name: Broughton

Site Number and Address: BN003; Skinner Ground Farm.

Stage 1: Settlement Level Analysis (Sustainability Appraisal)

	Sust	ainab	ility A	Appra	isal C	bject	tives															
Site reference,	1	2	3	4	5	6	7	8	9	10	11	12	13	14	15	16	17	18	19	20	Summary of Issues and	Mitigation and
name/address & area																					Recommendations	Recommendations
Broughton																						
BN003; Skinner Ground Farm; 17.927 ha.																					Stage 1: Site is not located in a settlement within the designated Spatial Strategy hierarchy of Craven.	N/A

Settlement Name: Carleton

Site Number and Address: CA005, Land at former rectory, Carleton in Craven.

Stage 1: Settlement Level Analysis (Sustainability Appraisal)

Site reference, name/address & area	1	2	3	4	5	6	7	8	9	10	11	12	13	14	15	16	17	18	19	20	Summary of Issues and Recommendations	Mitigation and Recommendations
Carleton																						
CA005: Land at former Rectory, Carelton-in-Craven 0.536ha																					Planning Permission approved (17/2012/12473) for the conversion Of Rectory To Two Dwellings, Construction Of Two New Dwellings & Construction Of New Driveway.	

Result: Site does not move past a Level 1 acknowledgement, and the site is not suitable to undergo a Sustainability Analysis as the site already has planning permission for the conversion of the rectory to 2 dwellings.

Settlement Name: Carleton

Site Number and Address: CA015; Carla Beck Farm, Carleton in Craven 0.979 ha.

Stage 1: Settlement Level Analysis (Sustainability Appraisal)

Site reference, name/address & area	1	2	3	4	5	6	7	8	9	10	11	12	13	14	15	16	17	18	19	20	Summary of Issues and Recommendations	Mitigation and Recommendations
Carleton																						
CA015: Carla Beck Farm Carleton in Craven 0.979 ha																					Planning Permission approved (17/2016/16571) for residential development on site. Outline application proposes 24 dwellings to be built. This site is not to be taken forward for housing allocation.	

Result: Site does not move past a Level 1 acknowledgement, and the site is not suitable to undergo a Sustainability Analysis as the site already has planning permission for residential development on site. Outline application proposes 24 dwellings to be built.

Settlement Name: Carleton

Site Number and Address: CA001, Grange Garth, Heslaker Lane, Carleton-in-Craven.

Stage 1: Settlement Level Analysis (Sustainability Appraisal)

Site reference, name/address & area	1	2	3	4	5	6	7	8	9	10	11	12	13	14	15	16	17	18	19	20	Summary of Issues and Recommendations	Mitigation and Recommendations
Carleton																						
CA001 Grange Garth, Heslaker Lane, Carleton-in- Craven 0.323ha	0	0	+	+	+	+	+		+	-	+	+	0	0	+	-	+	0	+	-	Level 2: Do not include in pool of sites. Site does not include a sufficient frontage to enable an access to NYCC standard to be formed. (Highways Comments)	

Result: Site does not perform to an adequate standard in the Sustainability Analysis, and the site is not deemed sustainable in order to enter the **Pool of**Sites as the site does not include sufficient frontage to enable an access to NYCC standards.

Settlement Name: Carleton

Site Number and Address: CA003, Land west of Westwood, Carleton-in-Craven

Stage 1: Settlement Level Analysis (Sustainability Appraisal)

Site reference, name/address & area	1	2	3	4	5	6	7	8	9	10	11	12	13	14	15	16	17	18	19	20	Summary of Issues and Recommendations	Mitigation and Recommendations
Carleton																						
CA003 Land west of Westwood, Carleton- in-Craven 0.226ha.	0	0	+	+	+	+	+		+	0	-	-	0	1	+	1	+	0	+	-	Level 2: Do not include in pool of sites. The site does not include a sufficient frontage to enable an access of acceptable standards to be formed on to the public highway (Highways Comments). It could not be developed without removal of a large number of trees protected by a TPO and provides a strong contribution to the character and appearance of the area.	

Result: Site does not perform to an adequate standard in the Sustainability Analysis, and the site is not deemed sustainable in order to enter the **Pool of Sites** as the site does not include a sufficient frontage to enable an access of acceptable standards to be formed on to the public highway. It also could not be developed without the removal of a large number of trees protected by a TPO and that provide a strong contribution to the character and appearance of the area.

Settlement Name: Carleton

Site Number and Address: CA004, Land west of Park Lane, Carleton-in-Craven

Stage 1: Settlement Level Analysis (Sustainability Appraisal)

Site reference, name/address & area	1	2	3	4	5	6	7	8	9	10	11	12	13	14	15	16	17	18	19	20	Summary of Issues and Recommendations	Mitigation and Recommendations
Carleton																						
CA004 Land west of Park Lane, Carelton-in- Craven 0.381ha.	0	0	+	+	+	+	+		+	0	+	+	0	0	+	-	+	0	+	-	Level 2: Do not include in pool of sites. The site does not include a sufficient frontage to enable an access of acceptable standards to be formed on to the public highway (Highways Comments).	

Result: Site does not perform to an adequate standard in the Sustainability Analysis, and the site is not deemed sustainable in order to enter the **Pool of**Sites as the site does not include a sufficient frontage to enable an access of acceptable standards to be formed on to the public highway.

Settlement Name: Carleton

Site Number and Address: CA008, Field between St. Mary's Green and St. Mary's Church, Carleton-in-Craven

Stage 1: Settlement Level Analysis (Sustainability Appraisal)

Site reference, name/address & area	1	2	3	4	5	6	7	8	9	10	11	12	13	14	15	16	17	18	19	20	Summary of Issues and Recommendations	Mitigation and Recommendations
Carleton																						
CA008 Field between St Mary's Green and St Mary's church, Carelton-in-Craven 3.364ha.	0	0	+	+	+	+	+		+	0	-		0	-	+	-	+	0	+	-	Level 2: Do not include in pool of sites; the site has no direct connection/frontage to a highway maintainable at the public expense (Highways Comments). The site also plays a strong contribution to the Conservation Area and is located in close proximity to the Listed Building Church of St Mary.	

Result: Site does not perform to an adequate standard in the Sustainability Analysis, and the site is not deemed sustainable in order to enter the **Pool of Sites** as the site has no direct connection/frontage to a highway maintainable at the public expense. The site also plays a strong contribution to the Conservation Area and is located in close proximity to the Listed Building Church of St Mary.

Settlement Name: Carleton

Site Number and Address: CA009; Land to the west of The Wend, Carleton-in-Craven.

Stage 1: Settlement Level Analysis (Sustainability Appraisal)

Site reference, name/address & area	1	2	3	4	5	6	7	8	9	10	11	12	13	14	15	16	17	18	19	20	Summary of Issues and Recommendations	Mitigation and Recommendations
Carleton																						
CA009 Land to the west of The Wend, Carleton- in-Craven 0.809ha.	0	0	+	+	+	+	+		+	0	-	-	0	0	+	-	+	0	+	-	Level 2: Do not include in pool of sites. The site has no direct connection /frontage to a highway maintainable at the public expense (Highways Comments).	

Result: Site does not perform to an adequate standard in the Sustainability Analysis, and the site is not deemed sustainable in order to enter the **Pool of**Sites as the site has no direct connection/frontage to a highway maintainable at the public expense.

Settlement Name: Carleton

Site Number and Address: CA012, Grundy Farm, east of Park Lane Terrace, Carleton-in-Craven

Stage 1: Settlement Level Analysis (Sustainability Appraisal)

Site reference, name/address & area	1	2	3	4	5	6	7	8	9	10	11	12	13	14	15	16	17	18	19	20	Summary of Issues and Recommendations	Mitigation and Recommendations
Carleton																						
CA012 Grundy Farm, east of Park Lane Terrace, Carleton- in-Craven 1.106 ha.	0	0	+	+	+	+	+		+	0	+		0	-	+	0	+	0	+	-	Level 2: Do not include in pool of sites. The site does not include a sufficient frontage to enable an access of acceptable standards to be formed on to the public highway (Highways Comments). Planning Permission approved (17/2009/9980) for the northern portion of the site for the conversion of the barn to 2 No. residential units and construction of 3 No. new dwellings along with associated parking.	

Result: Site does not perform to an adequate standard in the Sustainability Analysis, and the site is not deemed sustainable in order to enter the **Pool of Sites** as the site does not include a sufficient frontage to enable an access of acceptable standards to be formed on to the public highway. Planning permission has also been approved for the northern portion of the site for the conversion of the barn to 2 no. residential units and construction and construction 3 no. new dwellings along with associated parking.

Settlement Name: Carleton

Site Number and Address: CA013, Land south of West Road, Carleton-in-Craven

Stage 1: Settlement Level Analysis (Sustainability Appraisal)

Site reference, name/address & area	1	2	3	4	5	6	7	8	9	10	11	12	13	14	15	16	17	18	19	20	Summary of Issues and Recommendations	Mitigation and Recommendations
Carleton																						
CA013 Land south of West Road, Carleton-in- Craven 0.574ha.	0	0	+	+	+	+	+		+	0	-	-	0	-	+	-	+	0	+	-	Level 2: Do not include in pool of sites. Site does not include a sufficient frontage to enable an access to NYCC standard to be formed (Highways Comments).	

Result: Site does not perform to an adequate standard in the Sustainability Analysis, and the site is not deemed sustainable in order to enter the **Pool of**Sites as the site does not include a sufficient frontage to enable an access of acceptable standards to be formed on to the public highway.

Settlement Name: Carleton

Site Number and Address: CA006, Land East of Heslaker Lane, Carleton-in-Craven

Stage 1: Settlement Level Analysis (Sustainability Appraisal)

Site reference, name/address & area	1	2	3	4	5	6	7	8	9	10	11	12	13	14	15	16	17	18	19	20	Summary of Issues and Recommendations	Mitigation and Recommendations
Carleton																						
CA006 Land East of Heslaker Lane, Carelton-in-Craven 5.99ha	0	0	+	+	+	+	+	+	0	0	-	-	0	-	+		+	0	+	-	Level 3: Include of pool of sites. Development will need to be determined by a traffic assessment, an access to NYCC standards could be gained from Heslaker Lane/Beckside. Development should be concentrated in the field between Aire View Terrace and Leys Close (0.5ha) to protect the setting of the conservation area, Church and the archaeology of the village. A strip of flood zone 2 and 3a runs through the middle of the site, with the northern boundary being located within flood zone 2, 3a and 3b. Development should be placed away from these pieces of land.	3, 5a, 5b, 6, 7, 9

Result: Site performs satisfactorily in the Sustainability Analysis. The site is deemed sustainable in order to enter the **Pool of Sites** (with mitigation measures and recommendations). The site is a candidate for the **Preferred Sites** list for Carleton, subject to Stage 2 analysis below, and also a possible comparison of the site's merits with other sustainable sites in Carleton if a surplus of sites exists.

Stage 2: District Level Analysis

(I) Viability of Affordable Housing Provision

Α.	The site is likely to deliver 11 or more dwellings (irrespective of being in a designated rural area or not). Affordable housing on site is	Yes
	obtained.	
В.	The site is in a designated rural area, and is likely to deliver 6 or more dwellings. A financial contribution towards affordable housing is obtained.	
C.	The site is unlikely to deliver affordable housing (either less than 11 dwellings is likely and the site is not in a designated rural area, or less than six dwellings is likely in a designated rural area).	

(II) Site Proximity to Designated Landscape Features

Site is likely to have potential to harm the special qualities of the designated landscapes of the YDNP or the AONB, and any harm cannot be mitigated against.	No
The location of the site in the context of the settlement (i.e. north-west, central, south-east, etc.; this gives an indication of relative proximity to YDNP or AONB, whichever is the nearest).	North-east

(III) Site Proximity to Designated Natural Environment Features

А	A. Site is likely to have potential to harm the special qualities of the designated landscapes of the SPA, SAC or Ramsar, and any harm cannot be mitigated against.	No
В	3. The location of the site in the context of the settlement (i.e. north-west, central, south-east, etc.; this gives an indication of relative proximity to a SPA, SAC or Ramsar, whichever is the nearest).	North-east

(IV) Site Position in relation to Health & Safety Executive (HSE) Zone

A. The site lies in the outer Health & Safety Executive zone, or not in an HSE zone.

B. The site lies in the Health & Safety Executive middle zone.

C. The site lies in the Health & Safety Executive inner zone.

Result: The site passes all four of the District Level Analyses. However due to planning permissions granted since 2012, there are no housing requirements in the area and therefore further assessment of the site is not required as no sites will be allocated

Settlement Name: Carleton

Site Number and Address: CA014; North of Dale Crescent, west of Beckside Farm, Carleton-in-Craven.

Stage 1: Settlement Level Analysis (Sustainability Appraisal)

Site reference, name/address & area	1	2	3	4	5	6	7	8	9	10	11	12	13	14	15	16	17	18	19	20	Summary of Issues and Recommendations	Mitigation and Recommendations
Carleton																						
CA014: North of Dale Crescent, west of Beckside Farm, Carleton-in- Craven 0.918ha.	0	0	+	+	+	+	+	0	+	0	-	-	0	-	+	-	+	0	+	-	Level 3: Include in pool of sites. Site can be accessed from Park Lane, narrow adjacent to the site frontage, the width of the carriageway would need to be increased.	3, 5a ,5b, 7,9

Result: Site performs satisfactorily in the Sustainability Analysis. The site is deemed sustainable in order to enter the **Pool of Sites** (with mitigation measures and recommendations). The site is a candidate for the **Preferred Sites** list for Carleton, subject to Stage 2 analysis below, and also a possible comparison of the site's merits with other sustainable sites in Carleton if a surplus of sites exists.

Stage 2: District Level Analysis

(I) Viability of Affordable Housing Provision

Α.	The site is likely to deliver 11 or more dwellings (irrespective of being in a designated rural area or not). Affordable housing on site is	Yes
	obtained.	
В.	The site is in a designated rural area, and is likely to deliver 6 or more dwellings. A financial contribution towards affordable housing is obtained.	
C.	The site is unlikely to deliver affordable housing (either less than 11 dwellings is likely and the site is not in a designated rural area, or less than six dwellings is likely in a designated rural area).	

(II) Site Proximity to Designated Landscape Features

A. Site is likely to have potential to harm the special qualities of the designated landscapes of the YDNP or the AONB, and any hard cannot be mitigated against.	n No
B. The location of the site in the context of the settlement (i.e. north-west, central, south-east, etc.; this gives an indication of relative proximity to YDNP or AONB, whichever is the nearest).	North-west

(III) Site Proximity to Designated Natural Environment Features

A.	Site is likely to have potential to harm the special qualities of the designated landscapes of the SPA, SAC or Ramsar, and any harm cannot be mitigated against.	No
В.	The location of the site in the context of the settlement (i.e. north-west, central, south-east, etc.; this gives an indication of relative	North-west
	proximity to a SPA, SAC or Ramsar, whichever is the nearest).	

(IV) Site Position in relation to Health & Safety Executive (HSE) Zone

A. The site lies in the outer Health & Safety Executive zone, or not in an HSE zone.

B. The site lies in the Health & Safety Executive middle zone.

C. The site lies in the Health & Safety Executive inner zone.

Result: The site passes all four of the District Level Analyses. However due to planning permissions granted since 2012, there are no housing requirements in the area and therefore further assessment of the site is not required as no sites will be allocated

Settlement Name: Carleton

Site Number and Address: CA016, Land to the East of The Old Byre, Carla Beck Lane, Carleton-in-Craven

Stage 1: Settlement Level Analysis (Sustainability Appraisal)

Site reference, name/address & area	1	2	3	4	5	6	7	8	9	10	11	12	13	14	15	16	17	18	19	20	Summary of Issues and Recommendations	Mitigation and Recommendations
Carleton																						
CA016 Land to the East of The Old Byre, Carla Beck Lane, Carelton-in- Craven 0.673ha.	0	0	+	+	+	+	+	0	+	-	-	0	+	+	+	-	+	0	0	-	Level 3: Include in pool of sites. Part of the site has planning permission for residential development (17/2015/16195). The 0.3176 ha remaining is included in the pool of potential sites Access is acceptable but access will need careful siting to achieve maximum visibility in both directions.	3, 5a, 5b, 7, 9

Result: Site performs satisfactorily in the Sustainability Analysis. The site is deemed sustainable in order to enter the **Pool of Sites** (with mitigation measures and recommendations). The site is a candidate for the **Preferred Sites** list for Carleton, subject to Stage 2 analysis below, and also a possible comparison of the site's merits with other sustainable sites in Carleton if a surplus of sites exists.

Stage 2: District Level Analysis

(I) Viability of Affordable Housing Provision

A	A. The site is likely to deliver 11 or more dwellings (irrespective of being in a designated rural area or not). Affordable housing on site is	Yes
	obtained.	
E	3. The site is in a designated rural area, and is likely to deliver 6 or more dwellings. A financial contribution towards affordable housing is obtained.	
(The site is unlikely to deliver affordable housing (either less than 11 dwellings is likely and the site is not in a designated rural area, or less than six dwellings is likely in a designated rural area).	

(II) Site Proximity to Designated Landscape Features

A.	Site is likely to have potential to harm the special qualities of the designated landscapes of the YDNP or the AONB, and any harm	No	l
	cannot be mitigated against.		l
В.	The location of the site in the context of the settlement (i.e. north-west, central, south-east, etc.; this gives an indication of relative	South-east	l
	proximity to YDNP or AONB, whichever is the nearest).		ı

(III) Site Proximity to Designated Natural Environment Features

B. The location of the site in the context of the settlement (i.e. north-west, central, south-east, etc.; this gives an indication of relative proximity to a SPA, SAC or Ramsar, whichever is the nearest).	South-east

(IV) Site Position in relation to Health & Safety Executive (HSE) Zone

A. The site lies in the outer Health & Safety Executive zone, or not in an HSE zone.

B. The site lies in the Health & Safety Executive middle zone.

C. The site lies in the Health & Safety Executive inner zone.

Result: The site all four of the District Level Analyses. However due to planning permissions granted since 2012, there are no housing requirements in the area and therefore further assessment of the site is not required as no sites will be allocated

Settlement Name: Clapham

Site Number and Address: CL003; Clapham Station, land adjacent to Flying Horse Shoe.

Stage 1: Settlement Level Analysis (Sustainability Appraisal)

	Sust	ainab	oility /	Appra	isal C	bject	ives															
Site reference,	1	2	3	4	5	6	7	8	9	10	11	12	13	14	15	16	17	18	19	20	Summary of Issues and	Mitigation and
name/address & area																					Recommendations	Recommendations
CL003; Clapham Station, land adjacent to Flying Horse Shoe; 1.032 ha.																					Stage 1: Site is located outside of the settlement of Clapham and therefore it is not deemed to be in a sustainable location.	N/A

Result: Site does not move past a Level 1 acknowledgement, and the site is not suitable to undergo a Sustainability Analysis as the site is judged to be located at an inappropriate distance from the built up area of the settlement in the Spatial Strategy.

Settlement Name: Clapham

Site Number and Address: CL004; Keasden Water Treatment Works.

Stage 1: Settlement Level Analysis (Sustainability Appraisal)

	Sust	ainab	oility /	Appra	isal C	Object	ives															
Site reference,	1	2	3	4	5	6	7	8	9	10	11	12	13	14	15	16	17	18	19	20	Summary of Issues and	Mitigation and
name/address & area																					Recommendations	Recommendations
CL004; Keasden Water Treatment Works; 0.376 ha.																					Stage 1: Site is located outside of the settlement of Clapham and therefore it is not deemed to be in a sustainable location.	N/A

Result: Site does not move past a Level 1 acknowledgement, and the site is not suitable to undergo a Sustainability Analysis as the site is judged to be located at an inappropriate distance from the built up area of the settlement in the Spatial Strategy.

Settlement Name: Clapham

Site Number and Address: CL005; Land to east of Keasden Road.

Stage 1: Settlement Level Analysis (Sustainability Appraisal)

	Sust	ainab	oility A	Appra	isal C	Object	ives															
Site reference,	1	2	3	4	5	6	7	8	9	10	11	12	13	14	15	16	17	18	19	20	Summary of Issues and	Mitigation and
name/address & area																					Recommendations	Recommendations
CL005; Land to east of Keasden Road; 0.035 ha.																					Stage 1: Site is below 0.1 hectares in size and is not capable of accommodating at least 5 dwellings.	N/A

Result: Site does not move past a Level 1 acknowledgement, and the site is not suitable to undergo a Sustainability Analysis as the site has an overall site size less than 0.1 hectares, and/or cannot accommodate five or more dwellings.

Settlement Name: Coniston Cold

Site Number and Address: CC001; Land to the north of the A65.

Stage 1: Settlement Level Analysis (Sustainability Appraisal)

	Sust	ainab	ility A	Appra	isal C) bject	ives															
Site reference,	1	2	3	4	5	6	7	8	9	10	11	12	13	14	15	16	17	18	19	20	Summary of Issues and	Mitigation and
name/address & area																					Recommendations	Recommendations
Coniston																						
Cold																						
CC001; Land to the north of the A65; 1.381 ha.																					Stage 1: Site is not located in a settlement within the designated Spatial Strategy hierarchy of Craven.	N/A

Result: Site does not move past a Level 1 acknowledgement, and the site is not suitable to undergo a Sustainability Analysis as the site is in a settlement not designated in the Spatial Strategy.

Settlement Name:

Site Number and Address:

Stage 1: Settlement Level Analysis (Sustainability Appraisal)

	Susta	ainab	ility A	Appra	isal C	Object	tives															
Site reference,	1	2	3	4	5	6	7	8	9	10	11	12	13	14	15	16	17	18	19	20	Summary of Issues and	Mitigation and
name/address & area																					Recommendations	Recommendations

Result: Site does not move past a Level 1 acknowledgement, and the site is not suitable to undergo a Sustainability Analysis [Describe main constraint].

Examples:

The site has less than 0.1 hectares in Flood Risk Zone 1.

The site is judged to be located at an inappropriate distance from the built up area of the settlement in the Spatial Strategy.

The site has an overall site size less than 0.1 hectares, and/or cannot accommodate five or more dwellings.

The site has planning permission.

The site is in or near a settlement not designated in the Spatial Strategy.

Result: Site does not move past a Level 1 acknowledgement, and the site is not suitable to undergo a Sustainability Analysis [Describe main constraint].

Examples:

The site has less than 0.1 hectares in Flood Risk Zone 1.

Settlement Name: Coniston Cold

Site Number and Address: CC002; Land at Bell Busk.

Stage 1: Settlement Level Analysis (Sustainability Appraisal)

	Sust	ainab	ility /	Appra	isal C	bject	tives															
Site reference,	1	2	3	4	5	6	7	8	9	10	11	12	13	14	15	16	17	18	19	20	Summary of Issues and	Mitigation and
name/address & area																					Recommendations	Recommendations
Coniston																						
Cold																						
CC002; Land at Bell Busk; 0.286 ha.																					Stage 1: Site is not located in a settlement within the designated Spatial Strategy hierarchy of Craven.	N/A

Result: Site does not move past a Level 1 acknowledgement, and the site is not suitable to undergo a Sustainability Analysis as the site is in a settlement not designated in the Spatial Strategy.

Settlement Name: Cowling

Site Number and Address: CW010, Land off Old Lane, south of Acre Meadow, Cowling.

Stage 1: Settlement Level Analysis (Sustainability Appraisal)

Site reference, name/address & area	1	2	3	4	5	6	7	8	9	10	11	12	13	14	15	16	17	18	19	20	Summary of Issues and Recommendations	Mitigation and Recommendations
Cowling																						
CW010: Land off Old Lane, south of Acre Meadow, Cowling 0.518ha.																					Construction of three houses and extension to form turning head (resubmission of application 22/2014/15193) (22/2015/16431). Permitted February 2016.	

Result: Site does not move past a Level 1 acknowledgement, and the site is not suitable to undergo a Sustainability Analysis as the site already has planning permission for the construction of three houses.

Settlement Name: Cowling

Site Number and Address: CW016, Land to the rear of Manor Holme Farm, Cowling.

Stage 1: Settlement Level Analysis (Sustainability Appraisal)

Site reference, name/address & area	1	2	3	4	5	6	7	8	9	10	11	12	13	14	15	16	17	18	19	20	Summary of Issues and Recommendations	Mitigation and Recommendations
Cowling																						
CW016: Land to the rear of Manor Holme Farm, Cowling 0.742h.																					Level 1: Do not include in the pool of sites for housing; the site is not located within, adjoining or adjacent to a principal town, key service centre, local service centre or service village identified in the local plan settlement hierarchy.	

Result: Site does not move past a Level 1 acknowledgement, and the site is not suitable to undergo a Sustainability Analysis as the site is not located within, adjoining or adjacent to a principal town, key service centre, local service centre or service village identified in the local plan settlement hierarchy.

Settlement Name: Cowling

Site Number and Address: CW019, Land to the west of Carr Head Hall, Cowling.

Stage 1: Settlement Level Analysis (Sustainability Appraisal)

Site reference, name/address & area	1	2	3	4	5	6	7	8	9	10	11	12	13	14	15	16	17	18	19	20	Summary of Issues and Recommendations	Mitigation and Recommendations
Cowling																						
CW019: Land to the west of Carr Head Hall, Cowling 0.245ha.																					Level 1: Do not include in the pool of sites for housing; the site is not located within, adjoining or adjacent to a principal town, key service centre, local service centre or service village identified in the local plan settlement hierarchy.	

Result: Site does not move past a Level 1 acknowledgement, and the site is not suitable to undergo a Sustainability Analysis as the site is not located within, adjoining or adjacent to a principal town, key service centre, local service centre or service village identified in the local plan settlement hierarchy.

Settlement Name: Cowling

Site Number and Address: CW020; Fields north of Crag Side Farm, east of Dick Lane, Cowling.

Stage 1: Settlement Level Analysis (Sustainability Appraisal)

Site reference, name/address & area	1	2	3	4	5	6	7	8	9	10	11	12	13	14	15	16	17	18	19	20	Summary of Issues and Recommendations	Mitigation and Recommendations
Cowling																						
cw020: Fields north of Crag Side Farm, east of Dick Lane, Cowling 3.975ha.																					Level 1: Do not include in the pool of sites for housing; the site is not located within, adjoining or adjacent to a principal town, key service centre, local service centre or service village identified in the local plan settlement hierarchy.	

Result: Site does not move past a Level 1 acknowledgement, and the site is not suitable to undergo a Sustainability Analysis as the site is not located within, adjoining or adjacent to a principal town, key service centre, local service centre or service village identified in the local plan settlement hierarchy.

Settlement Name: Cowling

Site Number and Address: CW023; Land adjacent to 9 The Old Sawmill, Cowling.

Stage 1: Settlement Level Analysis (Sustainability Appraisal)

Site reference, name/address & area	1	2	3	4	5	6	7	8	9	10	11	12	13	14	15	16	17	18	19	20	Summary of Issues and Recommendations	Mitigation and Recommendations
Cowling																						
CW023: Land adjacent to 9 The Old Sawmill, Cowling 0.052ha																					Level 1: Do not include in the pool of sites for housing; the site is less than 0.1 hectares in size and is incapable of accommodating at least 5 dwellings.	

Result: Site does not move past a Level 1 acknowledgement, and the site is not suitable to undergo a Sustainability Analysis as the site is less than 0.1 hectares in size and is incapable of accommodating at least 5 dwellings.

Settlement Name: Cowling

Site Number and Address: CW024; Land at Manor Park, Cowling.

Stage 1: Settlement Level Analysis (Sustainability Appraisal)

Site reference, name/address & area	1	2	3	4	5	6	7	8	9	10	11	12	13	14	15	16	17	18	19	20	Summary of Issues and Recommendations	Mitigation and Recommendations
Cowling																						
CW024: Land at Manor Park, Cowling 0.042ha																					Level 1: Do not include in the pool of sites for housing; the site is less than 0.1 hectares in size and is incapable of accommodating at least 5 dwellings.	

Result: Site does not move past a Level 1 acknowledgement, and the site is not suitable to undergo a Sustainability Analysis as the site is less than 0.1 hectares in size and is incapable of accommodating at least 5 dwellings.

Settlement Name: Cowling

Site Number and Address: CW025; Langdale Nursing Home, 233 Keighley Road, Cowling.

Stage 1: Settlement Level Analysis (Sustainability Appraisal)

Site reference, name/address & area	1	2	3	4	5	6	7	8	9	10	11	12	13	14	15	16	17	18	19	20	Summary of Issues and Recommendations	Mitigation and Recommendations
Cowling																						
CW025: Langdale Nursing Home, 233 Keighley Road, Cowling 0.139																					Planning permission granted for demolition of all existing buildings and construction of 4 houses and garage (22/2015/16444). Permitted February 2016.	

Result: Site does not move past a Level 1 acknowledgement, and the site is not suitable to undergo a Sustainability Analysis as the site already has planning permission for the construction of four houses and garage.

Settlement Name: Cowling

Site Number and Address: CW026; Former Village Hall, Park Road, Cowling.

Stage 1: Settlement Level Analysis (Sustainability Appraisal)

Site reference, name/address & area	1	2	3	4	5	6	7	8	9	10	11	12	13	14	15	16	17	18	19	20	Summary of Issues and Recommendations	Mitigation and Recommendations
Cowling																						
CW026: Former Village Hall, Park Road, Cowling 0.02ha																					Level 1: Do not include in pool of sites; the site is less than 0.1 hectares in size and is incapable of accommodating at least 5 dwellings.	

Result: Site does not move past a Level 1 acknowledgement, and the site is not suitable to undergo a Sustainability Analysis as the site is less than 0.1 hectares in size and is incapable of accommodating at least 5 dwellings.

Settlement Name: Cowling

Site Number and Address: CW007, Land to the south east of Hartley Place, Cowling.

Stage 1: Settlement Level Analysis (Sustainability Appraisal)

Site reference, name/address & area	1	2	3	4	5	6	7	8	9	10	11	12	13	14	15	16	17	18	19	20	Summary of Issues and Recommendations Mitigation and Recommendations
Cowling																					
CW007 Land to the south east of Hartley Place, Cowling 0.91ha	0	0	+	+	+	+	+		++	++	-	-	0	-	+	-	+	0	+	+	Level 2: Do not include in the pool of housing sites due to the site not including a sufficient frontage to enable an access of acceptable standards to be formed onto the public highway (Highways Comments). The whole of the site provides a strong contribution towards the character and appearance of the area. The site sits wholly within Flood Zone 1.

Result: Site does not perform to an adequate standard in the Sustainability Analysis, and the site is not deemed sustainable in order to enter the **Pool of**Sites as the site does not include a sufficient frontage to enable an access of acceptable standards to be formed onto the public highway.

Settlement Name: Cowling

Site Number and Address: CW017, Land to the south of Carr Mill, Cowling

Stage 1: Settlement Level Analysis (Sustainability Appraisal)

Site reference, name/address & area	1	2	3	4	5	6	7	8	9	10	11	12	13	14	15	16	17	18	19	20	Summary of Issues and Recommendations	Mitigation and Recommendations
Cowling																						
CW017 Land to the south of Carr Mill, Cowling 1.195ha	0	0	+	+	0	+	0		++	++	-	-	0	0	+	-	+	0	+	-	Level 2: Do not include in the pool of housing sites due to the site having no direct connection/frontage to a highway maintainable at the public expense (Highways Comments). The site sits wholly within Flood Zone 1.	

Result: Site does not perform to an adequate standard in the Sustainability Analysis, and the site is not deemed sustainable in order to enter the **Pool of**Sites as the site does not have a direct connection/frontage to a highway maintainable at the public expense.

Settlement Name: Cowling

Site Number and Address: CW018, Land to the west of Black Bull Hotel, Cowling

Stage 1: Settlement Level Analysis (Sustainability Appraisal)

Site reference, name/address & area	1	2	3	4	5	6	7	8	9	10	11	12	13	14	15	16	17	18	19	20	Summary of Issues and Recommendations	Mitigation and Recommendations
Cowling																						
CW018 Land to the west of Black Bull Hotel, Cowling 0.585ha	0	0	+	+	0	+	0	1	++	++	-	-	0	0	+	-	+	0	+	-	Level 2: Do not include in the pool of housing sites due to the site not having a sufficient frontage to enable an access of acceptable standards to be formed onto the public highway (Highways Comments). Planning permission (22/2016/17201) has been approved to the western portion of the site for construction of a split level dwelling with associated off street parking (re-submission of refused application 22/2016/16753). The site sits wholly within Flood Zone 1.	

Result: Site does not perform to an adequate standard in the Sustainability Analysis, and the site is not deemed sustainable in order to enter the **Pool of Sites** as the site does not have a sufficient frontage to enable an access of acceptable standards to be formed onto the public highway. Planning permission has also been approved to the western portion of the site for construction of a split level dwelling with associated off street parking.

Settlement Name: Cowling

Site Number and Address: CW027; Land East of Dick Lane, adjoining Braemar, Cowling.

Stage 1: Settlement Level Analysis (Sustainability Appraisal)

Site reference, name/address & area	1	2	3	4	5	6	7	8	9	10	11	12	13	14	15	16	17	18	19	20	Summary of Issues and Recommendations Mitigation and Recommendations
Cowling																					Level 2: Unacceptable as there is no visibility
cw027: Land East of Dick Lane, adjoining Braemar, Cowling 0.449	0	0	+	0	0	+	0		++	++	-	1	0	-	+	1	+	0	+	+	northerly. Level 2: Unacceptable as there is no visibility northerly. This site has no or no negligible contribution towards the character and appearance of the area. The site sits wholly within Flood Zone 1.

Result: Site does not perform to an adequate standard in the Sustainability Analysis, and the site is not deemed sustainable in order to enter the **Pool of**Sites as the site has unacceptable visibility to the north.

Settlement Name: Cowling

Site Number and Address: CW001; Off Wainmans Close, rear of Bannister Walk, Cowling.

Stage 1: Settlement Level Analysis (Sustainability Appraisal)

Site reference, name/address & area	1	2	3	4	5	6	7	8	9	10	11	12	13	14	15	16	17	18	19	20	Summary of Issues and Recommendations	Mitigation and Recommendations
Cowling																						
CW001: Off Wainmans Close, rear of Bannister Walk, Cowling 3.155ha	0	0	+	+	+	+	0	+	++	++	-	-	0	-	+	-	+	0	+	+	Level 3: Access is acceptable off existing lane to the south (Bannister Walk), it is also available to the north east. It could be promoted that 5 or less dwellings are built to the north east as these would not need an adopted highway. Most of the site is located within an area that plays a strong contribution towards the character and appearance of the area. To the north east the site plays no contribution. The site also has dynamic views running through it. The site sits wholly within Flood Zone 1.	5a, 5b, 6, 7, 9

Result: Site performs satisfactorily in the Sustainability Analysis. The site is deemed sustainable in order to enter the **Pool of Sites** (with mitigation measures and recommendations). The site is a candidate for the Preferred Sites list for Cowling, subject to Stage 2 analysis below, and also a possible comparison of the site's merits with other sustainable sites in Cowling if a surplus of sites exists.

Stage 2: District Level Analysis

(I) Viability of Affordable Housing Provision

A.	The site is likely to deliver 11 or more dwellings (irrespective of being in a designated rural area or not). Affordable housing on site is obtained.	Yes	
В.	The site is in a designated rural area, and is likely to deliver 6 or more dwellings. A financial contribution towards affordable housing is obtained.		
C.	The site is unlikely to deliver affordable housing (either less than 11 dwellings is likely and the site is not in a designated rural area, or less than six dwellings is likely in a designated rural area).		

(II) Site Proximity to Designated Landscape Features

A.	Site is likely to have potential to harm the special qualities of the designated landscapes of the YDNP or the AONB, and any harm	No
	cannot be mitigated against.	
В.	The location of the site in the context of the settlement (i.e. north-west, central, south-east, etc.; this gives an indication of relative	North-East
	proximity to YDNP or AONB, whichever is the nearest).	

(III) Site Proximity to Designated Natural Environment Features

A.	Site is likely to have potential to harm the special qualities of the designated landscapes of the SPA, SAC or Ramsar, and any harm	Potentially
	cannot be mitigated against.	given
		proximity to
		the South
		Pennines
		SPA & SAC
B.	The location of the site in the context of the settlement (i.e. north-west, central, south-east, etc.; this gives an indication of relative	North-East
	proximity to a SPA, SAC or Ramsar, whichever is the nearest).	

(IV) Site Position in relation to Health & Safety Executive (HSE) Zone

A. The site lies in the outer Health & Safety Executive zone, or not in an HSE zone.	Yes
B. The site lies in the Health & Safety Executive middle zone.	
C. The site lies in the Health & Safety Executive inner zone.	

Result: The site passes three of the four District Level Analyses however there is uncertainty as to whether there would be a significant effect on the South Pennines SPA & SAC. However, due to planning permissions granted since 2012, there are no housing requirements in the area and therefore further assessment of the site is not required as no sites will be allocated for housing in Cowling.

Settlement Name: Cowling

Site Number and Address: CW003; East of Dick Lane, Cowling 0.354ha

Stage 1: Settlement Level Analysis (Sustainability Appraisal)

Site reference, name/address & area	1	2	3	4	5	6	7	8	9	10	11	12	13	14	15	16	17	18	19	20	Summary of Issues and Recommendations	Mitigation and Recommendations
Cowling																						
CW003: East of Dick Lane, Cowling 0.354ha	0	0	0	0	0	0	0	0	++	++	-	0	0	-	+	-	+	0	+	+	Level 3: Include in pool of sites. Application permitted for three bungalows with garages on northern part of the site permitted July (201522/2015/15767). This will leave 0.1574ha left for development. Minor works may be required to extend existing footway/street lighting to serve the site. An access to NYCC standards could be formed onto Pick Lane. This site plays no or has no negligible contribution to the character and appearance of the area. The site sits wholly within Flood Zone 1.	6, 7, 9

Result: Site performs satisfactorily in the Sustainability Analysis. The site is deemed sustainable in order to enter the **Pool of Sites** (with mitigation measures and recommendations). The site is a candidate for the Preferred Sites list for Cowling, subject to Stage 2 analysis below, and also a possible comparison of the site's merits with other sustainable sites in Cowling if a surplus of sites exists.

Stage 2: District Level Analysis

(I) Viability of Affordable Housing Provision

A. The site is likely to deliver 11 or more dwellings (irrespective of being in a designated rural area or not). Affordable housing on site is	Yes
obtained.	
B. The site is in a designated rural area, and is likely to deliver 6 or more dwellings. A financial contribution towards affordable housing is obtained.	
C. The site is unlikely to deliver affordable housing (either less than 11 dwellings is likely and the site is not in a designated rural area, or less than six dwellings is likely in a designated rural area).	

(II) Site Proximity to Designated Landscape Features

A.	Site is likely to have potential to harm the special qualities of the designated landscapes of the YDNP or the AONB, and any harm	No
	cannot be mitigated against.	
В.	The location of the site in the context of the settlement (i.e. north-west, central, south-east, etc.; this gives an indication of relative	North-East
	proximity to YDNP or AONB, whichever is the nearest).	

(III) Site Proximity to Designated Natural Environment Features

Site is likely to have potential to harm the special qualities of the designated landscapes of the SPA, SAC or Ramsar, and any harm cannot be mitigated against.	Yes
The location of the site in the context of the settlement (i.e. north-west, central, south-east, etc.; this gives an indication of relative proximity to a SPA, SAC or Ramsar, whichever is the nearest).	North-East

(IV) Site Position in relation to Health & Safety Executive (HSE) Zone

A. The site lies in the outer Health & Safety Executive zone, or not in an HSE zone.

B. The site lies in the Health & Safety Executive middle zone.

C. The site lies in the Health & Safety Executive inner zone.

Result: The site passes three of the four District Level Analyses. However, due to planning permissions granted since 2012, there are no housing requirements in the area and therefore further assessment of the site is not required as no sites will be allocated for housing in Cowling.

Settlement Name: Cowling

Site Number and Address: CW004; South of Colne Road, east of Wellbeck House, Cowling.

Stage 1: Settlement Level Analysis (Sustainability Appraisal)

Site reference, name/address & area	1	2	3	4	5	6	7	8	9	10	11	12	13	14	15	16	17	18	19	20	Summary of Issues and Recommendations	Mitigation and Recommendations
Cowling																						
CW004: South of Colne Road, east of Welbeck House, Cowling 2.934ha.	0	0	+	+	+	+	+	0	++	++	-	-	0	-	+	-	+	0	+	+	Level 3: Include in pool of sites for residential use. Development should be restricted to the western half to reduce the impact on the character/appearance of the conservation area as the site to the north, south and west is identified as playing a strong contribution towards the character and appearance of the area. Minor works may be required to extend existing footway/street lighting to serve the site. Access to NYCC standards could be formed onto Keighley Road. The site sits wholly within Flood Zone 1.	5a, 5b, 6, 7, 9

Result: Site performs satisfactorily in the Sustainability Analysis. The site is deemed sustainable in order to enter the **Pool of Sites** (with mitigation measures and recommendations). The site is a candidate for the Preferred Sites list for Cowling, subject to Stage 2 analysis below, and also a possible comparison of the site's merits with other sustainable sites in Cowling if a surplus of sites exists.

Stage 2: District Level Analysis

(I) Viability of Affordable Housing Provision

Α.	The site is likely to deliver 11 or more dwellings (irrespective of being in a designated rural area or not). Affordable housing on site is	Yes	l
	obtained.		l

- B. The site is in a designated rural area, and is likely to deliver 6 or more dwellings. A financial contribution towards affordable housing is obtained.
 C. The site is unlikely to deliver affordable housing (either less than 11 dwellings is likely and the site is not in a designated rural area, or less than six dwellings is likely in a designated rural area).
 - (II) Site Proximity to Designated Landscape Features

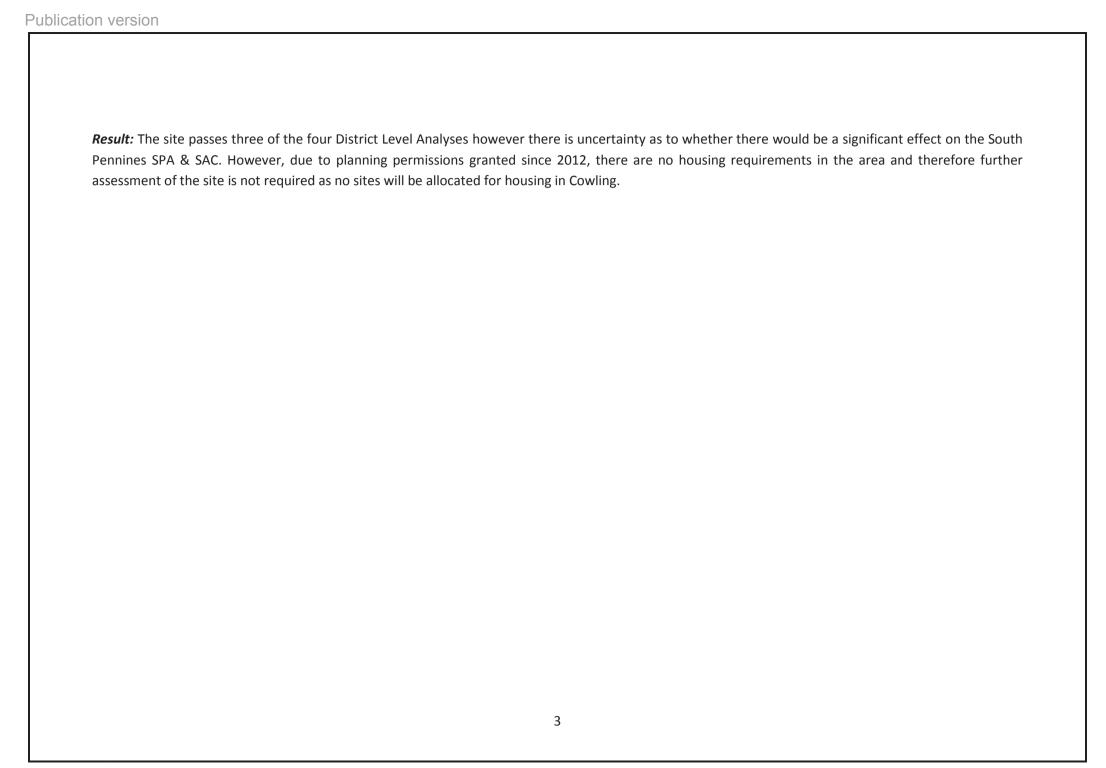
A. Site is likely to have potential to harm the special qualities of the designated landscapes of the YDNP or the AONB, and cannot be mitigated against.	any harm No
B. The location of the site in the context of the settlement (i.e. north-west, central, south-east, etc.; this gives an indication of reproximity to YDNP or AONB, whichever is the nearest).	lative West

(III) Site Proximity to Designated Natural Environment Features

A	. Site is likely to have potential to harm the special qualities of the designated landscapes of the SPA, SAC or Ramsar, and any harm	Potentially
	cannot be mitigated against.	given
		proximity to
		the South
		Pennines
		SPA & SAC
В.	The location of the site in the context of the settlement (i.e. north-west, central, south-east, etc.; this gives an indication of relative	West
	proximity to a SPA, SAC or Ramsar, whichever is the nearest).	

(IV) Site Position in relation to Health & Safety Executive (HSE) Zone

	A. The site lies in the outer Health & Safety Executive zone, or not in an HSE zone.	Yes
	B. The site lies in the Health & Safety Executive middle zone.	
Ī	C. The site lies in the Health & Safety Executive inner zone.	



Settlement Name: Cowling

Site Number and Address: CW005; Former sewerage works and adjoining land at Woodside Farm, Cowling.

Stage 1: Settlement Level Analysis (Sustainability Appraisal)

Site reference, name/address & area	1	2	3	4	5	6	7	8	9	10	11	12	13	14	15	16	17	18	19	2	20	Summary of Issues and Recommendations	Mitigation and Recommendations
Cowling																							
CW005: Former sewerage works and adjoining land at Woodside Farm, Cowling 1.535ha.	-	-	+	+	+	+	0	0	++	++	+		0	+	+	0	+	0	+		+	Level 3: This would need careful siting for the access to get 60m visibility. Development should be focused on the north eastern part of the site as the rest of the site plays a strong contribution to the character and appearance of the area. The site sits wholly within Flood Zone 1.	5a, 5b, 6, 7, 9

Result: Site performs satisfactorily in the Sustainability Analysis. The site is deemed sustainable in order to enter the **Pool of Sites** (with mitigation measures and recommendations). The site is a candidate for the Preferred Sites list for Cowling, subject to Stage 2 analysis below, and also a possible comparison of the site's merits with other sustainable sites in Cowling if a surplus of sites exists.

Stage 2: District Level Analysis

(I) Viability of Affordable Housing Provision

Α.	The site is likely to deliver 11 or more dwellings (irrespective of being in a designated rural area or not). Affordable housing on site is	Yes
	obtained.	
В.	The site is in a designated rural area, and is likely to deliver 6 or more dwellings. A financial contribution towards affordable housing is obtained.	
C.	The site is unlikely to deliver affordable housing (either less than 11 dwellings is likely and the site is not in a designated rural area, or less than six dwellings is likely in a designated rural area).	

(II) Site Proximity to Designated Landscape Features

A.	Site is likely to have potential to harm the special qualities of the designated landscapes of the YDNP or the AONB, and any harm	No
	cannot be mitigated against.	
B.	The location of the site in the context of the settlement (i.e. north-west, central, south-east, etc.; this gives an indication of relative	North
	proximity to YDNP or AONB, whichever is the nearest).	

(III) Site Proximity to Designated Natural Environment Features

A.	Site is likely to have potential to harm the special qualities of the designated landscapes of the SPA, SAC or Ramsar, and any harm	Potentially
	cannot be mitigated against.	given
		proximity to
		the South
		Pennines
		SPA & SAC
B.	The location of the site in the context of the settlement (i.e. north-west, central, south-east, etc.; this gives an indication of relative	North
	proximity to a SPA, SAC or Ramsar, whichever is the nearest).	

(IV) Site Position in relation to Health & Safety Executive (HSE) Zone

A. The site lies in the outer Health & Safety Executive zone, or not in an HSE zone.	Yes
B. The site lies in the Health & Safety Executive middle zone.	
C. The site lies in the Health & Safety Executive inner zone.	

Result: The site passes three of the four District Level Analyses, however there is uncertainty as to whether there would be a significant effect on the South Pennines SPA & SAC. However, due to planning permissions granted since 2012, there are no housing requirements in the area and therefore further assessment of the site is not required as no sites will be allocated for housing in Cowling.

Settlement Name: Cowling

Site Number and Address: CW006; Between Collinge Road and Cow Lane, Cowling.

Stage 1: Settlement Level Analysis (Sustainability Appraisal)

Site reference, name/address & area	1	2	3	4	5	6	7	8	9	10	11	12	13	14	15	16	17	18	19	20	Summary of Issues and Recommendations	Mitigation and Recommendations
Cowling																						
CW006: Between Collinge Road and Cow Lane, Cowling 0.375 ha.	0	0	+	+	+	+	0	0	++	++	-	+	0	+	+	-	+	0	+	+	Level 3: Include in pool of sites for residential use. In regards to access this site cannot be viewed in isolation. A comprehensive development brief for the area needs to be produced. This will enable cumulative impacts to be considered and for arrangements to secure funding for strategic infrastructure improvements to be developed. Access would be acceptable on to Cow Lane. This site has no contribution to the character and appearance of the area. The site sits wholly within Flood Zone 1.	6, 7, 9

Result: Site performs satisfactorily in the Sustainability Analysis. The site is deemed sustainable in order to enter the **Pool of Sites** (with mitigation measures and recommendations). The site is a candidate for the Preferred Sites list for Cowling, subject to Stage 2 analysis below, and also a possible comparison of the site's merits with other sustainable sites in Cowling if a surplus of sites exists.

Stage 2: District Level Analysis

(I) Viability of Affordable Housing Provision

A.	The site is likely to deliver 11 or more dwellings (irrespective of being in a designated rural area or not). Affordable housing on site is	Yes
	obtained.	
В.	The site is in a designated rural area, and is likely to deliver 6 or more dwellings. A financial contribution towards affordable housing is obtained.	
C.	The site is unlikely to deliver affordable housing (either less than 11 dwellings is likely and the site is not in a designated rural area, or less than six dwellings is likely in a designated rural area).	

(II) Site Proximity to Designated Landscape Features

A.	Site is likely to have potential to harm the special qualities of the designated landscapes of the YDNP or the AONB, and any harm cannot be mitigated against.	No
В.		North-East
	proximity to YDNP or AONB, whichever is the nearest).	

(III) Site Proximity to Designated Natural Environment Features

Į.	A. Site is likely to have potential to harm the special qualities of the designated landscapes of the SPA, SAC or Ramsar, and any harm cannot be mitigated against.	Yes
E	B. The location of the site in the context of the settlement (i.e. north-west, central, south-east, etc.; this gives an indication of relative	North-East
	proximity to a SPA, SAC or Ramsar, whichever is the nearest).	

(IV) Site Position in relation to Health & Safety Executive (HSE) Zone

A.	The site lies in the outer Health & Safety Executive zone, or not in an HSE zone.	Yes
В.	The site lies in the Health & Safety Executive middle zone.	
C.	The site lies in the Health & Safety Executive inner zone.	

Result: The site passes three of the four District Level Analyses. However, due to planning permissions granted since 2012, there are no housing requirements in the area and therefore further assessment of the site is not required as no sites will be allocated for housing in Cowling.

Settlement Name: Cowling

Site Number and Address: CW008; West of Fold Lane, east of Carr Mill, Cowling.

Stage 1: Settlement Level Analysis (Sustainability Appraisal)

Site reference, name/address & area	1	2	3	4	5	6	7	8	9	10	11	12	13	14	15	16	17	18	19	20	Summary of Issues and Recommendations	Mitigation and Recommendations
Cowling																						
CW008: West of Fold Lane, east of Carr Mill, Cowling 1.01ha.	0	0	+	+	+	+	0	0	++	++	-	0	0	-	+	-	+	0	+	-	Level 3: Include in pool of sites for residential use. Works will be required to improve the existing major road and extend existing footway/street lighting to serve the site. Access to NYCC standards could be formed onto Fold Lane. The site sits within Flood Zone 1.	6, 7, 9

Result: Site performs satisfactorily in the Sustainability Analysis. The site is deemed sustainable in order to enter the **Pool of Sites** (with mitigation measures and recommendations). The site is a candidate for the Preferred Sites list for Cowling, subject to Stage 2 analysis below, and also a possible comparison of the site's merits with other sustainable sites in Cowling if a surplus of sites exists.

Stage 2: District Level Analysis

(I) Viability of Affordable Housing Provision

A.	The site is likely to deliver 11 or more dwellings (irrespective of being in a designated rural area or not). Affordable housing on site is	Yes
	obtained.	
В.	The site is in a designated rural area, and is likely to deliver 6 or more dwellings. A financial contribution towards affordable housing is	
	obtained.	

C. The site is unlikely to deliver affordable housing (either less than 11 dwellings is likely and the site is not in a designated rural area, or	
less than six dwellings is likely in a designated rural area).	

(II) Site Proximity to Designated Landscape Features

A.	Site is likely to have potential to harm the special qualities of the designated landscapes of the YDNP or the AONB, and any harm cannot be mitigated against.	No
В.	The location of the site in the context of the settlement (i.e. north-west, central, south-east, etc.; this gives an indication of relative	South
	proximity to YDNP or AONB, whichever is the nearest).	

(III) Site Proximity to Designated Natural Environment Features

A.	Site is likely to have potential to harm the special qualities of the designated landscapes of the SPA, SAC or Ramsar, and any harm	Potentially
	cannot be mitigated against.	given
		proximity to
		the South
		Pennines
		SPA & SAC
B.	The location of the site in the context of the settlement (i.e. north-west, central, south-east, etc.; this gives an indication of relative	South
	proximity to a SPA, SAC or Ramsar, whichever is the nearest).	

(IV) Site Position in relation to Health & Safety Executive (HSE) Zone

A. The site lies in the outer Health & Safety Executive zone, or not in an HSE zone.	Yes
B. The site lies in the Health & Safety Executive middle zone.	
C. The site lies in the Health & Safety Executive inner zone.	

Settlement Name: Cowling

Site Number and Address: CW011; South of Acre Meadow and Laycock Fields, Cowling.

Stage 1: Settlement Level Analysis (Sustainability Appraisal)

Site reference, name/address & area	1	2	3	4	5	6	7	8	9	10	11	12	13	14	15	16	17	18	19	20	Summary of Issues and Recommendations	Mitigation and Recommendations
Cowling																						
CW011: South of Acre Meadow and Laycock Fields, Cowling 0.319ha.	0	0	+	+	+	+	0	+	++	++	-	+	0	0	+	,	+	+	+	-	Level 3: Include in pool for residential development. Works will be required to improve the existing major road and extend existing footway/street lighting to serve the site. An access to NYCC standards could be formed onto Laycock Fields. The site sits wholly within Flood Zone 1.	6, 7, 9

Result: Site performs satisfactorily in the Sustainability Analysis. The site is deemed sustainable in order to enter the **Pool of Sites** (with mitigation measures and recommendations). The site is a candidate for the Preferred Sites list for Cowling, subject to Stage 2 analysis below, and also a possible comparison of the site's merits with other sustainable sites in Cowling if a surplus of sites exists.

Stage 2: District Level Analysis

(I) Viability of Affordable Housing Provision

Α	. The site is likely to deliver 11 or more dwellings (irrespective of being in a designated rural area or not). Affordable housing on site is	
	obtained.	
В	. The site is in a designated rural area, and is likely to deliver 6 or more dwellings. A financial contribution towards affordable housing is obtained.	
С	. The site is unlikely to deliver affordable housing (either less than 11 dwellings is likely and the site is not in a designated rural area, or less than six dwellings is likely in a designated rural area).	Yes

(II) Site Proximity to Designated Landscape Features

Site is likely to have potential to harm the special qualities of the designated landscapes of the YDNP or the AONB, and any harm cannot be mitigated against.	No
The location of the site in the context of the settlement (i.e. north-west, central, south-east, etc.; this gives an indication of relative proximity to YDNP or AONB, whichever is the nearest).	South-West

(III) Site Proximity to Designated Natural Environment Features

A.	Site is likely to have potential to harm the special qualities of the designated landscapes of the SPA, SAC or Ramsar, and any harm	Potentially
	cannot be mitigated against.	given
		proximity to
		the South
		Pennines
		SPA & SAC
B.	The location of the site in the context of the settlement (i.e. north-west, central, south-east, etc.; this gives an indication of relative	South-West
	proximity to a SPA, SAC or Ramsar, whichever is the nearest).	

(IV) Site Position in relation to Health & Safety Executive (HSE) Zone

A. The site lies in the outer Health & Safety Executive zone, or not in an HSE zone.	Yes
B. The site lies in the Health & Safety Executive middle zone.	
C. The site lies in the Health & Safety Executive inner zone.	

Result: The site passes two of the four District Level Analyses, however there is uncertainty as to whether there would be a significant effect on the South Pennines SPA & SAC. However, due to planning permissions granted since 2012, there are no housing requirements in the area and therefore further assessment of the site is not required as no sites will be allocated for housing in Cowling.

Settlement Name: Draughton

Site Number and Address: DR002; Land adjacent to Meadowcroft.

Stage 1: Settlement Level Analysis (Sustainability Appraisal)

	Sust	ainab	oility A	Appra	isal O	bject	tives															
Site reference,	1	2	3	4	5	6	7	8	9	10	11	12	13	14	15	16	17	18	19	20	Summary of Issues and	Mitigation and
name/address & area																					Recommendations	Recommendations
Draughton																						
DR002; Land adjacent to Meadowcroft; 1.631 ha.																					Stage 1: Site is not located in a settlement within the designated Spatial Strategy hierarchy of Craven.	N/A

Result: Site does not move past a Level 1 acknowledgement, and the site is not suitable to undergo a Sustainability Analysis as the site is in a settlement not designated in the Spatial Strategy.

Settlement Name: Draughton

Site Number and Address: DR003; Land north of A65 (west parcel).

Stage 1: Settlement Level Analysis (Sustainability Appraisal)

	Sust	ainab	ility A	Appra	isal C)bject	tives															
Site reference,	1	2	3	4	5	6	7	8	9	10	11	12	13	14	15	16	17	18	19	20	Summary of Issues and	Mitigation and
name/address & area																					Recommendations	Recommendations
Draughton																						
	•																				•	
DR003; Land north of A65 (west parcel); 0.616 ha.																					Stage 1: Site is not located in a settlement within the designated Spatial Strategy hierarchy of Craven.	N/A

Result: Site does not move past a Level 1 acknowledgement, and the site is not suitable to undergo a Sustainability Analysis as the site is in a settlement not designated in the Spatial Strategy.

Settlement Name: Draughton

Site Number and Address: DR005; Land at Draughton House.

Stage 1: Settlement Level Analysis (Sustainability Appraisal)

	Sust	ainab	ility A	Appra	isal C	bject	tives															
Site reference,	1	2	3	4	5	6	7	8	9	10	11	12	13	14	15	16	17	18	19	20	Summary of Issues and	Mitigation and
name/address & area																					Recommendations	Recommendations
Draughton																						
DR005; Land at Draughton House; 2.549 ha.			-																		Stage 1: Site is not located in a settlement within the designated Spatial Strategy hierarchy of Craven.	N/A

Result: Site does not move past a Level 1 acknowledgement, and the site is not suitable to undergo a Sustainability Analysis as the site is in a settlement not designated in the Spatial Strategy.

Settlement Name: Embsay

Site Number and Address: EM002; East of West lane, north of Dalacres.

Stage 1: Settlement Level Analysis (Sustainability Appraisal)

	Susta	ainab	ility /	Appra	isal O	bject	ives															
Site reference,	1	2	3	4	5	6	7	8	9	10	11	12	13	14	15	16	17	18	19	20	Summary of Issues and	Mitigation and
name/address & area																					Recommendations	Recommendations
Embsay																						
_																						
EM002; East of West lane, north of Dalacres Crescent; 1.42 ha.	0	0	+	+	+	+	0	1	+	+	+	,	0	0	+	1	0	0	+	+	Stage 2: The site is in the Conservation Area and provides a strong contribution to it. Possible access from the site is difficult as West Lane is a narrow road with a hazardous bend adjacent to the site.	

Result: Site does not move past a Level 1 acknowledgement, and the site is not suitable to undergo a Sustainability Analysis.

Settlement Name: Embsay

Site Number and Address: EM005; Land south of Skipton Road.

Stage 1: Settlement Level Analysis (Sustainability Appraisal)

	Sust	ainab	ility A	Appra	isal C	bject	ives															
Site reference,	1	2	3	4	5	6	7	8	9	10	11	12	13	14	15	16	17	18	19	20	Summary of Issues and	Mitigation and
name/address & area																					Recommendations	Recommendations
Embsay																						
EM005; Land south of Skipton Road; 1.459 ha.																					Stage 1: The site does not contain at least 0.1 hectares of land that is at the lowest risk of flooding.	

Result: Site does not move past a Level 1 acknowledgement, and the site is not suitable to undergo a Sustainability Analysis. The site does not contain at least 0.1 hectares of land that is at the lowest risk of flooding.

Settlement Name: Embsay

Site Number and Address: EM010; Land to the south of Kirk Lane, Eastby.

Stage 1: Settlement Level Analysis (Sustainability Appraisal)

	Susta	ainab	ility A	Appra	isal C	bject	ives															
Site reference,	1	2	3	4	5	6	7	8	9	10	11	12	13	14	15	16	17	18	19	20	Summary of Issues and	Mitigation and
name/address & area																					Recommendations	Recommendations
Embsay																						
EM010; Land to the south of Kirk Lane, Eastby; 0.985 ha.	0	0	0	0	0	0	0	-	+	+	-	-	0	-	+	-	0	0	0	+	Stage 2-5: A potential site for residential development, but it is quite isolated from the village centre of Embsay, particularly for a relatively large site. Some issues of medium to high risk of surface water flooding, which would need investigation.	

Result: Site does not perform to an adequate standard in the Sustainability Analysis, and the site is not deemed sustainable in order to enter the **Pool of Sites**. The site has numerous negatives, which outnumber the positives for the site.

Settlement Name: Embsay

Site Number and Address: EM012; Land between Embsay and Eastby.

Stage 1: Settlement Level Analysis (Sustainability Appraisal)

	Sust	ainab	ility A	pprai	isal O	bject	ives															
Site reference,	1	2	3	4	5	6	7	8	9	10	11	12	13	14	15	16	17	18	19	20	Summary of Issues and	Mitigation and
name/address & area																					Recommendations	Recommendations
Embsay																						
EM012; Land between Embsay and Eastby; 12.252 ha.	0	0	0	0	0	0	0	0	0	-	-	-	0	-	+	-	-	0	+	+	Level 2: A potential site for residential development, but it is a very large site which may be inappropriate for full development given the relatively low housing requirements for Embsay. Some issues of medium to high risk of surface water flooding areas scattered throughout the site. A listed building is close to the site to the west. A gas pipeline runs through the site. The national park border is adjacent.	2, 5a, 5b, 9

Result: Site does not perform to an adequate standard in the Sustainability Analysis, and the site is not deemed sustainable in order to enter the **Pool of Sites**. The site has numerous negatives, which outnumber the positives for the site.

Settlement Name: Embsay

Site Number and Address: EM017; Land off Low Lane.

Stage 1: Settlement Level Analysis (Sustainability Appraisal)

	Susta	ainab	ility /	Appra	isal C	Object	ives															
Site reference,	1	2	3	4	5	6	7	8	9	10	11	12	13	14	15	16	17	18	19	20	Summary of Issues and	Mitigation and
name/address & area																					Recommendations	Recommendations
Embsay																						
EM017; Land off Low Lane; 1.051 ha.	0	0	+	+	+	+	0	-	+	0	0	+	0	1		-	0	+	+	+	Level 2: The site is not connected to the built up area of the village at this point in time (depending on neighbouring sites potentially coming forward).	

Result: Site does not perform to an adequate standard in the Sustainability Analysis, and the site is not deemed sustainable in order to enter the **Pool of Sites**. The site is not currently connected to the settlement.

Settlement Name: Embsay

Site Number and Address: EM018; Land to the south of the cricket field.

Stage 1: Settlement Level Analysis (Sustainability Appraisal)

	Sust	ainab	ility /	Appra	isal C	Object	ives															
Site reference, name/address & area	1	2	3	4	5	6	7	8	9	10	11	12	13	14	15	16	17	18	19	20	Summary of Issues and Recommendations	Mitigation and Recommendations
Embsay																						
EM018; Land to the south of the cricket field; 3.738 ha.	0	0	+	+	+	+	0	-	+	0	0	+	0	-	-	-	0	+	+	+	Level 2: The site is not connected to the built up area of the village at this point in time (depending on neighbouring sites potentially coming forward).	

Result: Site does not perform to an adequate standard in the Sustainability Analysis, and the site is not deemed sustainable in order to enter the **Pool of Sites**. The site is currently not connected to the settlement.

Settlement Name: Embsay

Site Number and Address: EM001; East of Laurel Croft, south and east of Village Hall.

Stage 1: Settlement Level Analysis (Sustainability Appraisal)

	Susta	ainab	ility A	Appra	isal C	bject	ives															
Site reference,	1	2	3	4	5	6	7	8	9	10	11	12	13	14	15	16	17	18	19	20		Mitigation and
name/address & area																					Recommendations	Recommendations
EM001; East of Laurel Croft, south and east of Village Hall; 0.747 ha.	0	0	+	+	+	+	0	-	+	+	+	-	0	0	+	-	0	0	+	+	Stage 3 (Pass): The majority of the site is in FRZ1 and the surface water risk is low. The site is partly in the Conservation Area. The western portion of the site may be utilised for residential development as it has an existing access (Laurel Croft), but the laneway dividing the site and the eastern portion may be left as open green space due to its strong landscape character. A planning application was refused and at appeal based on access and visibility (26/2015/16037).	5a, 5b, 9

Result: Site performs satisfactorily in the Sustainability Analysis. The site is deemed sustainable in order to enter the **Pool of Sites** (with mitigation measures and recommendations). The site is a candidate for the Preferred Sites list for Embsay, subject to Stage 2 analysis below, and also a possible comparison of the site's merits with other sustainable sites in Embsay if a surplus of sites exists, and finally if a continuing requirement for sites exists in Embsay.

Stage 2: District Level Analysis

(I) Viability of Affordable Housing Provision


A.	The site is likely to deliver 11 or more dwellings (irrespective of being in a designated rural area or not). Affordable housing on site is	Yes
	obtained.	

- B. The site is in a designated rural area, and is likely to deliver 6 or more dwellings. A financial contribution towards affordable housing is obtained.
 C. The site is unlikely to deliver affordable housing (either less than 11 dwellings is likely and the site is not in a designated rural area, or less than six dwellings is likely in a designated rural area).
 - (II) Site Proximity to Designated Landscape Features
- A. Site is likely to have potential to harm the special qualities of the designated landscapes of the YDNP or the AONB, and any harm cannot be mitigated against.
 B. The location of the site in the context of the settlement (i.e. north-west, central, south-east, etc.; this gives an indication of relative proximity to YDNP or AONB, whichever is the nearest).
 - (III) Site Proximity to Designated Natural Environment Features
- A. Site is likely to have potential to harm the special qualities of the designated landscapes of the SPA, SAC or Ramsar, and any harm cannot be mitigated against.

 B. The location of the site in the context of the settlement (i.e. north-west, central, south-east, etc.; this gives an indication of relative proximity to a SPA, SAC or Ramsar, whichever is the nearest).
 - (IV) Site Position in relation to Health & Safety Executive (HSE) Zone
- A. The site lies in the outer Health & Safety Executive zone, or not in an HSE zone.

 B. The site lies in the Health & Safety Executive middle zone.

 C. The site lies in the Health & Safety Executive inner zone.



Settlement Name: Embsay

Site Number and Address: EM006; Land on west side of entrance to Embsay station.

Stage 1: Settlement Level Analysis (Sustainability Appraisal)

	Sust	ainab	ility A	Appra	isal O	bject	ives															
Site reference,	1	2	3	4	5	6	7	8	9	10	11	12	13	14	15	16	17	18	19	20	Summary of Issues and	Mitigation and
name/address & area																					Recommendations	Recommendations
EM006; Land on west side of entrance to Embsay station; 0.261 ha.	0	0	+	+	+	+	0	+	+	+	+	++	0	0	+	-	0	0	+	+	Stage 6 (Pass): This would seem to be a good opportunity site on the approach to the railway station. The majority of the site is in FRZ1 and the site has a low surface water risk.	5b, 9

Result: Site performs satisfactorily in the Sustainability Analysis. The site is deemed sustainable in order to enter the **Pool of Sites** (with mitigation measures and recommendations). The site is a candidate for the Preferred Sites list for Embsay, subject to Stage 2 analysis below, and also a possible comparison of the site's merits with other sustainable sites in Embsay if a surplus of sites exists, and finally if a continuing requirement for sites exists in Embsay.

Stage 2: District Level Analysis

(I) Viability of Affordable Housing Provision

A.	The site is likely to deliver 11 or more dwellings (irrespective of being in a designated rural area or not). Affordable housing on site is	
	obtained.	
B.	The site is in a designated rural area, and is likely to deliver 6 or more dwellings. A financial contribution towards affordable housing is	Yes
	obtained.	

- C. The site is unlikely to deliver affordable housing (either less than 11 dwellings is likely and the site is not in a designated rural area, or less than six dwellings is likely in a designated rural area).
- (II) Site Proximity to Designated Landscape Features
- A. Site is likely to have potential to harm the special qualities of the designated landscapes of the YDNP or the AONB, and any harm cannot be mitigated against.

 B. The location of the site in the context of the settlement (i.e. north-west, central, south-east, etc.; this gives an indication of relative proximity to YDNP or AONB, whichever is the nearest).
 - (III) Site Proximity to Designated Natural Environment Features
- A. Site is likely to have potential to harm the special qualities of the designated landscapes of the SPA, SAC or Ramsar, and any harm cannot be mitigated against.

 B. The location of the site in the context of the settlement (i.e. north-west, central, south-east, etc.; this gives an indication of relative proximity to a SPA, SAC or Ramsar, whichever is the nearest).
 - (IV) Site Position in relation to Health & Safety Executive (HSE) Zone

A. The site lies in the outer Health & Safety Executive zone, or not in an HSE zone.	Yes
B. The site lies in the Health & Safety Executive middle zone.	
C. The site lies in the Health & Safety Executive inner zone.	

Result: The site passes all four District Level Analyses. However, the site is not considered as a Preferred Site because no more sites are required in Embsay due to the amount of previous allocations and planning permissions since 2012.

Settlement Name: Kildwick

Site Number and Address: Land to the east of Croft House Farm, Kildwick Grange

Stage 1: Settlement Level Analysis (Sustainability Appraisal)

	Sust	ainab	ility i	Appra	isal C	Objec	tives															
Site reference,	1	2	3	4	5	6	7	8	9	10	11	12	13	14	15	16	17	18	19	20	Summary of Issues and	Mitigation and
name/address & area																					Recommendations	Recommendations
KL005; Land to the east of Croft House Farm; 1.447 ha.	0	0	-	-	1	1	0	+	++	0	+	-	0	-	+	+	+	0	+		Level 1: The site is judged to be located at an inappropriate distance from the built up area of the settlement in the Spatial Strategy.	

Result: Site does not move past a Level 1 acknowledgement, and the site is not suitable to undergo a Sustainability Analysis as the site is judged to be located at an inappropriate distance from the built up area of Kildwick, which is a settlement in the Spatial Strategy.

Settlement Name: Farnhill

Site Number and Address: Land at Stables/White House Farm

Stage 1: Settlement Level Analysis (Sustainability Appraisal)

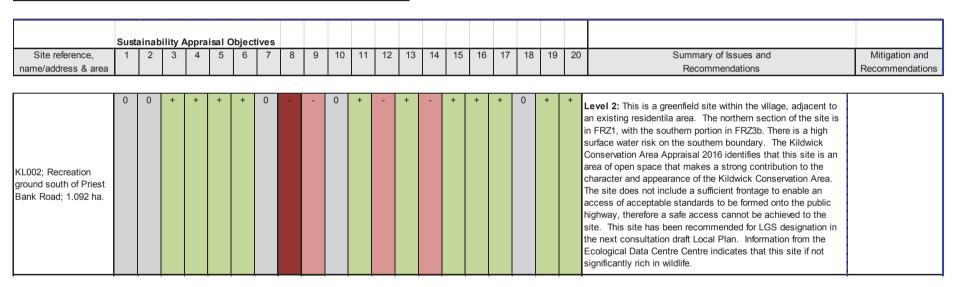
	Sust	ainab	ility A	\ppra	isal C	Object	tives															
Site reference, name/address & area	1	2	3	4	5	6	7	8	9	10	11	12	13	14	15	16	17	18	19	20	Summary of Issues and Recommendations	Mitigation and Recommendation
A002; Land at Stables/White House Farm; 0.898 ha.	0	0	-	-	-	-	0	+	-	0	+	-	0	-	+	-	-	0	+	+	Level 2: This site is located on the edge of the main settlemen of Famhill, seperated by the canal. The site is a number of different ownerships and comprises two seperate parcels of land. A portion of the southern parcel of land is loacted in FRZ3b, which would not be suitable for residential development. The northen parcel of land is all within FRZ1. Safe access can be achieved from the site from the A629. A traffic impact assessment may be required to address the traffic effects on the village of developing the whole site. The Famhill Conservation Area Appraisal 2016 identifies the northern parcel of land as an area of open space that makes a strong contribution to the character and appearance of the Conservation Area. This appraisal states that the southern parcel of land makes some contribution. Sensitive design would be required on site given its prominent location. Minor topographical issues on the east of the site.	1 7, 9

Result: Site does not perform to an adequate standard in the Sustainability Analysis, and the site is not deemed sustainable in order to enter the **Pool of Sites**. The site has numerous negatives, which outnumber the positives for the site.

Settlement Name: Kildwick

Site Number and Address: Recreation ground south of Priest Bank Road

Stage 1: Settlement Level Analysis (Sustainability Appraisal)

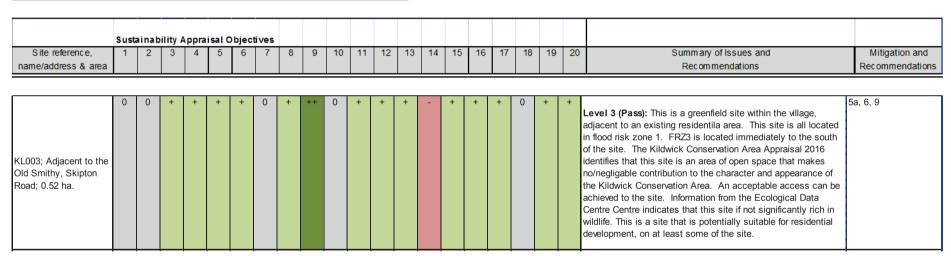


Result: Site does not perform to an adequate standard in the Sustainability Analysis, and the site is not deemed sustainable in order to enter the **Pool of Sites**. The site presents an inadequate road access, is partly located in flood risk zone 3b and the site, as an existing area of open space the site makes a significant contribution to the character and appearance of Kildwick Conservation Area. These are determining impediments to selection of this site.

Settlement Name: Kildwick

Site Number and Address: Adjacent to the Old Smithy, Skipton Road

Stage 1: Settlement Level Analysis (Sustainability Appraisal)



Result: Site performs satisfactorily in the Sustainability Analysis. The site is deemed sustainable in order to enter the **Pool of Sites** (with mitigation measures and recommendations). The site is a candidate for the Preferred Sites list for Kildwick, subject to Stage 2 analysis below, and also a possible comparison of the site's merits with other sustainable sites in Kildwick if a surplus of sites exists.

Stage 2: District Level Analysis

(I) Viability of Affordable Housing Provision

/	A. The site is likely to deliver 11 or more dwellings (irrespective of being in a designated rural area or not). Affordable housing on site is	Yes
	obtained.	
I	3. The site is in a designated rural area, and is likely to deliver 6 or more dwellings. A financial contribution towards affordable housing is obtained.	
(C. The site is unlikely to deliver affordable housing (either less than 11 dwellings is likely and the site is not in a designated rural area, or less than six dwellings is likely in a designated rural area).	

(II) Site Proximity to Designated Landscape Features


A.	Site is likely to have potential to harm the special qualities of the designated landscapes of the YDNP or the AONB, and any harm cannot be mitigated against.	No
В.	The location of the site in the context of the settlement (i.e. north-west, central, south-east, etc.; this gives an indication of relative proximity to YDNP or AONB, whichever is the nearest).	Central

(III) Site Proximity to Designated Natural Environment Features

A. Site is likely to have potential to harm the special qualities of the designated landscapes of the SPA, SAC or Ramsar cannot be mitigated against.	r, and any harm	No
B. The location of the site in the context of the settlement (i.e. north-west, central, south-east, etc.; this gives an indicatio proximity to a SPA, SAC or Ramsar, whichever is the nearest).	on of relative Cer	ntral

(IV) Site Position in relation to Health & Safety Executive (HSE) Zone

A. The site lies in the outer Health & Safety Executive zone, or not in an HSE zone.	Yes
B. The site lies in the Health & Safety Executive middle zone.	
C. The site lies in the Health & Safety Executive inner zone.	



Settlement Name: Kildwick

Site Number and Address: Land north west of Priest Bank Road

Stage 1: Settlement Level Analysis (Sustainability Appraisal)



Result: Site performs satisfactorily in the Sustainability Analysis. The site is deemed sustainable in order to enter the **Pool of Sites** (with mitigation measures and recommendations). The site is a candidate for the Preferred Sites list for Kildwick, subject to Stage 2 analysis below, and also a possible comparison of the site's merits with other sustainable sites in Kildwick if a surplus of sites exists.

Stage 2: District Level Analysis

(I) Viability of Affordable Housing Provision

/	A. The site is likely to deliver 11 or more dwellings (irrespective of being in a designated rural area or not). Affordable housing on site is	Yes
	obtained.	
I	3. The site is in a designated rural area, and is likely to deliver 6 or more dwellings. A financial contribution towards affordable housing is obtained.	
(C. The site is unlikely to deliver affordable housing (either less than 11 dwellings is likely and the site is not in a designated rural area, or less than six dwellings is likely in a designated rural area).	

(II) Site Proximity to Designated Landscape Features


Α	A. Site is likely to have potential to harm the special qualities of the designated landscapes of the YDNP or the AONB, and any harm cannot be mitigated against.	No
В	3. The location of the site in the context of the settlement (i.e. north-west, central, south-east, etc.; this gives an indication of relative proximity to YDNP or AONB, whichever is the nearest).	Central

(III) Site Proximity to Designated Natural Environment Features

	likely to have potential to harm the special qualities of the designated landscapes of the SPA, SAC or Ramsar, and any harm	No
cannot	be mitigated against.	
B. The loc	cation of the site in the context of the settlement (i.e. north-west, central, south-east, etc.; this gives an indication of relative	Central
	ity to a SPA, SAC or Ramsar, whichever is the nearest).	

(IV) Site Position in relation to Health & Safety Executive (HSE) Zone

A. The site lies in the outer Health & Safety Executive zone, or not in an HSE zone.	Yes
B. The site lies in the Health & Safety Executive middle zone.	
C. The site lies in the Health & Safety Executive inner zone.	



Settlement Name: Giggleswick

Site Number and Address: SG001; Land east of Stackhouse Lane.

Stage 1: Settlement Level Analysis (Sustainability Appraisal)

	Susta	ainab	ility A	Appra	isal C	Object	tives															
Site reference,	1	2	3	4	5	6	7	8	9	10	11	12	13	14	15	16	17	18	19	20	Summary of Issues and	Mitigation and
name/address & area																					Recommendations	Recommendations
			ı													1						
SG001; Land east of																					Level 1: Site is located outside of the settlement of	
Stackhouse Lane; 0.2																					Giggleswick and is therefore it is not deemed to be in a	
ha.																					sustainable location.	

Result: Site does not move past a Level 1 acknowledgement, and the site is not suitable to undergo a Sustainability Analysis. The site is located outside of the settlement of Giggleswick and is therefore it is not deemed to be in a sustainable location.

Settlement Name: Giggleswick

Site Number and Address: SG013; South of junction of Lords Close and Bankwell Close.

Stage 1: Settlement Level Analysis (Sustainability Appraisal)

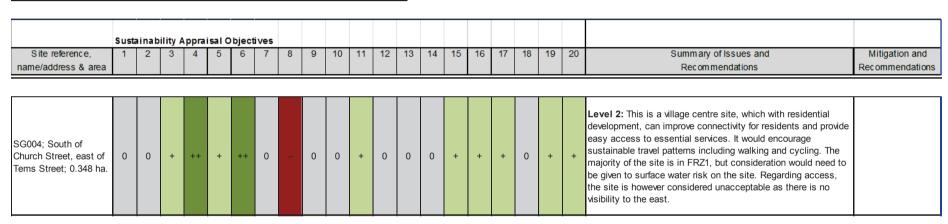
	Sust	ainab	oility /	Appra	isal C	Object	ives															
Site reference,	1	2	3	4	5	6	7	8	9	10	11	12	13	14	15	16	17	18	19	20	Summary of Issues and	Mitigation and
name/address & area																					Recommendations	Recommendations
SG013; South of junction of Lords Close and Bankwell Close; 0.25 ha.																					Planning Permission approved (31/2014/15013) for 10 dwellings on the site. Hence, site not to be taken forward.	

Result: Site does not move past a Level 1 acknowledgement, and the site is not suitable to undergo a Sustainability Analysis. The site has currently planning permission.

Settlement Name: Giggleswick

Site Number and Address: SG004; South of Church Street, east of Tems Street.

Stage 1: Settlement Level Analysis (Sustainability Appraisal)

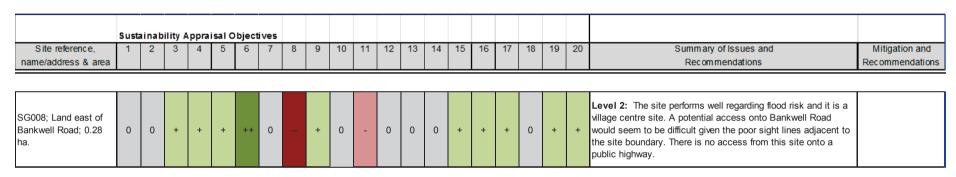


Result: Site does not perform satisfactorily in the Sustainability Analysis. The site is not deemed sustainable in order to enter the Pool of Sites; the site does not have an acceptable access.

Settlement Name: Giggleswick

Site Number and Address: SG008; Land east of Bankwell Road.

Stage 1: Settlement Level Analysis (Sustainability Appraisal)

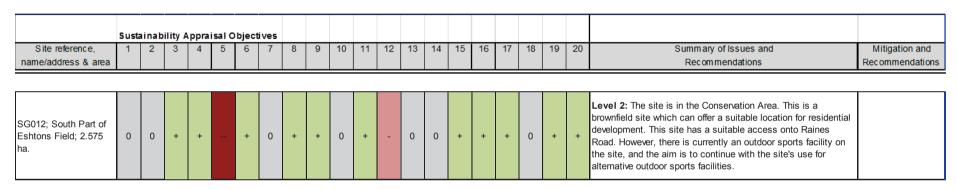


Result: Site does not perform satisfactorily in the Sustainability Analysis. The site is not deemed sustainable in order to enter the Pool of Sites; the site does not have an acceptable access.

Settlement Name: Giggleswick

Site Number and Address: SG012; South Part of Eshtons Field.

Stage 1: Settlement Level Analysis (Sustainability Appraisal)



Result: Site does not perform satisfactorily in the Sustainability Analysis. The site is not deemed sustainable in order to enter the Pool of Sites; the site currently has an outdoor sports facility.

Settlement Name: Giggleswick

Site Number and Address: SG062; Between Morrison House and Raines Court, Raines Road.

Stage 1: Settlement Level Analysis (Sustainability Appraisal)

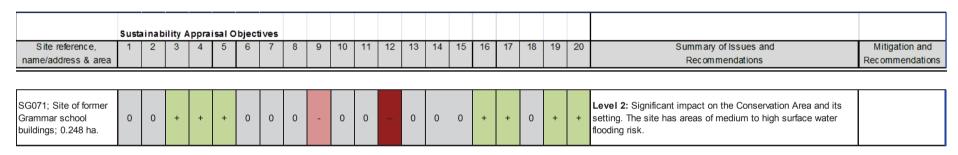


Result: Site does not perform satisfactorily in the Sustainability Analysis. The site is not deemed sustainable in order to enter the Pool of Sites; access is considered unacceptable as there is insufficient frontage.

Settlement Name: Giggleswick

Site Number and Address: SG071; Site of former Grammar school buildings.

Stage 1: Settlement Level Analysis (Sustainability Appraisal)

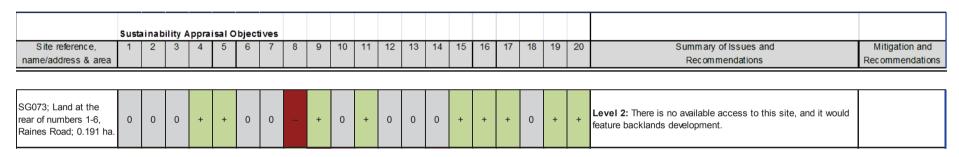


Result: Site does not perform satisfactorily in the Sustainability Analysis. The site is not deemed sustainable in order to enter the Pool of Sites; the site is deemed to have a significant impact on the conservation area.

Settlement Name: Giggleswick

Site Number and Address: SG073; Land at the rear of numbers 1-6, Raines Road.

Stage 1: Settlement Level Analysis (Sustainability Appraisal)

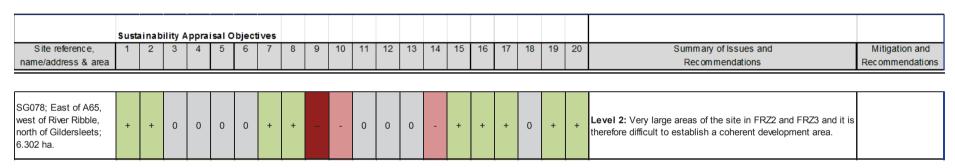


Result: Site does not perform satisfactorily in the Sustainability Analysis. The site is not deemed sustainable in order to enter the Pool of Sites; the site has no available access and it would feature backlands development.

Settlement Name: Giggleswick

Site Number and Address: SG078; East of A65 west of River Ribble, north of Gildersleets.

Stage 1: Settlement Level Analysis (Sustainability Appraisal)



Result: Site does not perform satisfactorily in the Sustainability Analysis. The site is not deemed sustainable in order to enter the Pool of Sites; the site has large areas in Flood Risk Zone 2 and 3, and it is difficult to establish a coherent development area.

Settlement Name: Giggleswick

Site Number and Address: SG084; Land to the east of A65 and north of Gildersheets.

Stage 1: Settlement Level Analysis (Sustainability Appraisal)

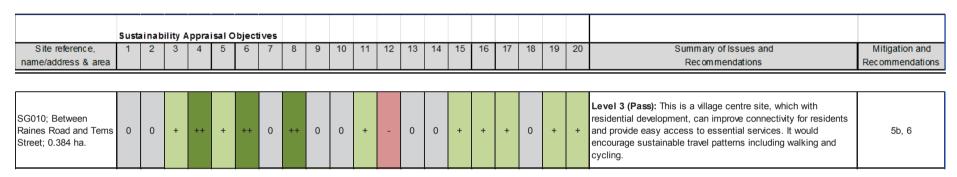


Result: Site does not perform satisfactorily in the Sustainability Analysis. The site is not deemed sustainable in order to enter the Pool of Sites; the site has large areas of high surface water risk, and it is difficult to establish a coherent development area.

Settlement Name: Giggleswick

Site Number and Address: SG010; Between Raines Road and Tems Street.

Stage 1: Settlement Level Analysis (Sustainability Appraisal)



Result: Site performs satisfactorily in the Sustainability Analysis. The site is deemed sustainable in order to enter the **Pool of Sites** (with mitigation measures and recommendations). The site is a candidate for the Preferred Sites list for Giggleswick, subject to Stage 2 analysis below, and also a possible comparison of the site's merits with other sustainable sites in Giggleswick if a surplus of sites exists.

Stage 2: District Level Analysis

(I) Delivery of Affordable Housing

Α.	The site is likely to deliver 11 or more dwellings (irrespective of being in a designated rural area or not). Affordable housing on site is	Yes
	obtained.	
В.	The site is in a designated rural area, and is likely to deliver 6 or more dwellings. A financial contribution towards affordable housing is	

obtained.	
C. The site is unlikely to deliver affordable housing (either less than 11 dwellings is likely and the site is not in a designated rural area, or	
less than six dwellings is likely in a designated rural area).	

(II) Site Proximity to Designated Landscape Features

Site is likely to have potential to harm the special qualities of the designated landscapes of the YDNP or the AONB, and any	harm No
cannot be mitigated against.	
The location of the site in the context of the settlement (i.e. north-west, central, south-east, etc.; this gives an indication of relative	e North
proximity to YDNP or AONB, whichever is the nearest).	

(III) Site Proximity to Designated Natural Environment Features

A.	Site is likely to have potential to harm the special qualities of the designated landscapes of the SPA, SAC or Ramsar, and any harm	No
	cannot be mitigated against.	
В.	The location of the site in the context of the settlement (i.e. north-west, central, south-east, etc.; this gives an indication of relative	North
	proximity to a SPA, SAC or Ramsar, whichever is the nearest).	

(IV) Site Position in relation to Health & Safety Executive (HSE) Zone

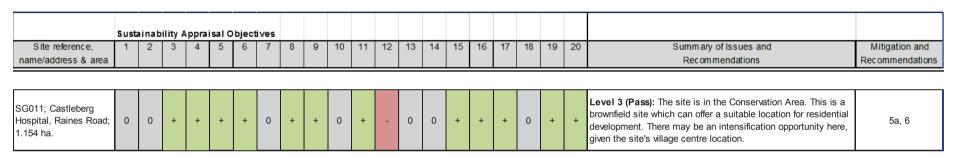
A. The site lies in the outer Health & Safety Executive zone, or not in an HSE zone.	Yes
B. The site lies in the Health & Safety Executive middle zone.	
C. The site lies in the Health & Safety Executive inner zone.	

Result: The site passes all four District Level Analyses. It can be potentially a Preferred Site, but Giggleswick is not to be allocated any Preferred Sites under this Local Plan process.

Settlement Name: Giggleswick

Site Number and Address: SG011; Castleberg Hospital, Raines Road.

Stage 1: Settlement Level Analysis (Sustainability Appraisal)



Result: Site performs satisfactorily in the Sustainability Analysis. The site is deemed sustainable in order to enter the **Pool of Sites** (with mitigation measures and recommendations). The site is a candidate for the Preferred Sites list for Giggleswick, subject to Stage 2 analysis below, and also a possible comparison of the site's merits with other sustainable sites in Giggleswick if a surplus of sites exists.

Stage 2: District Level Analysis

(I) Delivery of Affordable Housing

A.	The site is likely to deliver 11 or more dwellings (irrespective of being in a designated rural area or not). Affordable housing on site is	Yes	
	obtained.		ı
В.	The site is in a designated rural area, and is likely to deliver 6 or more dwellings. A financial contribution towards affordable housing is		1
	obtained.		ı

- C. The site is unlikely to deliver affordable housing (either less than 11 dwellings is likely and the site is not in a designated rural area, or less than six dwellings is likely in a designated rural area).
- (II) Site Proximity to Designated Landscape Features

A. Site is likely to have potential to harm the special qualities of the designated landscapes of the YDNP or the AONB, and any harm cannot be mitigated against.	No
B. The location of the site in the context of the settlement (i.e. north-west, central, south-east, etc.; this gives an indication of relative	North
proximity to YDNP or AONB, whichever is the nearest).	1

(III) Site Proximity to Designated Natural Environment Features

	A. Site is likely to have potential to harm the special qualities of the designated landscapes of the SPA, SAC or Ramsar, and any harm cannot be mitigated against.	No
ſ	B. The location of the site in the context of the settlement (i.e. north-west, central, south-east, etc.; this gives an indication of relative	North
	proximity to a SPA, SAC or Ramsar, whichever is the nearest).	

(IV) Site Position in relation to Health & Safety Executive (HSE) Zone

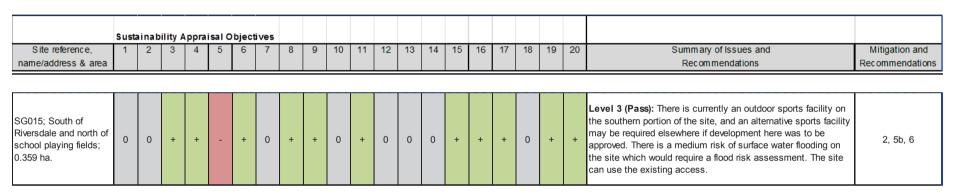
A. The site lies in the outer Health & Safety Executive zone, or not in an HSE zone.	Yes
B. The site lies in the Health & Safety Executive middle zone.	
C. The site lies in the Health & Safety Executive inner zone.	

Result: The site passes all four District Level Analyses. It can be potentially a Preferred Site, but Giggleswick is not to be allocated any Preferred Sites under the draft Local Plan.

Settlement Name: Giggleswick

Site Number and Address: SG015; South of Riversdale and north of school playing fields.

Stage 1: Settlement Level Analysis (Sustainability Appraisal)



Result: Site performs satisfactorily in the Sustainability Analysis. The site is deemed sustainable in order to enter the **Pool of Sites** (with mitigation measures and recommendations). The site is a candidate for the Preferred Sites list for Giggleswick, subject to Stage 2 analysis below, and also a possible comparison of the site's merits with other sustainable sites in Giggleswick if a surplus of sites exists.

Stage 2: District Level Analysis

(I) Delivery of Affordable Housing

A. The site is likely to deliver 11 or more dwellings (irrespective of being in a designated rural area or not). Affordable housing on site is obtained.

- B. The site is in a designated rural area, and is likely to deliver 6 or more dwellings. A financial contribution towards affordable housing is obtained.
 C. The site is unlikely to deliver affordable housing (either less than 11 dwellings is likely and the site is not in a designated rural area, or less than six dwellings is likely in a designated rural area).
 - (II) Site Proximity to Designated Landscape Features


A.	Site is likely to have potential to harm the special qualities of the designated landscapes of the YDNP or the AONB, and any harm cannot be mitigated against.	No
В.	The location of the site in the context of the settlement (i.e. north-west, central, south-east, etc.; this gives an indication of relative proximity to YDNP or AONB, whichever is the nearest).	Central

(III) Site Proximity to Designated Natural Environment Features

- A. Site is likely to have potential to harm the special qualities of the designated landscapes of the SPA, SAC or Ramsar, and any harm cannot be mitigated against.

 B. The location of the site in the context of the settlement (i.e. north-west, central, south-east, etc.; this gives an indication of relative proximity to a SPA, SAC or Ramsar, whichever is the nearest).
 - (IV) Site Position in relation to Health & Safety Executive (HSE) Zone

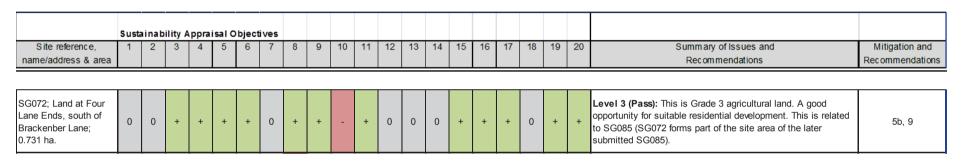
A. The site lies in the outer Health & Safety Executive zone, or not in an H	SE zone.	Yes
B. The site lies in the Health & Safety Executive middle zone.		
C. The site lies in the Health & Safety Executive inner zone.		



Settlement Name: Giggleswick

Site Number and Address: SG072; Land at Four Lane Ends, south of Brackenber Lane.

Stage 1: Settlement Level Analysis (Sustainability Appraisal)



Result: Site performs satisfactorily in the Sustainability Analysis. The site is deemed sustainable in order to enter the **Pool of Sites** (with mitigation measures and recommendations). The site is a candidate for the Preferred Sites list for Giggleswick, subject to Stage 2 analysis below, and also a possible comparison of the site's merits with other sustainable sites in Giggleswick if a surplus of sites exists.

Stage 2: District Level Analysis

(I) Delivery of Affordable Housing

A.	The site is likely to deliver 11 or more dwellings (irrespective of being in a designated rural area or not). Affordable housing on site is obtained.	Yes
В.	The site is in a designated rural area, and is likely to deliver 6 or more dwellings. A financial contribution towards affordable housing is	
	obtained.	

- C. The site is unlikely to deliver affordable housing (either less than 11 dwellings is likely and the site is not in a designated rural area, or less than six dwellings is likely in a designated rural area).
- (II) Site Proximity to Designated Landscape Features
- A. Site is likely to have potential to harm the special qualities of the designated landscapes of the YDNP or the AONB, and any harm cannot be mitigated against.

 B. The location of the site in the context of the settlement (i.e. north-west, central, south-east, etc.; this gives an indication of relative proximity to YDNP or AONB, whichever is the nearest).
 - (III) Site Proximity to Designated Natural Environment Features
- A. Site is likely to have potential to harm the special qualities of the designated landscapes of the SPA, SAC or Ramsar, and any harm cannot be mitigated against.

 B. The location of the site in the context of the settlement (i.e. north-west, central, south-east, etc.; this gives an indication of relative proximity to a SPA, SAC or Ramsar, whichever is the nearest).
 - (IV) Site Position in relation to Health & Safety Executive (HSE) Zone
- A. The site lies in the outer Health & Safety Executive zone, or not in an HSE zone.

 B. The site lies in the Health & Safety Executive middle zone.

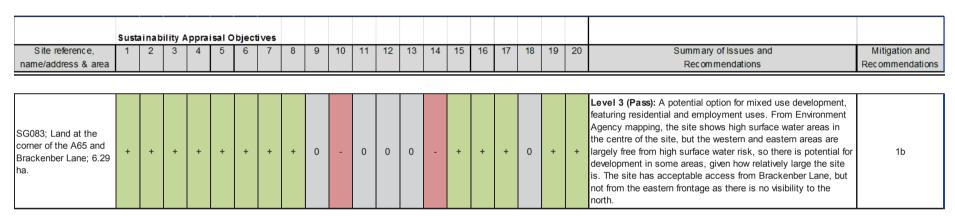
 C. The site lies in the Health & Safety Executive inner zone.

Result: The site passes all four District Level Analyses. It can be potentially a Preferred Site, but Giggleswick is not to be allocated any Preferred Sites under the draft Local Plan.

Settlement Name: Giggleswick

Site Number and Address: SG083; Land at the corner of the A65 and Brackenber Lane.

Stage 1: Settlement Level Analysis (Sustainability Appraisal)



Result: Site performs satisfactorily in the Sustainability Analysis. The site is deemed sustainable in order to enter the **Pool of Sites** (with mitigation measures and recommendations). The site is a candidate for the Preferred Sites list for Giggleswick, subject to Stage 2 analysis below, and also a possible comparison of the site's merits with other sustainable sites in Giggleswick if a surplus of sites exists.

Stage 2: District Level Analysis

(I) Delivery of Affordable Housing

A. The site is likely to deliver 11 or more dwellings (irrespective of being in a designated rural area or not). Affordable housing on site is Yes

obtained.	
B. The site is in a designated rural area, and is likely to deliver 6 or more dwellings. A financial contribution towards affordable housing is obtained.	
C. The site is unlikely to deliver affordable housing (either less than 11 dwellings is likely and the site is not in a designated rural area, or less than six dwellings is likely in a designated rural area).	

(II) Site Proximity to Designated Landscape Features


	A.	Site is likely to have potential to harm the special qualities of the designated landscapes of the YDNP or the AONB, and any harm cannot be mitigated against.	No
_	В.	The location of the site in the context of the settlement (i.e. north-west, central, south-east, etc.; this gives an indication of relative proximity to YDNP or AONB, whichever is the nearest).	South

(III) Site Proximity to Designated Natural Environment Features

A. Site is likely to have potential to harm the special qualities of the cannot be mitigated against.	e designated landscapes of the SPA, SAC or Ramsar, and any harm	No
B. The location of the site in the context of the settlement (i.e. north-proximity to a SPA, SAC or Ramsar, whichever is the nearest).	west, central, south-east, etc.; this gives an indication of relative	South

(IV) Site Position in relation to Health & Safety Executive (HSE) Zone

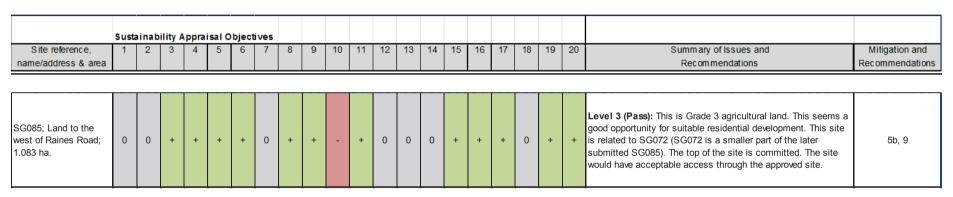
A. The site lies in the outer Health & Safety Executive zone, or not in an HSE zone.	Yes
B. The site lies in the Health & Safety Executive middle zone.	
C. The site lies in the Health & Safety Executive inner zone.	



Settlement Name: Giggleswick

Site Number and Address: SG085; Land to the west of Raines Road.

Stage 1: Settlement Level Analysis (Sustainability Appraisal)



Result: Site performs satisfactorily in the Sustainability Analysis. The site is deemed sustainable in order to enter the **Pool of Sites** (with mitigation measures and recommendations). The site is a candidate for the Preferred Sites list for Giggleswick, subject to Stage 2 analysis below, and also a possible comparison of the site's merits with other sustainable sites in Giggleswick if a surplus of sites exists.

Stage 2: District Level Analysis

(I) Delivery of Affordable Housing


A. The site is likely to deliver 11 or more dwellings (irrespective of being in a designated rural area or not). Affordable housing on site is obtained.

- B. The site is in a designated rural area, and is likely to deliver 6 or more dwellings. A financial contribution towards affordable housing is obtained.
 C. The site is unlikely to deliver affordable housing (either less than 11 dwellings is likely and the site is not in a designated rural area, or less than six dwellings is likely in a designated rural area).
 - (II) Site Proximity to Designated Landscape Features
- A. Site is likely to have potential to harm the special qualities of the designated landscapes of the YDNP or the AONB, and any harm cannot be mitigated against.
 B. The location of the site in the context of the settlement (i.e. north-west, central, south-east, etc.; this gives an indication of relative proximity to YDNP or AONB, whichever is the nearest).
 - (III) Site Proximity to Designated Natural Environment Features
- A. Site is likely to have potential to harm the special qualities of the designated landscapes of the SPA, SAC or Ramsar, and any harm cannot be mitigated against.

 B. The location of the site in the context of the settlement (i.e. north-west, central, south-east, etc.; this gives an indication of relative proximity to a SPA, SAC or Ramsar, whichever is the nearest).
 - (IV) Site Position in relation to Health & Safety Executive (HSE) Zone
- A. The site lies in the outer Health & Safety Executive zone, or not in an HSE zone.

 B. The site lies in the Health & Safety Executive middle zone.

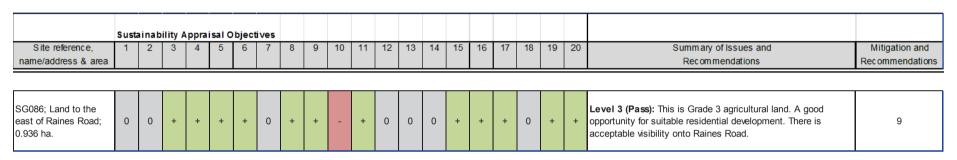
 C. The site lies in the Health & Safety Executive inner zone.



Settlement Name: Giggleswick

Site Number and Address: SG086; Land to the east of Raines Road.

Stage 1: Settlement Level Analysis (Sustainability Appraisal)



Result: Site performs satisfactorily in the Sustainability Analysis. The site is deemed sustainable in order to enter the **Pool of Sites** (with mitigation measures and recommendations). The site is a candidate for the Preferred Sites list for Giggleswick, subject to Stage 2 analysis below, and also a possible comparison of the site's merits with other sustainable sites in Giggleswick if a surplus of sites exists.

Stage 2: District Level Analysis

(I) Delivery of Affordable Housing

A.	The site is likely to deliver 11 or more dwellings (irrespective of being in a designated rural area or not). Affordable housing on site is	Yes
	obtained.	
В.	The site is in a designated rural area, and is likely to deliver 6 or more dwellings. A financial contribution towards affordable housing is	
	obtained.	

- C. The site is unlikely to deliver affordable housing (either less than 11 dwellings is likely and the site is not in a designated rural area, or less than six dwellings is likely in a designated rural area).
- (II) Site Proximity to Designated Landscape Features
- A. Site is likely to have potential to harm the special qualities of the designated landscapes of the YDNP or the AONB, and any harm cannot be mitigated against.

 B. The location of the site in the context of the settlement (i.e. north-west, central, south-east, etc.; this gives an indication of relative proximity to YDNP or AONB, whichever is the nearest).
 - (III) Site Proximity to Designated Natural Environment Features
- A. Site is likely to have potential to harm the special qualities of the designated landscapes of the SPA, SAC or Ramsar, and any harm cannot be mitigated against.

 B. The location of the site in the context of the settlement (i.e. north-west, central, south-east, etc.; this gives an indication of relative proximity to a SPA, SAC or Ramsar, whichever is the nearest).
 - (IV) Site Position in relation to Health & Safety Executive (HSE) Zone

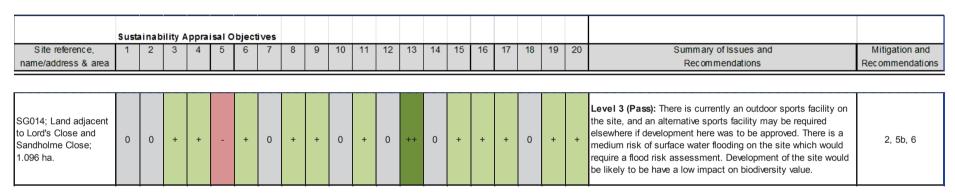
A. The site lies in the outer Health & Safety Executive zone, or not in an HSE zone.	Yes
B. The site lies in the Health & Safety Executive middle zone.	
C. The site lies in the Health & Safety Executive inner zone.	

Result: The site passes all four District Level Analyses. It can be potentially a Preferred Site, but Giggleswick is not to be allocated any Preferred Sites under the draft Local Plan.

Settlement Name: Giggleswick

Site Number and Address: SG014; Land adjacent to Lord's Close and Sandholme Close.

Stage 1: Settlement Level Analysis (Sustainability Appraisal)



Result: Site performs satisfactorily in the Sustainability Analysis. The site is deemed sustainable in order to enter the **Pool of Sites** (with mitigation measures and recommendations). The site is a candidate for the Preferred Sites list for Giggleswick, subject to Stage 2 analysis below, and also a possible comparison of the site's merits with other sustainable sites in Giggleswick if a surplus of sites exists.

Stage 2: District Level Analysis

(I) Delivery of Affordable Housing

A. The site is likely to deliver 11 or more dwellings (irrespective of being in a designated rural area or not). Affordable housing on site is obtained.

- B. The site is in a designated rural area, and is likely to deliver 6 or more dwellings. A financial contribution towards affordable housing is obtained.
 C. The site is unlikely to deliver affordable housing (either less than 11 dwellings is likely and the site is not in a designated rural area, or less than six dwellings is likely in a designated rural area).
 - (II) Site Proximity to Designated Landscape Features
- A. Site is likely to have potential to harm the special qualities of the designated landscapes of the YDNP or the AONB, and any harm cannot be mitigated against.

 B. The location of the site in the context of the settlement (i.e. north-west, central, south-east, etc.; this gives an indication of relative proximity to YDNP or AONB, whichever is the nearest).
 - (III) Site Proximity to Designated Natural Environment Features
- A. Site is likely to have potential to harm the special qualities of the designated landscapes of the SPA, SAC or Ramsar, and any harm cannot be mitigated against.

 B. The location of the site in the context of the settlement (i.e. north-west, central, south-east, etc.; this gives an indication of relative proximity to a SPA, SAC or Ramsar, whichever is the nearest).
 - (IV) Site Position in relation to Health & Safety Executive (HSE) Zone
- A. The site lies in the outer Health & Safety Executive zone, or not in an HSE zone.

 B. The site lies in the Health & Safety Executive middle zone.

 C. The site lies in the Health & Safety Executive inner zone.

Result: The site passes all four District Level Analyses, and it can be potentially a Preferred Site. Giggleswick is not to be allocated any Preferred Sites under the draft Local Plan, as the village was given a percentage allocation under the local plan's spatial strategy which it has reached with recent previous planning permissions obtained since this Local Plan process began in 2012. However, this site at Lord's Close is viewed as an exception in Giggleswick, as it is deemed to be related to the improvements of the playing pitch to the west of Raines Road which would add a wider community benefit in and beyond Giggleswick, in terms of high quality sports and recreation provision. This is hence to be a preferred site.

Narrative of Site Analysis

There is currently an outdoor sports facility on the site, and an alternative sports facility may be required elsewhere if development here was to be approved. There is a medium risk of surface water flooding on the site which would require a flood risk assessment. Development of the site would be likely to be have a low impact on biodiversity value. Giggleswick as a village is not allocated any proposed sites in the Local Plan. The village was given a percentage allocation under the plan's spatial strategy which it has reached with recent previous planning permissions obtained since this Local Plan process began in 2012. The site at Lord's Close is viewed as an exception in Giggleswick as it is deemed to be related to the improvements of the playing pitch to the west of Raines Road which would add a wider community benefit in and beyond Giggleswick.

Net Developable Area: 1.096 hectares (all of available SHLAA site).

Number of Dwellings Generated: 35 dwellings (1.096 hectares x 32 dwellings per hectare).

Expected Delivery Timeframe: One to five years from Local Plan adoption.

Development Principles:

- The site is a village centre site with good accessibility to key services and public transport. Proposals for development should therefore maximise the opportunities for future occupiers to walk or cycle to most key services rather than using a private vehicle;
- Ground work assessment will be required as part of the on-site works to investigate areas thought to be of archaeological significance;
- A Flood Risk Assessment is required, as a fluvial and/or surface water hazard has been identified within part of the site area. Proposals for development on this site should incorporate Sustainable Urban Drainage Systems (SUDS), unless this is not possible or feasible;

Settlement Name: Halton East

Site Number and Address: HA002; Land to the west of Moor Lane.

Stage 1: Settlement Level Analysis (Sustainability Appraisal)

	Sust	ainab	ility A	Appra	isal O	bject	tives															
Site reference,	1	2	3	4	5	6	7	8	9	10	11	12	13	14	15	16	17	18	19	20	Summary of Issues and	Mitigation and
name/address & area																					Recommendations	Recommendations
Halton East																						
HA002; Land to the west of Moor Lane; 0.067 ha.																					Stage 1: Site is not located in a settlement within the designated Spatial Strategy hierarchy of Craven.	N/A

Settlement Name: Halton East

Site Number and Address: HA003; Land at Bramham House Farm, Chapel Lane.

Stage 1: Settlement Level Analysis (Sustainability Appraisal)

	Sust	ainab	ility A	ppra	isal O	bject	ives															
Site reference, name/address & area	1	2	3	4	5	6	7	8	9	10	11	12	13	14	15	16	17	18	19	20	Summary of Issues and Recommendations	Mitigation and Recommendations
Halton East																						
HA003; Land at Bramham House Farm, Chapel Lane; 0.304 ha.																					Stage 1: Site is not located in a settlement within the designated Spatial Strategy hierarchy of Craven.	N/A

Settlement Name: Halton East

Site Number and Address: HA004; Land to south of Chapel Lane.

Stage 1: Settlement Level Analysis (Sustainability Appraisal)

	Sust	ainab	ility A	Appra	isal C	Object	tives															
Site reference,	1	2	3	4	5	6	7	8	9	10	11	12	13	14	15	16	17	18	19	20	Summary of Issues and	Mitigation and
name/address & area																					Recommendations	Recommendations
Halton East																						
HA004; Land to south of Chapel Lane; 0.259 ha.																					Stage 1: Site is not located in a settlement within the designated Spatial Strategy hierarchy of Craven.	N/A

Settlement Name: Halton East

Site Number and Address: HA005; Land to rear of White House, Chapel Lane.

Stage 1: Settlement Level Analysis (Sustainability Appraisal)

	Sust	ainab	ility A	Appra	isal C	bject	tives															
Site reference,	1	2	3	4	5	6	7	8	9	10	11	12	13	14	15	16	17	18	19	20	Summary of Issues and	Mitigation and
name/address & area																					Recommendations	Recommendations
Halton East																						
																					•	
HA005; Land to rear of White House, Chapel Lane; 0.347 ha.																					Stage 1: Site is not located in a settlement within the designated Spatial Strategy hierarchy of Craven.	N/A

Settlement Name: Halton East

Site Number and Address: HA006; Land on corner of Chapel Lane & Holme Lane.

Stage 1: Settlement Level Analysis (Sustainability Appraisal)

	Sust	ainab	ility A	ppra	isal C)bject	tives															
Site reference,	1	2	3	4	5	6	7	8	9	10	11	12	13	14	15	16	17	18	19	20	Summary of Issues and	Mitigation and
name/address & area																					Recommendations	Recommendatio
Halton East																						
																					Stage 1: Site is not located in a settlement within the	

Settlement Name: Halton East

Site Number and Address: HA007; Land to north of Chapel Lane.

Stage 1: Settlement Level Analysis (Sustainability Appraisal)

	Sust	ainab	ility A	Appra	isal C	Object	tives															
Site reference, name/address & area	1	2	3	4	5	6	7	8	9	10	11	12	13	14	15	16	17	18	19	20	Summary of Issues and Recommendations	Mitigation and Recommendations
Halton East																						
																						•
HA007; Land to north of Chapel Lane; 1.134 ha.																					Stage 1: Site is not located in a settlement within the designated Spatial Strategy hierarchy of Craven.	N/A

Settlement Name: Halton West

Site Number and Address: HW001; Lower Thornber.

Stage 1: Settlement Level Analysis (Sustainability Appraisal)

	Sust	ainab	ility A	Appra	isal C	bject	tives															
Site reference, name/address & area	1	2	3	4	5	6	7	8	9	10	11	12	13	14	15	16	17	18	19	20	Summary of Issues and Recommendations	Mitigation and Recommendations
Halton West																						
HW001; Lower Thornber; 0.133 ha.																					Stage 1: Site is not located in a settlement within the designated Spatial Strategy hierarchy of Craven.	N/A

Settlement Name: Halton West

Site Number and Address: HW002; New House.

Stage 1: Settlement Level Analysis (Sustainability Appraisal)

	Sust	ainab	ility A	Appra	isal C	bjec	tives															
Site reference,	1	2	3	4	5	6	7	8	9	10	11	12	13	14	15	16	17	18	19	20	Summary of Issues and	Mitigation and
name/address & area																					Recommendations	Recommendations
Halton West																						
											•		•							•	•	•
HW002; New House; 0.723 ha.																					Stage 1: Site is not located in a settlement within the designated Spatial Strategy hierarchy of Craven.	N/A

Settlement Name: Halton West

Site Number and Address: HW003; Middle Laithe.

Stage 1: Settlement Level Analysis (Sustainability Appraisal)

	Sust	ainab	ility A	Appra	isal C	bjec	tives															
Site reference,	1	2	3	4	5	6	7	8	9	10	11	12	13	14	15	16	17	18	19	20	Summary of Issues and	Mitigation and
name/address & area																					Recommendations	Recommendations
Halton West																						
	•	•									•		•								•	•
HW003; Middle Laithe; 0.093 ha.																					Stage 1: Site is not located in a settlement within the designated Spatial Strategy hierarchy of Craven.	N/A

Settlement Name: Halton West

Site Number and Address: HW004; Land adjacent to Church Cottages.

Stage 1: Settlement Level Analysis (Sustainability Appraisal)

Sustainability Appraisal Objectives																						
Site reference, name/address & area	1	2	3	4	5	6	7	8	9	10	11	12	13	14	15	16	17	18	19	20	Summary of Issues and Recommendations	Mitigation and Recommendations
Halton West																						
HW004; Land adjacent to Church Cottages; 0.055 ha.																					Stage 1: Site is not located in a settlement within the designated Spatial Strategy hierarchy of Crawen.	N/A

Settlement Name: Halton West

Site Number and Address: HW005; Old Laithe.

Stage 1: Settlement Level Analysis (Sustainability Appraisal)

	Sust	ainal	oility /	Appra	aisal (Objec	tives															
Site reference,	1	2	3	4	5	6	7	8	9	10	11	12	13	14	15	16	17	18	19	20	Summary of Issues and	Mitigation and
name/address & area																					Recommendations	Recommendations
Halton West																						
,	•																					
HW005; Old Laithe; 0.026 ha.																					Stage 1: Site is not located in a settlement within the designated Spatial Strategy hierarchy of Craven.	N/A

Settlement Name: Halton West

Site Number and Address: HW006; Low Field Laithe.

Stage 1: Settlement Level Analysis (Sustainability Appraisal)

	Sust	ainab	oility A	Appra	isal C	bjec	tives															
Site reference, name/address & area	1	2	3	4	5	6	7	8	9	10	11	12	13	14	15	16	17	18	19	20	Summary of Issues and Recommendations	Mitigation and Recommendations
Halton West																						
П	1	1	I	ı	I	1	1	I	I		ı						1	I	1	ı	T	
HW006; Low Field Laithe; 0.011 ha.																					Stage 1: Site is not located in a settlement within the designated Spatial Strategy hierarchy of Craven.	N/A

Settlement Name: Hellifield

Site Number and Address: HE005; Land to west of Gisburn Road – Black Horse.

Stage 1: Settlement Level Analysis (Sustainability Appraisal)

	Sust	ainab	ility /	Appra	isal C	Object	tives															
Site reference,	1	2	3	4	5	6	7	8	9	10	11	12	13	14	15	16	17	18	19	20	Summary of Issues and	Mitigation and
name/address & area																					Recommendations	Recommendations
Hellifield																						
HE005; Land to west of Gisburn Road - Black Horse Site; 0.259 ha.	:																			1	Level 1: The site does not contain at least 0.1 hectares of land in FRZ1.	

Result: Site does not move past a Level 1 acknowledgement, and the site is not suitable to undergo a Sustainability Analysis. The site has less than 0.1 hectares in Flood Risk Zone 1.

Settlement Name: Hellifield

Site Number and Address: HE012; Garage site off Park Crescent.

Stage 1: Settlement Level Analysis (Sustainability Appraisal)

	Sust	ainab	oility /	Appra	isal C	bject	tives															
Site reference,	1	2	3	4	5	6	7	8	9	10	11	12	13	14	15	16	17	18	19	20	Summary of Issues and	Mitigation and
name/address & area																					Recommendations	Recommendations
Hellifield																						
HE012; Garage site off Park Crescent; 0.007 ha.																					Level 1: The site is below 0.1 hectares in size and is not capable of accommodating at least 5 dwellings.	

Result: Site does not perform to an adequate standard in the Sustainability Analysis, and the site is not deemed sustainable in order to enter the **Pool of Sites** and the site is below 0.1 hectares in size and is not capable of accommodating at least five dwellings.

Settlement Name: Hellifield

Site Number and Address: HE001; Station Road.

Stage 1: Settlement Level Analysis (Sustainability Appraisal)



Result: Site does not perform to an adequate standard in the Sustainability Analysis, and the site is not deemed sustainable in order to enter the **Pool of Sites**. The site does not have an adopted road to County Highway standard.

Settlement Name: Hellifield

Site Number and Address: HE008; Between Gisburn Road and railway line.

Stage 1: Settlement Level Analysis (Sustainability Appraisal)

	Sust	ainab	ility A	Appra	isal O	bject	ives															
Site reference, name/address & area	1	2	3	4	5	6	7	8	9	10	11	12	13	14	15	16	17	18	19	20	Summary of Issues and Recommendations	Mitigation and Recommendations
HE008; Between Gisbum Road and railway line; 2.699 ha.	0	0	+	+	+	+	0	+		-	0	0	0	-	+	0	0	0	+	+	Level 2: Large sections of the site are under FRZ2 and FRZ3, with this section also shown in EA mapping as having a mix of low, medium to high surface water risk. It is difficult to establish any coherent areas for residential development free of flood risk. The surrounding character of this part of Hellifield has an increasingly rural character as one travels further south along Gisburn Road. Good road accesses are available.	

Result: Site does not perform to an adequate standard in the Sustainability Analysis, and the site is not deemed sustainable in order to enter the **Pool of Sites**. The site has the majority of its area under Flood Zone Risk 2 and 3, which is a determining impediment to selection.

Settlement Name: Hellifield

Site Number and Address: HE011; East of Thornfield Road, off Skipton Road.

Stage 1: Settlement Level Analysis (Sustainability Appraisal)

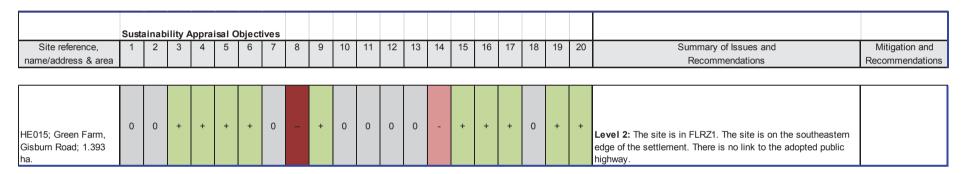
	Sust	ainal	oility /	Appra	isal C	bject	ives															
Site reference,	1	2	3	4	5	6	7	8	9	10	11	12	13	14	15	16	17	18	19	20	Summary of Issues and	Mitigation and
name/address & area																					Recommendations	Recommendations
HE011; East of Thomfield Road, off Skipton Road; 0.882 ha.	0	0	+	0	0	+	0		+	-	0	0	0	0	+	+	0	0	+	+	Level 2: Any potential access from this site would likely create quite hazardous conditions as the road adjacent to the site meets the A65 and Thornview Road at an often busy junction, which is already poorly respected by many motorists as witnessed on a site visit.	

Result: Site does not perform to an adequate standard in the Sustainability Analysis, and the site is not deemed sustainable in order to enter the **Pool of Sites**. The site has the majority of its area under Flood Zone Risk 2 and 3, which is a determining impediment to selection.

Settlement Name: Hellifield

Site Number and Address: HE015, Green Farm, Gisburn Road.

Stage 1: Settlement Level Analysis (Sustainability Appraisal)



Result: Site does not perform to an adequate standard in the Sustainability Analysis, and the site is not deemed sustainable in order to enter the **Pool of Sites**. The site has no link to the adopted public highway which is a determining impediment to selection.

Settlement Name: Hellifield

Site Number and Address: HE004; Land south of Park Avenue adjacent to railway line.

Stage 1: Settlement Level Analysis (Sustainability Appraisal)

	Sust	ainab	oility /	Appra	isal C	bject	ives																
Site reference,	1	2	3	4	5	6	7	8	9	10	11	12	13	14	15	16	17	18	19	2	0	Summary of Issues and	Mitigation and
name/address & area																						Recommendations	Recommendations
HE004; Land south of Park Avenue adjacent to railway line; 2.144 ha.	0	0	+	+	++	+	0	+	-	-	0	+	0	-	+	+	+	0	+		size is ava may area	wel 3 (Pass): The EA have designated areas throughout the e in FRZ2 and FRZ3, but sufficient land (greater than 0.1 ha) available in total, and a small residential development area y be accommodated. There is certainly attractive amenity a to create open green space on parts of the site affected by drisk.	2, 4, 5b

Result: Site performs satisfactorily in the Sustainability Analysis. The site is deemed sustainable in order to enter the **Pool of Sites** (with mitigation measures and recommendations). The site is a candidate for the Preferred Sites list for Hellifield, subject to Stage 2 analysis below, and also a possible comparison of the site's merits with other sustainable sites in Hellifield if a surplus of sites exists, and finally if a continuing requirement for sites exists in Hellifield.

Stage 2: District Level Analysis

(I) Viability of Affordable Housing Provision

A.	The site is likely to deliver 11 or more dwellings (irrespective of being in a designated rural area or not). Affordable housing on site is	Yes
	obtained.	1
В.	The site is in a designated rural area, and is likely to deliver 6 or more dwellings. A financial contribution towards affordable housing is	

obtained.	
C. The site is unlikely to deliver affordable housing (either less than 11 dwellings is likely and the site is not in a designated rural area, or	
less than six dwellings is likely in a designated rural area).	

(II) Site Proximity to Designated Landscape Features

A	A. Site is likely to have potential to harm the special qualities of the designated landscapes of the YDNP or the AONB, and any harm	No
	cannot be mitigated against.	
E	3. The location of the site in the context of the settlement (i.e. north-west, central, south-east, etc.; this gives an indication of relative	South
	proximity to YDNP or AONB, whichever is the nearest).	

(III) Site Proximity to Designated Natural Environment Features

	Site is likely to have potential to harm the special qualities of the designated landscapes of the SPA, SAC or Ramsar, and any harm	No	
	cannot be mitigated against.		
В.	The location of the site in the context of the settlement (i.e. north-west, central, south-east, etc.; this gives an indication of relative	South	
	proximity to a SPA, SAC or Ramsar, whichever is the nearest).		

(IV) Site Position in relation to Health & Safety Executive (HSE) Zone

A. The site lies in the outer Health & Safety Executive zone, or not in an HSE zone.	Yes
B. The site lies in the Health & Safety Executive middle zone.	
C. The site lies in the Health & Safety Executive inner zone.	

Result: The site passes all four District Level Analyses. However, the site is not considered as a Preferred Site because no more sites are required in Hellifield due to the amount of previous allocations and planning permissions since 2012.

Settlement Name: Hellifield

Site Number and Address: HE007; South of Sunningdale House and Hellifield House

Stage 1: Settlement Level Analysis (Sustainability Appraisal)

	Susta	ainab	ility /	Appra	isal C	bject	ives															
Site reference,	1	2	3	4	5	6	7	8	9	10	11	12	13	14	15	16	17	18	19	20	Summary of Issues and	Mitigation and
name/address & area																					Recommendations	Recommendations
HE007; South of Sunningdale House and Hellifield House; 1.225 ha.	0	0	+	+	+	+	0	+	+	0	0	0	0	-	+	+	+	0	+	+	Level 3 (Pass): The majority of the size is in FLRZ1, and there is a low to medium risk of surface water flooding in some parts on the site. The site can offer residential development close to the town centre and its services. Approved planning applications in the north and northeast (42/2009/10088, 42/2011/11691 & 42/2015/16308) have slightly reduced the original site area.	2 5h

Result: Site performs satisfactorily in the Sustainability Analysis. The site is deemed sustainable in order to enter the **Pool of Sites** (with mitigation measures and recommendations). The site is a candidate for the Preferred Sites list for Hellifield, subject to Stage 2 analysis below, and also a possible comparison of the site's merits with other sustainable sites in Hellifield if a surplus of sites exists, and finally if a continuing requirement for sites exists in Hellifield.

Stage 2: District Level Analysis

(I) Viability of Affordable Housing Provision

ſ	A. The site is likely to deliver 11 or more dwellings (irrespective of being in a designated rural area or not). Affordable housing on site is	Yes
	obtained.	
ſ	B. The site is in a designated rural area, and is likely to deliver 6 or more dwellings. A financial contribution towards affordable housing is	

obtained.	
C. The site is unlikely to deliver affordable housing (either less than 11 dwellings is likely and the site is not in a designated rural area, or	
less than six dwellings is likely in a designated rural area).	

(II) Site Proximity to Designated Landscape Features

A.	. Site is likely to have potential to harm the special qualities of the designated landscapes of the YDNP or the AONB, and any harm cannot be mitigated against.	No
В.	The location of the site in the context of the settlement (i.e. north-west, central, south-east, etc.; this gives an indication of relative proximity to YDNP or AONB, whichever is the nearest).	South-east

(III) Site Proximity to Designated Natural Environment Features

A.	Site is likely to have potential to harm the special qualities of the designated landscapes of the SPA, SAC or Ramsar, and any harm cannot be mitigated against.	No
В.	The location of the site in the context of the settlement (i.e. north-west, central, south-east, etc.; this gives an indication of relative	South-east
	proximity to a SPA, SAC or Ramsar, whichever is the nearest).	

(IV) Site Position in relation to Health & Safety Executive (HSE) Zone

A. The site lies in the outer Health & Safety Executive zone, or not in an HSE zone.	Yes
B. The site lies in the Health & Safety Executive middle zone.	
C. The site lies in the Health & Safety Executive inner zone.	

Result: The site passes all four District Level Analyses. However, the site is not considered as a Preferred Site because no more sites are required in Hellifield due to the amount of previous allocations and planning permissions since 2012.

Settlement Name: Hellifield

Site Number and Address: HE009; Land south of Townson Tractors, off Kendal Road.

Stage 1: Settlement Level Analysis (Sustainability Appraisal)

	Sust	ainab	ility A	Appra	isal O	bject	ives															
Site reference,	1	2	3	4	5	6	7	8	9	10	11	12	13	14	15	16	17	18	19	20	Summary of Issues and	Mitigation and
name/address & area																					Recommendations	Recommendations
HE009; Land south of Townson Tractors, off Kendal Road; 1.887 ha.	0	0	+	+	-	+	0	+	+	-	0	0	0	-	+	+	0	0	+	+	Level 3 (Pass): The site has already a good access road in place. The majority of the site is in FRZ1 and there is a low risk of surface water flooding within the site.	5b

Result: Site performs satisfactorily in the Sustainability Analysis. The site is deemed sustainable in order to enter the **Pool of Sites** (with mitigation measures and recommendations). The site is a candidate for the Preferred Sites list for Hellifield, subject to Stage 2 analysis below, and also a possible comparison of the site's merits with other sustainable sites in Hellifield if a surplus of sites exists, and finally if a continuing requirement for sites exists in Hellifield.

Stage 2: District Level Analysis

(I) Viability of Affordable Housing Provision

A.	The site is likely to deliver 11 or more dwellings (irrespective of being in a designated rural area or not). Affordable housing on site is	Yes	
	obtained.		
В.	The site is in a designated rural area, and is likely to deliver 6 or more dwellings. A financial contribution towards affordable housing is		
	obtained.		

- C. The site is unlikely to deliver affordable housing (either less than 11 dwellings is likely and the site is not in a designated rural area, or less than six dwellings is likely in a designated rural area).
- (II) Site Proximity to Designated Landscape Features
- A. Site is likely to have potential to harm the special qualities of the designated landscapes of the YDNP or the AONB, and any harm cannot be mitigated against.

 B. The location of the site in the context of the settlement (i.e. north-west, central, south-east, etc.; this gives an indication of relative proximity to YDNP or AONB, whichever is the nearest).
 - (III) Site Proximity to Designated Natural Environment Features
- A. Site is likely to have potential to harm the special qualities of the designated landscapes of the SPA, SAC or Ramsar, and any harm cannot be mitigated against.

 B. The location of the site in the context of the settlement (i.e. north-west, central, south-east, etc.; this gives an indication of relative proximity to a SPA, SAC or Ramsar, whichever is the nearest).
 - (IV) Site Position in relation to Health & Safety Executive (HSE) Zone

A. The site lies in the outer Health & Safety Executive zone, or not in an HSE zone.	Yes
B. The site lies in the Health & Safety Executive middle zone.	
C. The site lies in the Health & Safety Executive inner zone.	

Result: The site passes all four District Level Analyses. However, the site is not considered as a Preferred Site because no more sites are required in Hellifield due to the amount of previous allocations and planning permissions since 2012.

Settlement Name: Hellifield

Site Number and Address: HE013; Land south of Skipton Road.

Stage 1: Settlement Level Analysis (Sustainability Appraisal)

	Susta	ainab	ility A	Appra	isal C	Object	ives															
Site reference,	1	2	3	4	5	6	7	8	9	10	11	12	13	14	15	16	17	18	19	20	, , , , , , , , , , , , , , , , , , , ,	Mitigation and
name/address & area																					Recommendations	Recommendations
HE013; Land south of Skipton Road; 2.845 ha.	0	0	+	+	+	+	0	+	+	-	-	-	0	-	+	+	0	0	+	+	Level 3 (Pass): Sub-division of this site would be necessary to accommodate residential development, with a setback of the development from the church to the western site boundary. The site is on a prominent location adjacent to the A65 approaching the town from the east.	5a, 5b, 9

Result: Site performs satisfactorily in the Sustainability Analysis. The site is deemed sustainable in order to enter the **Pool of Sites** (with mitigation measures and recommendations). The site is a candidate for the Preferred Sites list for Hellifield, subject to Stage 2 analysis below, and also a possible comparison of the site's merits with other sustainable sites in Hellifield if a surplus of sites exists, and finally if a continuing requirement for sites exists in Hellifield.

Stage 2: District Level Analysis

(I) Viability of Affordable Housing Provision

A.	The site is likely to deliver 11 or more dwellings (irrespective of being in a designated rural area or not). Affordable housing on site is obtained.	Yes
B.	The site is in a designated rural area, and is likely to deliver 6 or more dwellings. A financial contribution towards affordable housing is	
	obtained.	

- C. The site is unlikely to deliver affordable housing (either less than 11 dwellings is likely and the site is not in a designated rural area, or less than six dwellings is likely in a designated rural area).
- (II) Site Proximity to Designated Landscape Features
- A. Site is likely to have potential to harm the special qualities of the designated landscapes of the YDNP or the AONB, and any harm cannot be mitigated against.

 B. The location of the site in the context of the settlement (i.e. north-west, central, south-east, etc.; this gives an indication of relative proximity to YDNP or AONB, whichever is the nearest).
 - (III) Site Proximity to Designated Natural Environment Features
- A. Site is likely to have potential to harm the special qualities of the designated landscapes of the SPA, SAC or Ramsar, and any harm cannot be mitigated against.

 B. The location of the site in the context of the settlement (i.e. north-west, central, south-east, etc.; this gives an indication of relative proximity to a SPA, SAC or Ramsar, whichever is the nearest).
 - (IV) Site Position in relation to Health & Safety Executive (HSE) Zone
- A. The site lies in the outer Health & Safety Executive zone, or not in an HSE zone.

 B. The site lies in the Health & Safety Executive middle zone.

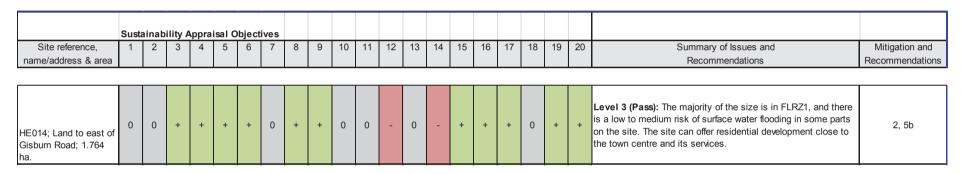
 C. The site lies in the Health & Safety Executive inner zone.

Result: The site passes all four District Level Analyses. However, the site is not considered as a Preferred Site because no more sites are required in Hellifield due to the amount of previous allocations and planning permissions since 2012.

Settlement Name: Hellifield

Site Number and Address: HE014; Land to east of Gisburn Road.

Stage 1: Settlement Level Analysis (Sustainability Appraisal)



Result: Site performs satisfactorily in the Sustainability Analysis. The site is deemed sustainable in order to enter the **Pool of Sites** (with mitigation measures and recommendations). The site is a candidate for the Preferred Sites list for Hellifield, subject to Stage 2 analysis below, and also a possible comparison of the site's merits with other sustainable sites in Hellifield if a surplus of sites exists, and finally if a continuing requirement for sites exists in Hellifield.

Stage 2: District Level Analysis

(I) Viability of Affordable Housing Provision

	A.	The site is likely to deliver 11 or more dwellings (irrespective of being in a designated rural area or not). Affordable housing on site is obtained.	Yes
ľ	В.	The site is in a designated rural area, and is likely to deliver 6 or more dwellings. A financial contribution towards affordable housing is	

obtained.	
C. The site is unlikely to deliver affordable housing (either less than 11 dwellings is likely and the site is not in a designated rural area, or	
less than six dwellings is likely in a designated rural area).	

(II) Site Proximity to Designated Landscape Features

ely to have potential to harm the special qualities of the designated landscapes of the YDNP or the AONB, and any harm mitigated against.	No
on of the site in the context of the settlement (i.e. north-west, central, south-east, etc.; this gives an indication of relative to YDNP or AONB, whichever is the nearest).	South-east

(III) Site Proximity to Designated Natural Environment Features

A.	Site is likely to have potential to harm the special qualities of the designated landscapes of the SPA, SAC or Ramsar, and any harm cannot be mitigated against.	No
В.	The location of the site in the context of the settlement (i.e. north-west, central, south-east, etc.; this gives an indication of relative	South-east
	proximity to a SPA, SAC or Ramsar, whichever is the nearest).	

(IV) Site Position in relation to Health & Safety Executive (HSE) Zone

A. The site lies in the outer Health & Safety Executive zone, or not in an HSE zone.	Yes
B. The site lies in the Health & Safety Executive middle zone.	
C. The site lies in the Health & Safety Executive inner zone.	

Result: The site passes all four District Level Analyses. However, the site is not considered as a Preferred Site because no more sites are required in Hellifield due to the amount of previous allocations and planning permissions since 2012.

Settlement Name: Langcliffe

Site Number and Address: LA001; Land adjacent to Lodge Farm.

Stage 1: Settlement Level Analysis (Sustainability Appraisal)

	Sust	ainab	ility A	Appra	isal C	bject	tives															
Site reference,	1	2	3	4	5	6	7	8	9	10	11	12	13	14	15	16	17	18	19	20	Summary of Issues and	Mitigation and
name/address & area																					Recommendations	Recommendations
Langcliffe																						
LA001; Land adjacent to Lodge Farm; 0.392 ha.																					Stage 1: Site is not located in a settlement within the designated Spatial Strategy hierarchy of Craven.	N/A

Settlement Name: Langcliffe

Site Number and Address: LA003; Land to the west of Langcliffe village.

Stage 1: Settlement Level Analysis (Sustainability Appraisal)

	Sust	ainab	oility /	Appra	isal C	bject	tives															
Site reference,	1	2	3	4	5	6	7	8	9	10	11	12	13	14	15	16	17	18	19	20	Summary of Issues and	Mitigation and
name/address & area																					Recommendations	Recommendations
Langcliffe																						
LA003; Land to the west of Langcliffe village; 1.84 ha.																					Stage 1: Site is not located in a settlement within the designated Spatial Strategy hierarchy of Craven.	N/A

Settlement Name:

Site Number and Address:

Stage 1: Settlement Level Analysis (Sustainability Appraisal)

	Susta	ainab	ility A	Appra	isal C	Object	tives															
Site reference,	1	2	3	4	5	6	7	8	9	10	11	12	13	14	15	16	17	18	19	20	Summary of Issues and	Mitigation and
name/address & area																					Recommendations	Recommendations

Result: Site does not move past a Level 1 acknowledgement, and the site is not suitable to undergo a Sustainability Analysis [Describe main constraint].

Examples:

The site has less than 0.1 hectares in Flood Risk Zone 1.

The site is judged to be located at an inappropriate distance from the built up area of the settlement in the Spatial Strategy.

The site has an overall site size less than 0.1 hectares, and/or cannot accommodate five or more dwellings.

The site has planning permission.

The site is in or near a settlement not designated in the Spatial Strategy.

Result: Site does not move past a Level 1 acknowledgement, and the site is not suitable to undergo a Sustainability Analysis [Describe main constraint].

Examples:

The site has less than 0.1 hectares in Flood Risk Zone 1.

Settlement Name: Langcliffe

Site Number and Address: LA003; Land to the west of Langcliffe village.

Stage 1: Settlement Level Analysis (Sustainability Appraisal)

	Sust	ainab	ility A	Appra	isal C	Object	tives															
Site reference,	1	2	3	4	5	6	7	8	9	10	11	12	13	14	15	16	17	18	19	20	Summary of Issues and	Mitigation and
name/address & area																					Recommendations	Recommendation
Langcliffe																						
									-							-						·
_A003; Land to the																					Stage 1: Site is not located in a settlement within the designated Spatial Strategy hierarchy of Craven.	N/A

Settlement Name:

Site Number and Address:

Stage 1: Settlement Level Analysis (Sustainability Appraisal)

	Susta	ainab	ility A	Appra	isal C	Objec	tives															
Site reference,	1	2	3	4	5	6	7	8	9	10	11	12	13	14	15	16	17	18	19	20	Summary of Issues and	Mitigation and
name/address & area																					Recommendations	Recommendations

Result: Site does not move past a Level 1 acknowledgement, and the site is not suitable to undergo a Sustainability Analysis [Describe main constraint].

Examples:

The site has less than 0.1 hectares in Flood Risk Zone 1.

The site is judged to be located at an inappropriate distance from the built up area of the settlement in the Spatial Strategy.

The site has an overall site size less than 0.1 hectares, and/or cannot accommodate five or more dwellings.

The site has planning permission.

The site is in or near a settlement not designated in the Spatial Strategy.

Result: Site does not move past a Level 1 acknowledgement, and the site is not suitable to undergo a Sustainability Analysis [Describe main constraint].

Examples:

The site has less than 0.1 hectares in Flood Risk Zone 1.

Settlement Name: Langcliffe

Site Number and Address: LA004; Land west of Barrel Sykes.

Stage 1: Settlement Level Analysis (Sustainability Appraisal)

	Sus	staina	bility	Appr	aisal	Obje	ctives															
Site reference, name/address & area	1	2	3	4	5	6	7	8	9	10	11	12	13	14	15	16	17	18	19	20	Summary of Issues and Recommendations	Mitigation and Recommendations
Langcliffe																						
LA004; Land to the west of Barrel Sykes; 2.014 ha.	0	0	0	0	0	+	0	+	++	0	-		++	-	+	0	0	0	+	+	Level 3 (Pass): Site is not located in a settlement within the designated Spatial Strategy hierarchy of Craven, however it is adjacent to Settle which is in tier 2 of the Spatial Strategy. The site is in FRZ1. The site is in reasonable proximity to the town centre to enable access to services and facilitiies. There are suitable access points. Development is likely to have a low impact on biodiversity value.	3, 5a, 7, 9

Result: Site performs satisfactorily in the Sustainability Analysis. The site is deemed sustainable in order to enter the **Pool of Sites** (with mitigation measures and recommendations). The site is a candidate for the Preferred Sites list for Settle, subject to Stage 2 analysis below, and also a possible comparison of the site's merits with other sustainable sites in Settle if a surplus of sites exists.

Stage 2: District Level Analysis

(I) Viability of Affordable Housing Provision

A. The site is likely to deliver 11 or more dwellings (irrespective of being in a designated rural area or not). Affordable housing on site is Yes

	obtained.	
В.	The site is in a designated rural area, and is likely to deliver 6 or more dwellings. A financial contribution towards affordable housing is	
	obtained.	
C.	The site is unlikely to deliver affordable housing (either less than 11 dwellings is likely and the site is not in a designated rural area, or	
	less than six dwellings is likely in a designated rural area).	

(II) Site Proximity to Designated Landscape Features

A. Site is likely to have potential to harm the special qualities o cannot be mitigated against.	of the designated landscapes of the YDNP or the AONB, and any harm	No
B. The location of the site in the context of the settlement (i.e. no proximity to YDNP or AONB, whichever is the nearest).	orth-west, central, south-east, etc.; this gives an indication of relative	North

(III) Site Proximity to Designated Natural Environment Features

A. Site is likely to have potential to harm the special qualities of the designated landscapes of the SPA, SAC or Ramsar, and any cannot be mitigated against.	harm	No
B. The location of the site in the context of the settlement (i.e. north-west, central, south-east, etc.; this gives an indication of relative proximity to a SPA, SAC or Ramsar, whichever is the nearest).	e	North

(IV) Site Position in relation to Health & Safety Executive (HSE) Zone

A. The site lies in the outer Health & Safety Executive zone, or not in an HSE zone.	Yes
B. The site lies in the Health & Safety Executive middle zone.	
C. The site lies in the Health & Safety Executive inner zone.	

Result: The site passes all four District Level Analyses. After a comparison with other Pool of Site options in Settle, the site is considered suitable as one of the **Preferred Sites** in this settlement.

Narrative of Site Analysis

Site LA004 has numerous positive aspects which have determined the site's selection as a Preferred Site. The site is situated directly to the north of the town's built up area, which allows easy access to the town's services, and hence improving connectivity and reducing the need for travel. The site has an existing, safe access with good sightlines available. The site also performs satisfactorily regarding the District level analysis.

The site has been identified in the Settle Carlisle Conservation Area appraisal as having an impact on the conservation area to the east. As urban form is not wholly alien to this railway conservation area, the development of the site would not have a huge adverse impact on this heritage asset. The site is also in close proximity to the grade II listed Watershed Mill to the west, which should be afforded protection by keeping development to the south of mill chimney so as to retain an open countryside aspect across from these important heritage assets. As such the southern section of the site area submitted to the SHLAA database can be utilised.

Net Developable Area: 0.56 hectares (southern section of available SHLAA site).

Number of Dwellings Generated: 18 dwellings (0.56 hectares x 32 dwellings per hectare).

Development Principles:

- The site is a greenfield site in a prominent location on the edge of Settle. Development proposals for this site will incorporate biodiversity and landscape mitigation(s);
- There is a requirement for a Biodiversity Appraisal to assess the existing ecological conditions on the site. This is to be accompanied by a standardised Biodiversity Mitigation Plan (BMP) which must cover matters of both habitat and protected species, with the aim that negative effects on biodiversity are avoided or suitably offset, and enhancement effects are implemented.
- Siting and design of development on the site will conserve the significance of the heritage assets (Settle Carlisle Railway Conservation Area and Watershed Mill, Chimney and Shed Mill Cottages) adjacent to the site and their settings. Proposals will retain the views across this site from the Settle Carlisle Conservation Area towards Watershed Mill;
- As the site is in a prominent location, development proposals will be carefully and sensitively designed to minimise visual impact on the character and appearance of the area, and include measures to minimise impacts on air quality, noise and light pollution. Dwelling heights will be restricted to

- two storeys to protect views from the Settle Carlisle Railway Conservation Area towards Watershed Mill. Dwellings on the western boundary will be front-facing, but set back from Langcliffe Road to ensure an attractive entrance to this northern part of the town;
- The existing dry stone boundary walls will be retained. A new dry stone boundary wall will be created east to west across the northern boundary of the site to enclose the field to the north of the site opposite Watershed Mill and to help establish a definitive new urban edge to the town;
- A Flood Risk Assessment is required. Proposals for development on this site will incorporate Sustainable Urban Drainage Systems (SUDS), unless this is not possible or feasible;
- Access to the site is to be gained from Barrel Sykes;
- Development proposals for this site must accord with local plan policies H2, INF3 and INF6 (which set out requirements for contributions towards affordable housing, education provision and sport, open space and recreation facilities) and all other relevant local plan policies.

Settlement Name: Lothersdale

Site Number and Address: LD002; Land to the south of the Fold.

Stage 1: Settlement Level Analysis (Sustainability Appraisal)

	Sust	ainab	ility A	Appra	isal C	bject	tives															
Site reference,	1	2	3	4	5	6	7	8	9	10	11	12	13	14	15	16	17	18	19	20	Summary of Issues and	Mitigation and
name/address & area																					Recommendations	Recommendations
Lothersdale																						
LD002; Land to the south of the Fold; 8.504 ha.																					Stage 1: Site is not located in a settlement within the designated Spatial Strategy hierarchy of Craven.	N/A

Settlement Name: Lothersdale

Site Number and Address: LD003; OS Field 0008, between Rook Street and Low Lane.

Stage 1: Settlement Level Analysis (Sustainability Appraisal)

	Sust	ainab	ility A	ppra	isal C)bject	tives															
Site reference,	1	2	3	4	5	6	7	8	9	10	11	12	13	14	15	16	17	18	19	20	Summary of Issues and	Mitigation and
name/address & area																					Recommendations	Recommendation
Lothersdale																						
LD003; OS Field 0008, between Rook Street and Low Lane; 0.74 ha.																					Stage 1: Site is not located in a settlement within the designated Spatial Strategy hierarchy of Craven.	N/A

Settlement Name: Lothersdale

Site Number and Address: LD004; Land adjacent to Stone Court.

Stage 1: Settlement Level Analysis (Sustainability Appraisal)

	Sust	ainab	oility A	Appra	isal C	bject	tives															
Site reference,	1	2	3	4	5	6	7	8	9	10	11	12	13	14	15	16	17	18	19	20	Summary of Issues and	Mitigation and
name/address & area																					Recommendations	Recommendations
Lothersdale																						
	•											•									•	•
LD004; Land adjacent to Stone Court; 0.135 ha.																					Stage 1: Site is not located in a settlement within the designated Spatial Strategy hierarchy of Craven.	N/A

Settlement Name: Lothersdale

Site Number and Address: LD005; Land at Brow Garage, north of Rook Street.

Stage 1: Settlement Level Analysis (Sustainability Appraisal)

	Sust	ainab	ility A	Appra	isal C) bject	tives															
Site reference,	1	2	3	4	5	6	7	8	9	10	11	12	13	14	15	16	17	18	19	20	Summary of Issues and	Mitigation and
name/address & area																					Recommendations	Recommendations
Lothersdale																						
																					•	•
LD005; Land at Brow Garage, north of Rook Street; 0.135 ha.																					Stage 1: Site is not located in a settlement within the designated Spatial Strategy hierarchy of Craven.	N/A

Settlement Name: Lothersdale

Site Number and Address: LD006; Land to the south of Rook Street.

Stage 1: Settlement Level Analysis (Sustainability Appraisal)

	Sust	ainab	ility /	Appra	isal C	bject	tives															
Site reference,	1	2	3	4	5	6	7	8	9	10	11	12	13	14	15	16	17	18	19	20	Summary of Issues and	Mitigation and
name/address & area																					Recommendations	Recommendations
Lothersdale																						
					•	•												•	•		•	•
LD006; Land to the south of Rook Street; 0.199 ha.																					Stage 1: Site is not located in a settlement within the designated Spatial Strategy hierarchy of Craven.	N/A

Settlement Name: Lothersdale

Site Number and Address: LD007; Land adjacent to New Lane/Quarry Lane, southwest of West Fold.

Stage 1: Settlement Level Analysis (Sustainability Appraisal)

	Sust	ainab	ility A	Appra	isal C	Object	tives															
Site reference,	1	2	3	4	5	6	7	8	9	10	11	12	13	14	15	16	17	18	19	20	Summary of Issues and	Mitigation and
name/address & area																					Recommendations	Recommendations
Lothersdale																						
LD007; Land adjacent to New Lane/Quarry Lane, southwest of West Fold; 2.377 ha.																					Stage 1: Site is not located in a settlement within the designated Spatial Strategy hierarchy of Craven.	N/A

Settlement Name: Sutton in Craven

Site Number and Address: Works and land at Low Fold, Manor Way

Stage 1: Settlement Level Analysis (Sustainability Appraisal)

	Sust	ainab	ility A	Appra	isal C	bject	ives															
Site reference,	1	2	3	4	5	6	7	8	9	10	11	12	13	14	15	16	17	18	19	20	Summary of Issues and	Mitigation and
name/address & area																					Recommendations	Recommendations
SC030; Works and land at Low Fold, Manor Way; 0.348 ha.																					Level 1: Planning permission for demolition of premises and erection of 10 dwellings. Approved July 2015 (66/2015/15475).	

Result: Site does not move past a Level 1 acknowledgement, and the site is not suitable to undergo a Sustainability Analysis. The site has planning permission.

Settlement Name: Sutton in Craven

Site Number and Address: East of Holme Lane and north of Holme Beck

Stage 1: Settlement Level Analysis (Sustainability Appraisal)

	Sust	ainab	ility /	Appra	isal C	Object	tives															
Site reference,	1	2	3	4	5	6	7	8	9	10	11	12	13	14	15	16	17	18	19	20	Summary of Issues and	Mitigation and
name/address & area																					Recommendations	Recommendations
SC041; East of Holme Lane and north of Holme Beck; 4.151ha.																					Level 1: The site has an initial disadvantage because it contains less than 0.1 hectares of land that is at the lowest risk of flooding (flood zone 1). The site is recommended for green wedge designation.	

Result: Site does not move past a Level 1 acknowledgement, and the site is not suitable to undergo a Sustainability Analysis as the site has less than 0.1 hectares in Flood Risk Zone 1.

Settlement Name: Sutton in Craven

Site Number and Address: West of Holme Lane and north of Holme Beck

Stage 1: Settlement Level Analysis (Sustainability Appraisal)

	Susta	ainab	oility A	Appra	isal C	Object	ives															
Site reference,	1	2	3	4	5	6	7	8	9	10	11	12	13	14	15	16	17	18	19	20	Summary of Issues and	Mitigation and
name/address & area																					Recommendations	Recommendations
SC042; West of Holme Lane and north of Holme Beck; 0.89 ha.																					Level 1: The site contains less than 0.1 hectares of land that is at the lowest risk of flooding (flood zone 1). The site is recommended for green wedge designation.	

Result: Site does not move past a Level 1 acknowledgement, and the site is not suitable to undergo a Sustainability Analysis as the site has less than 0.1 hectares in Flood Risk Zone 1.

Settlement Name: Sutton in Craven

Site Number and Address:

Stage 1: Settlement Level Analysis (Sustainability Appraisal)

	Sust	ainab	oility /	Appra	isal C	Object	tives															
Site reference,	1	2	3	4	5	6	7	8	9	10	11	12	13	14	15	16	17	18	19	20	Summary of Issues and	Mitigation and
name/address & area																					Recommendations	Recommendations
SC050; Land north of Holme Beck and south of existing school; 2.29 ha.	l																				Level 1: The site contains less than 0.1 hectares of land that is at the lowest risk of flooding (flood zone 1). The site is recommended for green wedge designation.	

Result: Site does not move past a Level 1 acknowledgement, and the site is not suitable to undergo a Sustainability Analysis as the site has less than 0.1 hectares in Flood Risk Zone 1.

Settlement Name: Sutton In Craven

Site Number and Address: Land at Little Croft, West Lane

Stage 1: Settlement Level Analysis (Sustainability Appraisal)

	Susta	ainab	oility .	Appra	isal (Object	ives															
Site reference,	1	2	3	4	5	6	7	8	9	10	11	12	13	14	15	16	17	18	19	20	Summary of Issues and	Mitigation and
name/address & area																					Recommendations	Recommendations
SC057; Land at Little Croft, West Lane; 0.537 ha.																					Level 1: Planning Permission - Site has outline planning permission for the construction of 10 dwellings. Permitted July 2013(66/2013/13537). Reserved matters approved July 2014 (66/2014/14652).	

Result: Site does not move past a Level 1 acknowledgement, and the site is not suitable to undergo a Sustainability Analysis. The site has planning permission.

Settlement Name: Sutton in Craven

Site Number and Address: Land between 11 and 13 Harper Grove

Stage 1: Settlement Level Analysis (Sustainability Appraisal)

	Sust	ainab	oility A	Appra	isal C	Object	ives															
Site reference,	1	2	3	4	5	6	7	8	9	10	11	12	13	14	15	16	17	18	19	20	Summary of Issues and	Mitigation and
name/address & area																					Recommendations	Recommendations
SC073; Land between 11 and 13 Harper Grove; 0.076ha.																					Level 1: The site is less than 0.1 hectares in size and is incapable of accommodating at least 5 dwellings.	

Result: Site does not move past a Level 1 acknowledgement, and the site is not suitable to undergo a Sustainability Analysis. The site has an overall site size less than 0.1 hectares, and/or cannot accommodate five or more dwellings.

Settlement Name: Sutton in Craven

Site Number and Address: 16-18 Albert Street

Stage 1: Settlement Level Analysis (Sustainability Appraisal)

	Sust	ainab	oility /	Appra	isal C	Object	ives															
Site reference,	1	2	3	4	5	6	7	8	9	10	11	12	13	14	15	16	17	18	19	20	Summary of Issues and	Mitigation and
name/address & area																					Recommendations	Recommendations
SC076; 16-18 Albert Street; 0.021ha.																					Level 1: The site is less than 0.1 hectares in size and is incapable of accommodating at least 5 dwellings.	

Result: Site does not move past a Level 1 acknowledgement, and the site is not suitable to undergo a Sustainability Analysis. The site has an overall site size less than 0.1 hectares, and/or cannot accommodate five or more dwellings.

Settlement Name: Sutton in Craven

Site Number and Address: Land at High Beeches

Stage 1: Settlement Level Analysis (Sustainability Appraisal)

	Susta	ainab	oility /	Appra	isal C	bject	ives															
Site reference, name/address & area	1	2	3	4	5	6	7	8	9	10	11	12	13	14	15	16	17	18	19	20	Summary of Issues and Recommendations	Mitigation and Recommendations
SC077; Land at High Beeches; 0.0997 ha.																					Level 1: The site is not located within, adjoining or adjacent to a principal town, key service centre, local service centre or service village identified in the local plan settlement hierarchy and is less than 0.1 hectares in size and is incapable of accommodating at least 5 dwellings.	

Result: Site does not move past a Level 1 acknowledgement, and the site is not suitable to undergo a Sustainability Analysis. The site is not located within, adjoining or adjacent to the settlement of Sutton and has an overall site size less than 0.1 hectares, and/or cannot accommodate five or more dwellings.

Settlement Name: Sutton in Craven

Site Number and Address:

Stage 1: Settlement Level Analysis (Sustainability Appraisal)

	Sust	ainat	oility A	Appra	isal C	Object	ives															
Site reference,	1	2	3	4	5	6	7	8	9	10	11	12	13	14	15	16	17	18	19	20	Summary of Issues and	Mitigation and
name/address & area																					Recommendations	Recommendations
SC079; The Balgray, West Lane; 0.382ha.																					Level 1: Planning permission Site has planning permission for the construction of 2 detached dwellings Permitted February 2016 (66/2015/16510).	

Result: Site does not move past a Level 1 acknowledgement, and the site is not suitable to undergo a Sustainability Analysis. The site has planning permission.

Settlement Name: Sutton in Craven

Site Number and Address:

Stage 1: Settlement Level Analysis (Sustainability Appraisal)

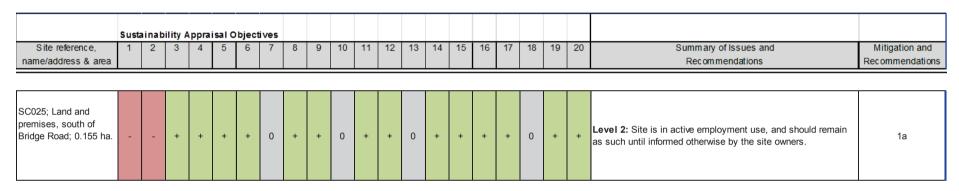
	Susta	ainab	ility A	Appra	isal (Object	ives															
Site reference,	1	2	3	4	5	6	7	8	9	10	11	12	13	14	15	16	17	18	19	20	Summary of Issues and	Mitigation and
name/address & area																					Recommendations	Recommendations
SC084; Land formerly occupied by Yeadon House, Croft Hill; 0.313 ha.																					Level 1: The site contains less than 0.1 hectares of land that is at the lowest risk of flooding (flood zone 1).	

Result: Site does not move past a Level 1 acknowledgement, and the site is not suitable to undergo a Sustainability Analysis as the site has less than 0.1 hectares in Flood Risk Zone 1.

Settlement Name: Sutton in Craven

Site Number and Address: SC025; Land and premises, south of Bridge Road

Stage 1: Settlement Level Analysis (Sustainability Appraisal)

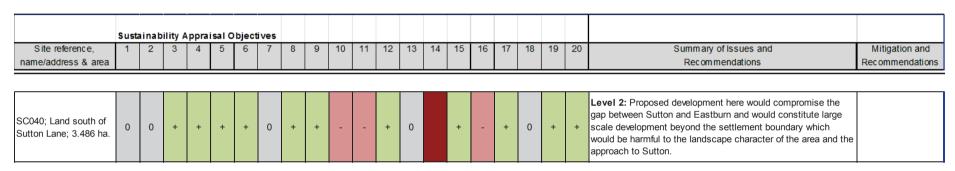


Result: Site does not perform to an adequate standard in the Sustainability Analysis, and the site is not deemed sustainable in order to enter the **Pool of Sites**. The site is in active employment use and should remain as such until informed otherwise by site owners.

Settlement Name: Sutton in Craven

Site Number and Address: Land south of Sutton Lane

Stage 1: Settlement Level Analysis (Sustainability Appraisal)



Result: Site does not perform to an adequate standard in the Sustainability Analysis, and the site is not deemed sustainable in order to enter the **Pool of Sites**. Proposed development here would compromise the gap between Sutton and Eastburn and would constitute large scale development beyond the settlement boundary which would be harmful to the landscape character of the area and the approach to Sutton.

Settlement Name: Sutton in Craven

Site Number and Address: West of Holme Lane and south of Holme Beck

Stage 1: Settlement Level Analysis (Sustainability Appraisal)

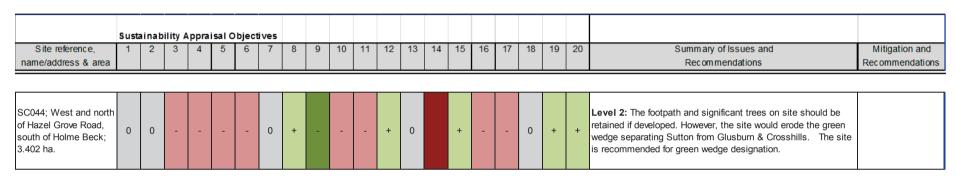


Result: Site does not perform to an adequate standard in the Sustainability Analysis, and the site is not deemed sustainable in order to enter the **Pool of Sites**. The site has numerous negatives, including flood risk and the existence of green wedge designation, which outnumber the positives for the site.

Settlement Name: Sutton in Craven

Site Number and Address: West and north of Hazel Grove Road, south of Holme Beck

Stage 1: Settlement Level Analysis (Sustainability Appraisal)

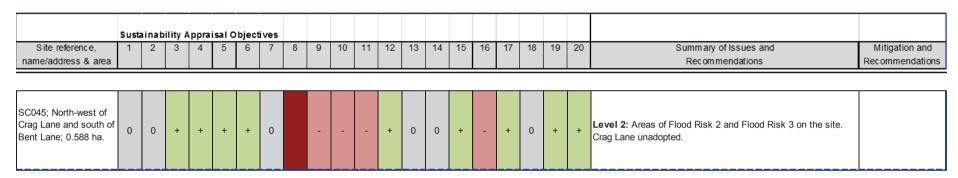


Result: Site does not perform to an adequate standard in the Sustainability Analysis, and the site is not deemed sustainable in order to enter the **Pool of Sites**. The site would erode the green wedge separating Sutton from Glusburn & Crosshills. The site is recommended for green wedge designation.

Settlement Name: Sutton in Craven

Site Number and Address: North-west of Crag Lane and south of Bent Lane

Stage 1: Settlement Level Analysis (Sustainability Appraisal)

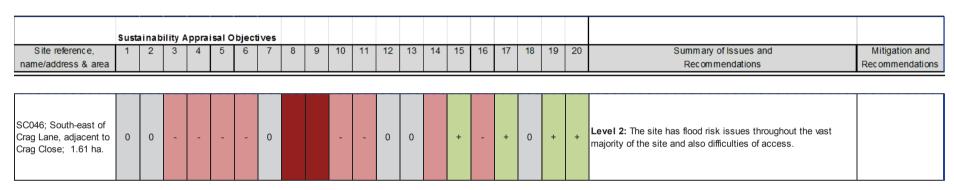


Result: Site does not perform to an adequate standard in the Sustainability Analysis, and the site is not deemed sustainable in order to enter the **Pool of Sites**. The site has the majority of its area under Flood Zone Risk 2 and 3, which is a determining impediment to selection.

Settlement Name: Sutton in Craven

Site Number and Address: South-east of Crag Lane, adjacent to Crag Close

Stage 1: Settlement Level Analysis (Sustainability Appraisal)



Result: Site does not perform to an adequate standard in the Sustainability Analysis, and the site is not deemed sustainable in order to enter the **Pool of Sites**. The site has flood risk and access issues.

Settlement Name: Sutton in Craven

Site Number and Address: Land west of Greenroyd Drive

Stage 1: Settlement Level Analysis (Sustainability Appraisal)

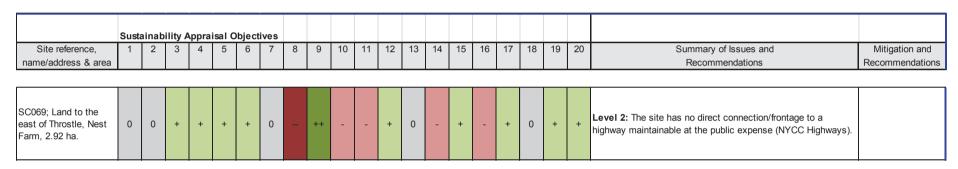
	Sust	ainab	oility /	Appra	isal C	Object	ives															
Site reference,	1	2	3	4	5	6	7	8	9	10	11	12	13	14	15	16	17	18	19	20	Summary of Issues and	Mitigation and
name/address & area																					Recommendations	Recommendations
SC066; Land west of Greenroyd Drive; 0.571 ha.	0	0	+	+	0	+	0		++	0	+	-	0	+	+	-	+	0	+		Level 2: The site has current difficulties in access. There may be acceptable access but this is subject to the garden in adjacent house number 32 requiring hard surfacing to provide replacement off park parking (Highways comments 2016).	

Result: Site does not perform to an adequate standard in the Sustainability Analysis, and the site is not deemed sustainable in order to enter the **Pool of Sites**. The site has an access constraint, which can only be overcome by providing access on land in different ownership. These issues are determining impediment to selection.

Settlement Name: Sutton in Craven

Site Number and Address: Land to the east of Throstle, Nest Farm

Stage 1: Settlement Level Analysis (Sustainability Appraisal)

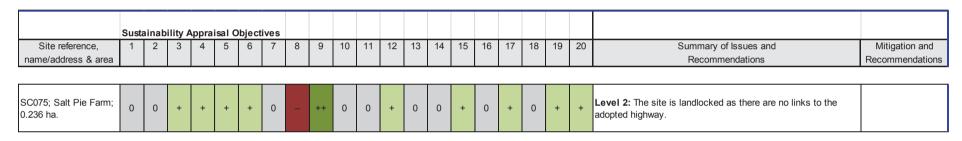


Result: Site does not perform to an adequate standard in the Sustainability Analysis, and the site is not deemed sustainable in order to enter the **Pool of Sites**. Access to the site cannot be achieved as the site has no direct connection/frontage to a highway maintainable at the public expense.

Settlement Name: Sutton in Craven

Site Number and Address: Salt Pie Farm

Stage 1: Settlement Level Analysis (Sustainability Appraisal)

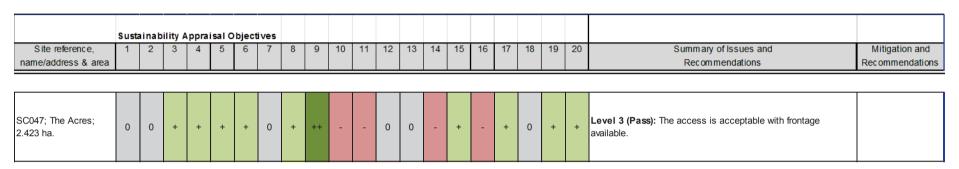


Result: Site does not perform to an adequate standard in the Sustainability Analysis, and the site is not deemed sustainable in order to enter the **Pool of Sites**. The site is landlocked as there are no links to the adopted highway.

Settlement Name: Sutton in Craven

Site Number and Address: The Acres

Stage 1: Settlement Level Analysis (Sustainability Appraisal)



Result: Site performs satisfactorily in the Sustainability Analysis. The site is deemed sustainable in order to enter the **Pool of Sites** (with mitigation measures and recommendations). The site is a candidate for the Preferred Sites list for Sutton, subject to Stage 2 analysis below, and also a possible comparison of the site's merits with other sustainable sites in Sutton if a surplus of sites exists.

Stage 2: District Level Analysis

(I) Viability of Affordable Housing Provision

Д	The site is likely to deliver 11 or more dwellings (irrespective of being in a designated rural area or not). Affordable housing on site is obtained.	Yes
В	3. The site is in a designated rural area, and is likely to deliver 6 or more dwellings. A financial contribution towards affordable housing is obtained.	
C	The site is unlikely to deliver affordable housing (either less than 11 dwellings is likely and the site is not in a designated rural area, or less than six dwellings is likely in a designated rural area).	

(II) Site Proximity to Designated Landscape Features

	Site is likely to have potential to harm the special qualities of the designated landscapes of the YDNP or the AONB, and any harm cannot be mitigated against.	No
	Calliot be initigated against.	
В.	The location of the site in the context of the settlement (i.e. north-west, central, south-east, etc.; this gives an indication of relative	South west
	proximity to YDNP or AONB, whichever is the nearest).	

(III) Site Proximity to Designated Natural Environment Features

A.	Site is likely to have potential to harm the special qualities of the designated landscapes of the SPA, SAC or Ramsar, and any harm	Potentially
	cannot be mitigated against.	given
		proximity to
		the South
		Pennines
		SPA & SAC
B.	The location of the site in the context of the settlement (i.e. north-west, central, south-east, etc.; this gives an indication of relative	South west
	proximity to a SPA, SAC or Ramsar, whichever is the nearest).	

(IV) Site Position in relation to Health & Safety Executive (HSE) Zone

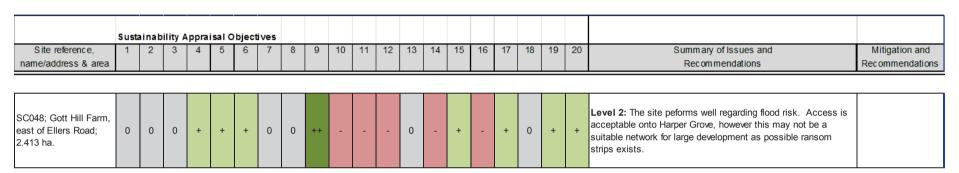
A. The site lies in the outer Health & Safety Executive zone, or not in an HSE zone.	No
B. The site lies in the Health & Safety Executive middle zone.	
C. The site lies in the Health & Safety Executive inner zone.	

Result: The site passes three of the four District Level Analyses, however there is uncertainty as to whether there would be a significant effect on the South Pennines SPA & SAC. However, due to planning permissions granted since 2012 in Sutton, there are no housing requirements in the area and therefore further assessment of the site is not required as no sites will be allocated for housing in Sutton.

Settlement Name: Sutton in Craven

Site Number and Address: Gott Hill Farm, east of Ellers Road

Stage 1: Settlement Level Analysis (Sustainability Appraisal)



Result: Site performs satisfactorily in the Sustainability Analysis. The site is deemed sustainable in order to enter the **Pool of Sites** (with mitigation measures and recommendations). The site is a candidate for the Preferred Sites list for Sutton, subject to Stage 2 analysis below, and also a possible comparison of the site's merits with other sustainable sites in Sutton if a surplus of sites exists.

Stage 2: District Level Analysis

(I) Viability of Affordable Housing Provision

A.	The site is likely to deliver 11 or more dwellings (irrespective of being in a designated rural area or not). Affordable housing on site is obtained.	Yes
В.	The site is in a designated rural area, and is likely to deliver 6 or more dwellings. A financial contribution towards affordable housing is obtained.	
C.	The site is unlikely to deliver affordable housing (either less than 11 dwellings is likely and the site is not in a designated rural area, or less than six dwellings is likely in a designated rural area).	

(II) Site Proximity to Designated Landscape Features

	ely to have potential to harm the special qualities of the designated landscapes of the YDNP or the AONB, and any harm e mitigated against.	No
carriot be	e initigateu against.	
B. The locat	ion of the site in the context of the settlement (i.e. north-west, central, south-east, etc.; this gives an indication of relative	South east
proximity	to YDNP or AONB, whichever is the nearest).	

(III) Site Proximity to Designated Natural Environment Features

А	. Site is likely to have potential to harm the special qualities of the designated landscapes of the SPA, SAC or Ramsar, and any harm	Potentially
	cannot be mitigated against.	given
		proximity to
		the South
		Pennines
		SPA & SAC
В	. The location of the site in the context of the settlement (i.e. north-west, central, south-east, etc.; this gives an indication of relative	South east
	proximity to a SPA, SAC or Ramsar, whichever is the nearest).	

(IV) Site Position in relation to Health & Safety Executive (HSE) Zone

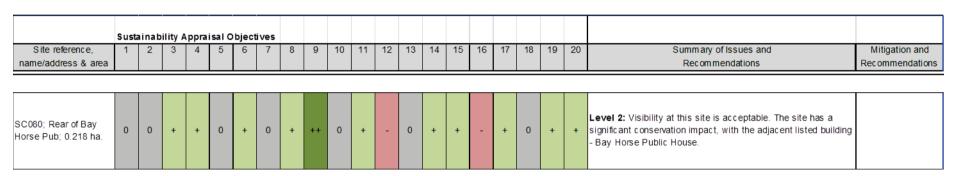
A. The site lies in the outer Health & Safety Executive zone, or not in an HSE zone.	No
B. The site lies in the Health & Safety Executive middle zone.	
C. The site lies in the Health & Safety Executive inner zone.	

Result: The site passes three of the four District Level Analyses, however there is uncertainty as to whether there would be a significant effect on the South Pennines SPA & SAC. However, due to planning permissions granted since 2012 in Sutton, there are no housing requirements in the area and therefore further assessment of the site is not required as no sites will be allocated for housing in Sutton.

Settlement Name: Sutton in Craven

Site Number and Address: Rear of Bay Horse Pub

Stage 1: Settlement Level Analysis (Sustainability Appraisal)



Result: Site performs satisfactorily in the Sustainability Analysis. The site is deemed sustainable in order to enter the **Pool of Sites** (with mitigation measures and recommendations). The site is a candidate for the Preferred Sites list for Sutton, subject to Stage 2 analysis below, and also a possible comparison of the site's merits with other sustainable sites in Sutton if a surplus of sites exists.

Stage 2: District Level Analysis

(I) Viability of Affordable Housing Provision

- A. The site is likely to deliver 11 or more dwellings (irrespective of being in a designated rural area or not). Affordable housing on site is obtained.
- B. The site is in a designated rural area, and is likely to deliver 6 or more dwellings. A financial contribution towards affordable housing is

	obtained.	
ſ	C. The site is unlikely to deliver affordable housing (either less than 11 dwellings is likely and the site is not in a designated rural area, or	Yes
	less than six dwellings is likely in a designated rural area).	

(II) Site Proximity to Designated Landscape Features

Site is likely to have potential to harm the special qualities of the designated landscapes of the YDNP or the AONB, and any harm cannot be mitigated against.	No
The location of the site in the context of the settlement (i.e. north-west, central, south-east, etc.; this gives an indication of relative proximity to YDNP or AONB, whichever is the nearest).	South

(III) Site Proximity to Designated Natural Environment Features

		Site is likely to have potential to harm the special qualities of the designated landscapes of the SPA, SAC or Ramsar, and any harm cannot be mitigated against.	No	
-	В.	The location of the site in the context of the settlement (i.e. north-west, central, south-east, etc.; this gives an indication of relative proximity to a SPA, SAC or Ramsar, whichever is the nearest).	South	

(IV) Site Position in relation to Health & Safety Executive (HSE) Zone

A.	The site lies in the outer Health & Safety Executive zone, or not in an HSE zone.	Yes
B.	The site lies in the Health & Safety Executive middle zone.	
C.	The site lies in the Health & Safety Executive inner zone.	

Settlement Name: Thornton

Site Number and Address: TC001; Land to the west of Cam Lane.

Stage 1: Settlement Level Analysis (Sustainability Appraisal)

	Sust	ainab	ility A	Appra	isal C	bject	ives															
Site reference,	1	2	3	4	5	6	7	8	9	10	11	12	13	14	15	16	17	18	19	20	Summary of Issues and	Mitigation and
name/address & area																					Recommendations	Recommendations
Thornton in																						
Craven																						
TC001; Land to the west of Cam Lane; 0.038 ha.																					Stage 1: Site is not located in a settlement within the designated Spatial Strategy hierarchy of Craven.	N/A

Settlement Name: Thornton

Site Number and Address: TC003; Land to the east of Cam Lane.

Stage 1: Settlement Level Analysis (Sustainability Appraisal)

	Sust	Sustainability Appraisal Objectives																				
Site reference,	1	2	3	4	5	6	7	8	9	10	11	12	13	14	15	16	17	18	19	20	Summary of Issues and	Mitigation and
name/address & area																					Recommendations	Recommendation
Thornton in																						
Craven																						
TC003; Land to the east of Cam Lane; 3.295 ha.																					Stage 1: Site is not located in a settlement within the designated Spatial Strategy hierarchy of Craven.	N/A

Settlement Name: Thornton

Site Number and Address: TC004; Land off Church Road.

Stage 1: Settlement Level Analysis (Sustainability Appraisal)

	Sust	ainab	oility /	Appra	isal C	bject	tives															
Site reference,	1	2	3	4	5	6	7	8	9	10	11	12	13	14	15	16	17	18	19	20	Summary of Issues and	Mitigation and
name/address & area																					Recommendations	Recommendations
Thornton in																						
Craven																						
TC004; Land off Church Road; 2.211 ha.																					Stage 1: Site is not located in a settlement within the designated Spatial Strategy hierarchy of Craven.	N/A

Settlement Name: Wigglesworth

Site Number and Address: WG001; Land east of Jack Lane.

Stage 1: Settlement Level Analysis (Sustainability Appraisal)

	Sust	ainab	ility A	Appra	isal C	bject	tives															
Site reference,	1	2	3	4	5	6	7	8	9	10	11	12	13	14	15	16	17	18	19	20	Summary of Issues and	Mitigation and
name/address & area																					Recommendations	Recommendations
Wigglesworth																						
WG001; Land east of Jack Lane; 0.964 ha.																					Stage 1: Site is not located in a settlement within the designated Spatial Strategy hierarchy of Craven.	N/A

Settlement Name: Wigglesworth

Site Number and Address: WG002; The Old Vicarage, Tosside.

Stage 1: Settlement Level Analysis (Sustainability Appraisal)

	Sust	ainab	ility /	Appra	isal C	Object	tives															
Site reference,	1	2	3	4	5	6	7	8	9	10	11	12	13	14	15	16	17	18	19	20	Summary of Issues and	Mitigation and
name/address & area																					Recommendations	Recommendations
Wigglesworth																						
WG002; The Old Vicarage, Tosside; 0.619 ha.																					Stage 1: Site is not located in a settlement within the designated Spatial Strategy hierarchy of Craven.	N/A

Craven District Council



1 Belle Vue Square | Skipton | BD23 1FJ | www.cravendc.gov.uk

Planning Policy Team | 01756 706472 | localplan@cravendc.gov.uk



If you would like to have this information in a way that's better for you, please telephone **01756 700600**.

