
From:	
То:	Local Dev. Framework
Subject:	Local Plan - Thornton in Craven
Date:	08 February 2018 15:31:35
Attachments:	pub-reps-formCompleted.docx

Please find attached my comments of the Local Plan that covers Thornton in Craven



Craven Local Plan 2012-2032 (outside the Yorkshire Dales National Park)

Publication Stage Representation Form

Publication draft Craven Local Plan public representations period runs from Tuesday 2nd January 2018 – Tuesday 13th February 2018.

Regulation19-Townand Country Planning (Local Planning) (England) Regulations 2012

Representations must be received no later than 5pm on Tuesday 13th February 2018

Please return completed forms to:

Planning Policy, Craven District Council, 1 Belle Vue Mills, Broughton Road, Skipton, North Yorkshire, BD23 1FJ

Or by email to: localplan@cravendc.gov.uk

For further information please contact the Council's Planning Policy Team via email at the address set out above or telephone 01756 706472

This form has 2 parts: Part A for personal details and Part B for your representation(s). Please fill in a separate form for each representation you wish to make.

Please note each representation must be signed and dated

Section 1: Personal Details

Title :	
First Name:	
Last Name:	
Job Title (where relevant):	
Organisation (where relevant):	
Address 1:	
Address 2:	
Address 3:	

Address 4:	
Postcode:	
Telephone:	
Email:	

Section 2: Agent Details

Please supply the name, address, telephone number and e-mail of any planning agent you have working on your behalf.

Agent name:	
Address:	
Telephone number:	
Email:	

Part B

Please fill in a separate form for each representation

The Local Plan will be examined by an independent inspector whose role is to assess whether the plan has been prepared in accordance with the legal and procedural requirements, and whether it is sound.

Section 3

Name or Organisation:	
To which part of the Local Plan of	loes this representation relate?
Section and Paragraph	
Policy	INF3
Policies Map	Inset map18 Thornton in Craven

Section 4: Legal Compliance & Duty to Cooperate

Do you consider the Local Plan is: (tick as appropriate)		
	Yes	No
1. Legally Compliant		
2. Sound		no
3. In Compliance with the Duty to Cooperate		

Please refer to the Council's representation guidance notes

at http://www.cravendc.gov.uk/newlocalplan

Section 5: Details of Representation

Please give details of why you consider the Local Plan is not legally compliant or is unsound or fails to comply with the Duty to Cooperate. Please be as precise as possible.

If you wish to support the legal compliance or soundness of the Local Plan or its compliance with the Duty to Cooperate, please also use this box to set out your comments.

The front garden has been included in Inset map18 for

INF3 refers to the provision, protection and improvement of parks, sports field and recreational grounds with public access.

In the case of my frontage this is clearly not the case as its private lawn/garden with no public access and could not be used for sports/recreational activities. I feel that its been included by mistake and should be removed from the inset map

(Continue on a separate sheet if necessary. Please remember to include on any separate sheets the name/organisation and details of which section, paragraph, policy or element of the policies map your representation relate

Section 6: Proposed Modifications to the local plan Please set out what modification(s) you consider necessary to make the Local Plan legally compliant or sound, having regard to the test you have identified above where this relates to soundness. (NB Please note that any non-compliance with the Duty to Cooperate is incapable of modification at examination) You will need to say why this modification will make the Local Plan legally compliant or sound. It will be helpful if you are able to put forward your suggested revised wording of any policy or text. Please be as precise as possible.

Remove my private land shown on the attached plans from inset map designation

(Continue on a separate sheet if necessary. Please remember to include on any separate sheets the name/organisation and details of which section, paragraph, policy or element of the policies map your representation relates)

Please note your representation should cover succinctly all the information, evidence and supporting information necessary to support/justify the representation and the suggested modification, as there will not be a subsequent opportunity to make further representations based on the original representation at publication stage.

After the representations period of the Publication Craven Local Plan has closed, further submissions will only be at the request of the Inspector, based on the matters and issues debated at the examination.

Section 7: Participation at the Examination

Yes, I wish to participate at the oral examination	
No, I do not wish to participate at the oral examination	No
If you wish to participate at the oral part of the examination, pleat to be necessary:	ase outline why you consider this

who have indicated that they wish to participate at the oral part of the examination.

Section 8: Being Kept Informed

Would you like to be kept informed of the progress of the Craven Local Plan through to adoption? (please select one answer with a tick)

Yes, I want to be informed	Yes
No, I don't want to be informed	

Please note that if you do not wish to be kept informed of the progress of the Craven Local Plan through to adoption, you will not receive any subsequent updates relating to the Local Plan examination etc.

Section 9: Signature & Date of Representation

Please sign and date belo	N:
Signature	
ů –	
Date	
	5/2/18

After the end of the representation period the Council will submit all individual representations received to the Secretary of State, together with a summary of the main issues raised during the representations period.

Information that you provide in your representation, including personal information, may be published or disclosed in accordance with the Environmental Information Regulations 2004 (EIR), or the Freedom of Information Act (FoIA). If you want the information that you provide to be treated as

confidential, please tell us, but be aware that under the EIR and FoIA, we cannot guarantee confidentiality.

However, if you are submitting representations as an individual, the Council will process your personal data in accordance with the Data Protection Act 1998, and this means that if you request confidentiality, your personal information will not be disclosed to third parties.

 If you wish your personal details to be treated in confidence and not published please tick the box below:

 I wish to request that the personal details submitted with this representation are treated in confidence and not published.

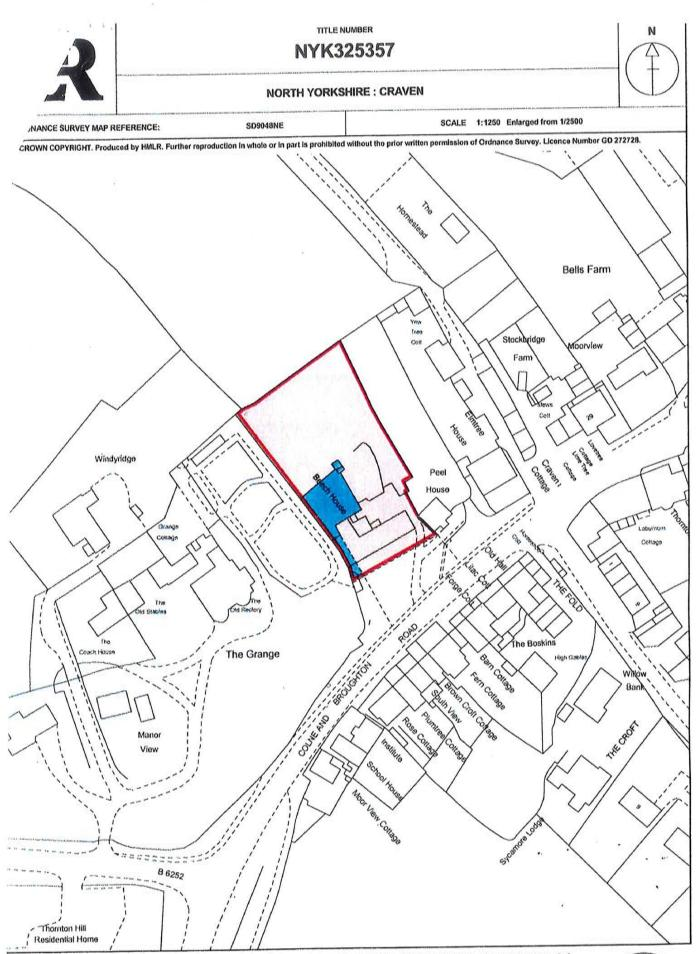
 Please explain below, why you have made this request:

Craven District Council | 1 Belle Vue Square | Skipton | BD23 1FJ www.cravendc.gov.uk

Planning Policy Team | 01756 706472 | localplan@cravendc.gov.uk



If you would like to have this information in a way that's better for you, please telephone 01756 700600.

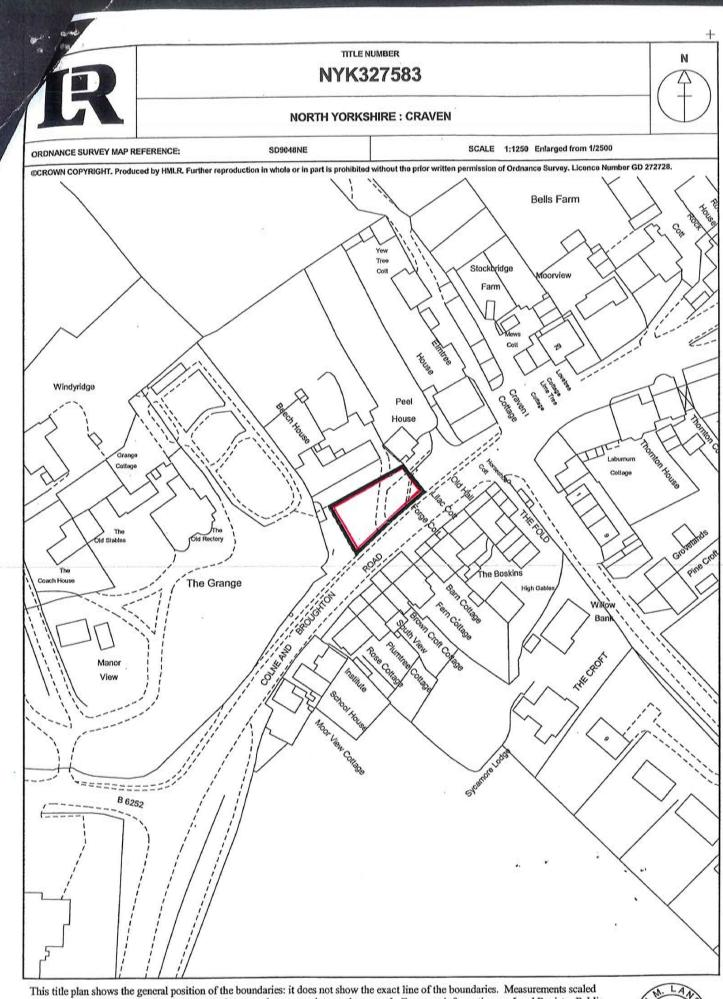


This title plan shows the general position of the boundaries: it does not show the exact line of the boundaries. Measurements scaled from this plan may not match measurements between the same points on the ground. For more information see Land Registry Public Guide 7 - *Title Plans*.

This official copy shows the state of the title plan on 24 October 2006 at 10:35:21. It may be subject to distortions in scale. Under s.67 of the Land Registration Act 2002, this copy is admissible in evidence to the same extent as the original. Issued on 25 October 2006.

This title is dealt with by the York District Land Registry.





This title plan shows the general position of the boundaries: it does not show the exact line of the boundaries. Measurements scaled from this plan may not match measurements between the same points on the ground. For more information see Land Registry Public Guide 7 - *Title Plans*.

JS

10/2006

GIS

This official copy shows the state of the title plan on 24 October 2006 at 11:26:56. It may be subject to distortions in scale. Under s.67 of the Land Registration Act 2002, this copy is admissible in evidence to the same extent as the original. Issued on 25 October 2006.

This title is dealt with by the York District Land Registry.